#### **SEA ENVIRONMENTAL REPORT**

#### **FOR THE**

## DINGLE PENINSULA VISITOR EXPERIENCE DEVELOPMENT PLAN

for: Fáilte Ireland

88-95 Amiens Street Dublin 1



by: CAAS Ltd.

1<sup>st</sup> Floor 24-26 Ormond Quay Upper Dublin 7



**MAY 2020** 

#### **Table of Contents**

List of Abbreviationsv			
Glossary	y	vii	
Section	1 SEA Introduction and Background	1	
1.1	Introduction and Terms of Reference		
1.2	SEA Definition		
1.3	SEA Directive and its transposition into Irish Law		
1.4	Implications for the Plan	1	
Section	2 The Plan	3	
2.1	Overview		
2.2	Relationship with other relevant Plans and Programmes	4	
Section	3 SEA Methodology	6	
3.1	Introduction to the Iterative Approach	6	
3.2	Appropriate Assessment and Integrated Biodiversity Impact Assessment		
3.3	Scoping		
3.4	Alternatives	8	
3.5	Environmental Report	8	
3.6	The SEA Statement		
3.7	Difficulties Encountered	8	
Section	4 Environmental Baseline	10	
4.1	Introduction		
4.2	Geographical Scope of the Assessment		
4.3	National Reporting on the Environment		
4.4	Sustainable Development Goals		
4.5	Likely Evolution of the Environment in the Absence of the Plan	11	
4.6	Biodiversity and Flora and Fauna		
4.7	Population and Human Health		
4.8	Soil		
4.9	Water		
4.10	Air and Climatic Factors		
4.11 4.12			
4.12 4.13	Cultural Heritage		
	Landscape		
Section	5 Strategic Environmental Objectives	40	
Section	6 Description of Alternatives	43	
6.1	Introduction		
6.2	Current Situation (Alternative 1: Business as Usual)	43	
6.3	Prepare a Plan (Alternatives 2A and 2B: Prepare a Plan)	43	
Section	7 Evaluation of Alternatives	45	
7.1	Introduction	45	
7.2	Methodology		
7.3	Cumulative Effects		

	7.4	Detailed Consideration of Alternatives	49
	7.5	Selected Alternative for the Plan	
S	ection	8 Evaluation of Plan Provisions	. 54
	8.1	Introduction	54
	8.2	Overall Findings	
	8.3	Appropriate Assessment	
	8.4	Interrelationship between Environmental Components	
	8.5	More Detailed Assessment of Plan Provisions	64
S	ection	9 Mitigation Measures	. 75
	9.1	Introduction	
	9.2	Establishing the status of the Plan and its interrelationship with the Statutory Deci	
	Making 9.3	and Consent-Granting FrameworkIntegrating Requirements for Environmental Protection and Management into the Plan	
S	ection	10 Monitoring Measures	. 80
	10.1	Introduction	80
	10.2	Indicators and Targets	
	10.3	Sources	
	10.4	Reporting and Responsibility	
A	ppendi	ix I SEA Determination	. 84
A	ppendi	ix II Relationship with Legislation and Other Plans and Programmes	. 85
A	ppendi	ix III Non-Technical SummarySeparately bou	nd

### **List of Figures**

Figure 3.1 Overview of the SEA/AA/Plan-preparation Processes	6
Figure 4.1 Area to which the Plan relates	12
Figure 4.2 European Sites within and adjacent to the area to which the Plan relates	
Figure 4.3 Other Ecological Designations within and adjacent to the area to which the Plan relate	
Figure 4.4 CORINE Land Cover Mapping 2018	20
Figure 4.5 WFD Register of Protected Areas	21
Figure 4.6 Soils	
Figure 4.7 Surface Water Status (2010-2015)	
Figure 4.8 Groundwater Vulnerability	
Figure 4.9 Archaeological and Architectural Heritage	
Figure 4.10 Landscape Designations	
Figure 9.1 Statutory Decision-Making and Consent-Granting Framework, VEDPs and Environr	
Assessment Requirements	77

#### **List of Tables**

Table 3.1 Checklist of Information included in this Environmental Report	
Table 4.1 European Sites within and adjacent to the area to which the Plan relates	15
Table 4.2 pNHAs within and adjacent to the area to which the Plan relates	
Table 5.1 Strategic Environmental Objectives, Indicators and Targets	
Table 7.1 Strategic Environmental Objectives	
Table 7.2 Criteria for appraising the effect of Alternatives on SEOs	
Table 7.3 Effects Common to All Alternatives	
Table 7.4 Comparative Evaluation of Alternatives against SEOs	
Table 8.1 Strategic Environmental Objectives	
Table 8.2 Criteria for appraising the effect of Plan provisions on SEOs	
Table 8.3 Overall Findings – Environmental Effects arising from Plan Provisions	
Table 8.4 Potential for Interrelationships between Environmental Components	
Table 10.1 Selected Indicators, Targets and Monitoring Sources	

#### **List of Abbreviations**

**AA** Appropriate Assessment

AT An Teagasc

**ACA** Architectural Conservation Area

**BIM** Bord Iascaigh Mhara

**CC** Comhaltas Ceoltóirí Éireann

**CFCD** Comharchumann Forbartha Corca Dhuibhne

**CFLT** Comharchumann Forbartha an Leith Triúigh Teoranta **CFRAM** Catchment Flood Risk Assessment and Management

CI Colaiste Ide

**CIK** Creative Ireland Kerry

**DCHG** Department of Culture, Heritage, and Gaeltacht

**DEHLG** Department of the Environment, Heritage and Local Government

**DFF** Dingle Film Festival

**DHP** Dingle Hospital Project

**DK** Destination Kerry

**DPTA** Dingle Peninsula Tourism Alliance

**DWC** Dingle Way Committee

EPA Environmental Impact Assessment
EPA Environmental Protection Agency

**ENG** Ealaín na Gaeltachta

**EU** European Union **FI** Fáilte Ireland

**FLAG** Fisheries Local Action Groups **GAA** Gaelic Athletic Association

GDC Gaeltacht Local Development Groups

GSI Geological Survey of Ireland
HSE Health Service Executive

IFA Irish Farmer's Association

IFI Inland Fisheries Ireland

IHF Irish Hotels Federation

**ITT** Institute of Technology Tralee

**KCC** Kerry County Council

**KCT** Kerry Craft Trail

**KETB** Kerry Education Training Board

LEO Local Communities

Local Enterprise Office

**LL** Local Link Kerry

**pNHA** Proposed Natural Heritage Area

**NEWKD** North, East & West Kerry Development

NHA Natural Heritage Area

**NPWS** National Parks and Wildlife Service

NMS National Monuments Service NPWS – National Parks & Wildlife Service

NTO National Trails Office

**OCD** Oidhreacht Corca Dhuibhne

**OK** Original Kerry

**OPW** Office of Public Works

RAI Restaurant Association of Ireland
RMP Record of Monuments and Places

**RPA** Register of Protected Areas

RPS Record of Protected Structures
RBMP River Basin Management Plan
SAC Special Area of Conservation

SEA Strategic Environmental Assessment
SEO Strategic Environmental Objective

**SHU** Sacred Heart University

**SI No.** Statutory Instrument Number

**SKDP** South Kerry Development Partnership

SPA Special Protection Area
TIL Tourism Ireland Limited

**TK** Taste Kerry

**UnG** Údarás na Gaeltachta

**WFD** Water Framework Directive

#### **Glossary**

#### **Appropriate Assessment**

The obligation to undertake Appropriate Assessment derives from Article 6(3) and 6(4) of the Habitats Directive 92/43/EEC. AA is a focused and detailed impact assessment of the implications of a strategic action (such as a plan or programme) or project, alone and in combination with other strategic actions and projects, on the integrity of a European Site in view of its conservation objectives.

#### **Biodiversity and Flora and Fauna**

Biodiversity is the variability among living organisms from all sources including inter alia, terrestrial, marine and other aquatic ecosystems and the ecological complexes of which they are a part; this includes diversity within species, between species and of ecosystems' (United Nations Convention on Biological Diversity 1992).

Flora is all of the plants found in a given area.

Fauna is all of the animals found in a given area.

#### **Environmental Problems**

Annex I of Directive 2001/42/EC of the European Parliament and of the Council of Ministers, of 27<sup>th</sup> June 2001, on the assessment of the effects of certain Plans and programmes on the environment (the Strategic Environmental Assessment Directive) requires that information is provided on 'any existing environmental problems which are relevant to the plan or programme', thus, helping to ensure that the proposed strategic action does not make existing environmental problems worse.

Environmental problems arise where there is a conflict between current environmental conditions and ideal targets. If environmental problems are identified at the outset they can help focus attention on important issues and geographical areas where environmental effects of the plan or programme may be likely.

#### **Environmental Vectors**

Environmental vectors are environmental components, such as air, water or soil, through which contaminants or pollutants, which have the potential to cause harm, can be transported so that they come into contact with human beings.

#### **Mitigate**

To make or become less severe or harsh.

#### **Mitigation Measures**

Mitigation measures are measures envisaged to prevent, reduce and, as fully as possible, offset any significant adverse impacts on the environment of implementing a human action, be it a plan, programme or project. Mitigation involves ameliorating significant negative effects. Where there are significant negative effects, consideration should be given in the first instance to preventing such effects or, where this is not possible, to lessening or offsetting those effects. Mitigation measures can be roughly divided into those that: avoid effects; reduce the magnitude or extent, probability and/or severity of effects; repair effects after they have occurred; and compensate for effects, balancing out negative impacts with other positive ones.

#### **Protected Structure**

Protected Structure is the term used in the Planning and Development Act and Regulations (as amended) to define a structure included by a planning authority in its Record of Protected Structures. Such a structure shall not be altered or demolished in whole or part without obtaining planning permission or confirmation from the planning authority that the part of the structure to be altered is not protected.

#### **Recorded Monument**

A monument included in the list and marked on the map that comprises the Record of Monuments and Places that is set out county by county under Section 12 of the National Monuments (Amendment) Act, 1994 by the Archaeological Survey of Ireland. The definition includes Zones of Archaeological Potential in towns and all other monuments of archaeological interest that have so far been identified. Any works at or in relation to a recorded monument requires two months' notice to the former Department of the Environment, Heritage and Local Government (now Department of Culture, Heritage and the Gaeltacht) under Section 12 of the National Monuments (Amendment) Act, 1994.

#### **Scoping**

Scoping is the process of determining what issues are to be addressed, and setting out a methodology in which to address them in a structured manner appropriate to the plan or programme. Scoping is carried out in consultation with appropriate environmental authorities.

#### **Strategic Actions**

Strategic actions include *Policies/Strategies,* which may be considered as inspiration and guidance for action and which set the framework for Plans and programmes; *Plans,* sets of coordinated and timed objectives for the implementation of the policy; and *Programmes,* sets of projects in a particular area.

#### Strategic Environmental Assessment (SEA)

Strategic Environmental Assessment (SEA) is the formal, systematic evaluation of the likely significant environmental effects of implementing a plan or programme before a decision is made to adopt it.

#### Strategic Environmental Objective (SEO)

Strategic Environmental Objectives (SEOs) are methodological measures developed from policies which generally govern environmental protection objectives established at international, Community or Member State level and are used as standards against which the provisions of the Plan and the alternatives can be evaluated in order to help identify which provisions would be likely to result in significant environmental effects and where such effects would be likely to occur, if - in the case of adverse effects - unmitigated.

#### Section 1 SEA Introduction and Background

## 1.1 Introduction and Terms of Reference

This is the Strategic Environmental Assessment (SEA) Environmental Report for the Dingle Peninsula Visitor Experience Development Plan (hereafter referred to as 'the Plan'). It has been undertaken by CAAS Ltd. on behalf of Fáilte Ireland.

#### 1.2 SEA Definition

Environmental assessment is a procedure that ensures that the environmental implications of decisions are taken into account before such decisions are made. Environmental Impact Assessment, or EIA, is generally used for describing the process of environmental assessment for individual projects, while Strategic Environmental Assessment or SEA is the term that has been given to the environmental assessment of plans and programmes, which help determine the nature and location of individual projects taking place. SEA is a systematic process of predicting and evaluating the likely significant environmental effects of implementing a proposed plan or programme, in order to ensure that these effects are adequately addressed at the earliest appropriate stages of decision-making in tandem with economic, social and other considerations.

# 1.3 SEA Directive and its transposition into Irish Law

Directive 2001/42/EC of the European Parliament and of the Council of Ministers, of 27<sup>th</sup> June 2001, on the Assessment of the Effects of Certain Plans and Programmes on the Environment, referred to hereafter as the SEA Directive, introduced the requirement that SEA

be carried out on plans and programmes which are prepared for a number of sectors, including tourism.

The SEA Directive was transposed into Irish Law through the European Communities (Environmental Assessment of Certain Plans and Programmes) Regulations 2004 (Statutory Instrument Number (SI No. 435 of 2004) and the Planning and Development (Strategic Environmental Assessment) Regulations 2004 (SI No. 436 of 2004). Both sets of Regulations became operational on 21st July 2004. The Regulations have been amended by the Communities European (Environmental Assessment of Certain Plans and Programmes) (Amendment) Regulations 2011 (SI No. 200 of 2011) and the Planning and Development (Strategic Environmental Assessment) (Amendment) Regulations 2011 (SI No. 201 of 2011).

## 1.4 Implications for the Plan

Article 3 para. 2 of the SEA Directive, introduced the requirement that SEA be carried out on plans and programmes, or modifications to these:

- a) which are prepared for agriculture, forestry, fisheries, energy, industry, transport, waste management, water management, telecommunications, tourism, town and country planning or land use and which set the framework for future development consent of projects listed in Annexes I and II to the EIA Directive<sup>1</sup>, or
- b) which, in view of the likely effect on sites, have been determined to require an assessment pursuant to Article 6 or 7 of the Habitats Directive<sup>2</sup> i.e. the Directive requires that SEA is undertaken where Stage 2 Appropriate Assessment (AA)<sup>3</sup> is being undertaken on plans, programmes etc.

<sup>&</sup>lt;sup>1</sup> Directive 2011/92/EU of the European Parliament and of the Council of 13 December 2011, on the assessment of the effects of certain public and private projects on the environment (codification)

<sup>&</sup>lt;sup>2</sup> Council Directive 92/43/EEC on the Conservation of natural habitats and of wild fauna and flora

<sup>&</sup>lt;sup>3</sup> AA is provided for by the Habitats Directive and is a focused and detailed impact assessment of the implications of a strategic action or project, alone and in combination

The tourism sector Plan does not contribute towards the framework for future development consent of projects listed in Annexes I and II to the EIA Directive and does not contain provisions or define rules that must be complied with when administrative consent of other projects is being granted.

The Plan does, however, fall under the definition of a "plan" contained within the Birds and Natural Habitats Regulations 2011 (as amended) and therefore must be screened for the need to undertake AA. The Screening for AA has found that the Plan has the potential, if unmitigated, to affect the ecological integrity of European Sites and that measures to ensure that potential effects are avoided are required. Taking into account the requirements of the Habitats Directive and recent case law European Court of Justice (including, Judgement C323-17), Stage 2 AA was therefore carried out for the Plan. As Stage 2 AA was undertaken on the Plan, SEA was also undertaken - see requirement at b) above. An SEA Determination is provided at Appendix I.

This SEA Environmental Report provides the findings of the SEA and should be read in conjunction with the Plan. An earlier version of this report was placed on public display and has been altered in order to take account of non-material changes that were made to the original Draft Plan on foot of submissions following public display. Fáilte Ireland has taken into account the findings of this report and other related SEA output during their consideration of the Plan and before it is finalised. On finalisation of the Plan, an SEA Statement is prepared that summarises, inter alia, how environmental considerations have been integrated into the Plan.

#### Section 2 The Plan

#### 2.1 Overview

The **focus** of the Dingle Peninsula Visitor Experience Development Plan (VEDP) is to motivate international tourists to visit and stay in the local communities across the peninsula, increase the economic dividend generated by international visitors to the area while extending the season. The challenge for all destinations is to deliver enough memorable moments that will inspire visitors to share their experience and also encourage them to return. The plan is designed to stimulate increased dispersion of visitors across Dingle Peninsula throughout the year. The enhancement of existing experiences and the development of new visitor experiences, based on the recommended development themes, designed to address the issues of seasonality, regionality while realising increased socioeconomic benefits.

The objectives of the Plan include:

- Deliver a Visitor Experience Development Plan (VEDP) as a five year destination development plan for the Dingle Peninsula.
- Ensure the local experiences are brought to life through the development of the optimal mix of hero and ancillary products that motivate, attract and retain visitors into an area.
- Develop a sustainable basis for destination development for the Dingle Peninsula centred on creating strong signature, supporting and ancillary experiences delivered through saleable experiences that excite consumers and buyers alike. In doing so, the Dingle Peninsula VEDP will seek to promote, sustain and enhance the natural and cultural heritage of the Plan area.
- Create the conditions to encourage international visitors to immerse themselves actively in the locale; interact with people; engage the senses by getting active in nature; attend festivals; learn the history and stories of the places; and enjoying the food and entertainment on offer. The focus is to deliver memorable moments that inspire tourists to not only share

- their experience with others but also encourage them to return.
- Motivate tourists to visit and stay in the local communities across the Dingle Peninsula through increased dispersion of visitors across all the communities of the Dingle Peninsula throughout the year.

Implementing the Plan will involve Fáilte Ireland helping to facilitate, promote, support and coordinate stakeholders (including local authorities, other government agencies, tourism operators, communities and visitors) in their activities in a way that is consistent with existing and emerging plans that have been subject to environmental assessment. The Plan does not provide consent, establish a framework for granting consent or contribute towards a framework for granting consent.

Fáilte Ireland provides funding for sustainable tourism projects that emerge as part of specific, competitive, themed and time-bound grant schemes or as part of wider strategic partnerships. These include projects relating to land use, infrastructural development and land use activities and attractions. Reference made to such projects included in the Plan does not guarantee funding. While funding is provided to certain projects, Fáilte Ireland is not the developer.

In order to achieve funding (including promotion) for land use or infrastructural development or land use activities from Fáilte Ireland, Fáilte Ireland's stakeholders shall be required to demonstrate compliance<sup>4</sup> with measures relating to sustainable development, environmental protection and environmental management contained within the following Fáilte Ireland published documents:

- Wild Atlantic Way Operational Programme Appendix 5 "Site Maintenance Guidelines" and other relevant measures from the Fáilte Ireland visitor and habitat management guidelines series (and any subsequent replacements); and
- Wild Atlantic Way Operational Programme Appendix 6 "Environmental Management for Local Authorities and Others" (and any subsequent replacements).

CAAS for Fáilte Ireland 3

<sup>&</sup>lt;sup>4</sup> Demonstration of compliance may be supported by monitoring undertaken by the beneficiary.

The Dingle Peninsula is under the **Wild Atlantic Way key proposition**, which is to "Experience one of the wildest, most enhancing and culturally rich coastal touring routes in the world. Wherever you travel along the Wild Atlantic Way you'll find magic, adventure, history and beauty in abundance".

The VEDP identifies **two overarching themes** for the Wild Atlantic Way key proposition ("Inspired Culture" and "Timeless Wellbeing") under both of which four **Destination Experience Themes** are identified, with which visitors can connect with that showcase the key proposition, and associated **Hero Products** through which the Destination Themes can be accessed. **Supporting Experiences** (what each business does to bring the signature experience to life) and **Ancillary Experiences** (how the wider tourism offering supports the regional themes) are also identified.

**Destination Experience Themes** and associated **Hero Products** under the **overarching theme** of "Inspired Culture" are as follows:

#### Theme: The Gaeltacht Life

- Blasket Islands
- Blasket Island Visitor centre
- Irish Language Schools and vibrant Irish language in the community
- An Tinteán Ceoil
- Oidhreacht Corca Dhuibhne

#### Theme: Learning on the Edge

- Dingle Cookery School
- Louis Mulcahy Pottery Workshops
- Watersports on the North Shore
- Irish language learning at Oidhreacht Corca
   Dhuibhne

#### Theme: Myths to Local Legends

- Mount Brandon
- Conor Pass
- Annascaul Lake
- Gallarus Oratory

#### **Theme: Centuries of Creative Spirit**

- Louis Mulcahy Pottery
- Blasket Islands and Blasket Island Centre
- Brian De Staic, Jeweller

**Destination Experience Themes** and associated **Hero Products** under the **overarching theme** of "Timeless Wellbeing" are as follows:

#### Theme: Seasons of Vitality

- Dingle Way
- Slea Head Drive
- Conor Pass
- Dingle Sea Safari
- Dingle Peninsula Blueways
- Dingle Marina

#### Theme: Wellbeing of Adventure

- Dingle Way
- Climb Mount Brandon
- Surf the Wild Atlantic Way at Inch Beach
- Watersports in Castlegregory and North Shore
- Scuba Diving in the Maharees
- SUP Tours Dingle

#### **Theme: A Social Energy**

- Irish Cultural Sessions in traditional pubs around Dingle Peninsula
- An Tinteán Ceoil, Cloghane

#### **Theme: Peninsula of Contrasts**

- The Dingle Way
- Blasket Islands
- Slea Head Drive
- Mount Brandon
- Sea Safari & Harbour Cruises
- Conor Pass
- Eco Marine Tours

Central to the VEDP is the **Implementation Plan** that outlines the projects identified to deliver the Dingle Peninsula VEDP over the next five years. The work streams are categorised under four sections (A. Catalyst Projects, B. Experience Development Projects based on VEDP Themes, C. Destination Enabling Projects and D. Local Industry Focused projects) to provide a basis for all stakeholders to engage with the VEDP.

The **Implementation** Plan identifies the project lead organisations and partners as well as associated timeframes for delivery.

Various **Catalyst Projects** are designed to create long-term destination impacts creating sustainable conditions for experience development while building on the inherent strengths of the destination. The catalyst projects are included based on their strategic capacity to create a globally leading visitor proposition, facilitate tourism dispersion across the Dingle Peninsula and sustain the rich cultural heritage of the area.

# 2.2 Relationship with other relevant Plans and Programmes

The Plan sits within a hierarchy of statutory documents setting out public policy for, among other things, land use development, tourism, infrastructure, sustainable development, environmental protection and environmental management. These documents include plans

and programmes such as those detailed in Appendix  $II^5$ (see also, Section "Environmental Baseline", Section 5 "Strategic Environmental Objectives", Section ""Description of Alternatives and Section 9 "Mitigation Measures"). These documents have been subject to their own environmental assessment processes, as relevant, and form the decision-making and consent-granting framework.

The National Planning Framework (NPF) sets out Ireland's planning policy direction for the next 22 years. The NPF is to be implemented through Regional Spatial and Economic Strategies (RSESs) and lower tier Development Plans and Local Area Plans. The RSES for the Southern Region sets out objectives relating tourism development that have been subject to environmental assessment, including those relating to: enhancing provision of tourism and leisure amenity; promoting tourism activity; developing a road network and public transport services, facilitating improved visitor access and longer dwell times; developing walking and cycling trails, opening greater accessibility to the marine and countryside environment by sustainable modes; and facilitating appropriate tourism development, including that relating to greenways, blueways and peatlands. When adopted, the RSESs will inform the review of existing, assessed Development Plans and Local Area Plans, which already include various provisions relating to land use, tourism and infrastructure. Such reviews will also be subject to environmental assessments.

Implementation of the Plan shall be consistent with and conform with the NPF, RSESs and lower-tier land use plans, including provisions relating to sustainable development, environmental protection and environmental management that have been integrated into these documents including through SEA and AA processes. In order to be realised, projects included in the Plan (in a similar way to other projects from any other sector) will have to comply, as relevant, with various legislation, policies, plans and programmes (including requirements for lower-tier Appropriate Assessment, Environmental Impact Assessment and other licencing requirements appropriate) that form the statutory decisionmaking and consent-granting framework, of which the Plan is not part and does not contribute towards.

<sup>&</sup>lt;sup>5</sup> Appendix II is not intended to be a full and comprehensive review of EU Directives, the transposing regulations or the regulatory framework for environmental protection and

management. The information is not exhaustive and it is recommended to consult the Directive, Regulation, Plan or Programme to become familiar with the full details of each.

#### **Section 3 SEA Methodology**

## 3.1 Introduction to the Iterative Approach

Figure 3.1 provides an overview of the integrated Plan preparation, SEA and Appropriate Assessment (AA) processes. The preparation of the Plan, SEA and AA have taken place concurrently and the findings of the SEA and AA have informed the Plan.

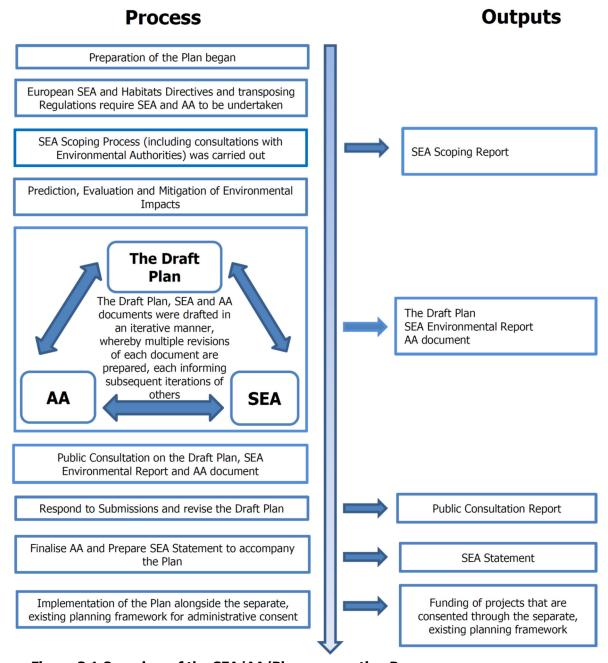


Figure 3.1 Overview of the SEA/AA/Plan-preparation Processes

# 3.2 Appropriate Assessment and Integrated Biodiversity Impact Assessment

#### 3.2.1 Appropriate Assessment

Stage 2 Appropriate Assessment (AA) has been undertaken alongside preparation of the Plan. The requirement for AA is provided under the EU Habitats Directive (Directive 1992/43/EEC).

The conclusion of the AA is that the Plan will not affect the integrity of the European Sites, alone or in combination with other plans or projects.

The preparation of the Plan, SEA and AA has taken place concurrently and the findings of the AA have informed the SEA.

## 3.2.2 Integrated Biodiversity Impact Assessment

Many elements of Integrated Biodiversity Impact Assessment as detailed in the EPA's (2013) Practitioner's Manual have been aligned with in the undertaking of the SEA for the Plan. These include:

#### Scoping

- Biodiversity-relevant issues were identified for consideration at scoping stage and these are now detailed in Section 4.
- Reference to a zone of influence is provided at Section 4.

#### **Baseline**

- Biodiversity data sources relevant for this local level assessment have been identified and datasets collated/gathered.
- The biodiversity baseline addresses designated sites and other habitats and species of ecological
- AA information has been incorporated into the SEA baseline.

#### **Alternatives**

 Impacts upon biodiversity are considered under each of the alternatives and potential conflicts can be mitigated.

#### Impact assessment

 Effects on biodiversity are identified and assessed and the AA considers the interrelationship between biodiversity and potential effects on European Sites.

#### Mitigation and monitoring

- Taking into account all measures contained within the Plan, all the proposed mitigation measures deriving from the various processes were generally consistent and compatible.
- Indicators and associated targets have been included in SEA for monitoring European Sites.

#### Reporting

- This SEA ER addresses all biodiversity-related considerations relevant for this level of assessment.
- This SEA ER contains all biodiversity-relevant information, data, figures and maps relevant for this level of assessment.
- This SEA ER has been informed by the AA findings.

#### **Communication and consultation**

- Submissions received have been taken on board.
- The preparation of the Plan, SEA and AA have taken place concurrently and the findings of the AA have informed the SEA.

#### 3.3 Scoping

#### 3.3.1 Introduction

The scope of environmental issues to be dealt with by the SEA together with the level of detail to which they are addressed was broadly decided upon taking into account the collection of environmental baseline data and input from environmental authorities. Scoping allowed the SEA to become focused upon key issues relevant to the environmental components that are specified under the SEA Directive<sup>6</sup>.

As the Plan is not likely to have significant effects on the environment in another Member State, transboundary consultations as provided for by Article 7 of the SEA Directive were not undertaken.

#### 3.3.2 Scoping Notices

Relevant environmental authorities<sup>7</sup> identified under the European Communities (Environmental Assessment of Certain Plans and Programmes) Regulations, as amended, were sent SEA scoping notices by Fáilte Ireland indicating that submissions or observations in

<sup>&</sup>lt;sup>6</sup> These components comprise biodiversity, fauna, flora, population, human health, soil, water, air, climatic factors, material assets, cultural heritage including architectural and archaeological heritage, landscape and the interrelationship between the above factors.

<sup>&</sup>lt;sup>7</sup> The following authorities were notified: The Environmental Protection Agency, the Department of Communications, Climate Action and Environment, the Department of Agriculture, Food and the Marine and the Department of Culture, Heritage and the Gaeltacht.

relation to the scope and level of detail of the information to be included in the environmental report could be made to Fáilte Ireland.

#### 3.3.3 Scoping Submissions

Submissions from the following environmental authorities were made during the SEA Scoping process:

- c) Environmental Protection Agency;
- d) Department of Agriculture, Food and Marine;
- e) Department of Communication, Climate Action and Environment; and
- f) Department of Culture, Heritage and the Gaeltacht.

These submissions were taken into account during preparation of the SEA and informed the various SEA recommendations that have been integrated into the Plan (see Section 9).

#### 3.4 Alternatives

The SEA Directive requires that reasonable alternatives (taking into account the objectives and the geographical scope of the plan or programme) are identified, described and evaluated for their likely significant effects on the environment. In accordance with this requirement, alternatives for the Plan are examined in Section 7.

## 3.5 Environmental Report

In this SEA Environmental Report, an earlier version of which was placed on public display alongside the Draft Plan, the likely environmental effects of the Plan and the alternatives are predicted and their significance evaluated.

The Environmental Report provides Fáilte Ireland, stakeholders and the public with a clear understanding of the likely environmental consequences of implementing the Plan.

Mitigation measures to prevent or reduce significant adverse effects posed by the Plan are identified in Section 9 - these have been integrated into the Plan.

This Environmental Report has been updated in order to take account of non-material changes

that were made to the original Draft Plan on foot of submissions following public display.

This Environmental Report contains the information specified in Schedule 2 of the European Communities (Environmental Assessment of Certain Plans and Programmes) Regulations 2004 (SI No. 435 of 2004) as amended (see Table 3.1).

#### 3.6 The SEA Statement

On finalisation of the Plan by Fáilte Ireland, an SEA Statement is prepared that includes information on:

- How environmental considerations have been integrated into the Plan, highlighting the main changes to the Plan that resulted from the SEA process;
- How the SEA Environmental Report and consultations have been taken into account, summarising the key issues raised in consultations and in the Environmental Report indicating what action was taken in response;
- The reasons for choosing the Plan in the light of the other alternatives, identifying the other alternatives considered, commenting on their potential effects and explaining why the Plan as adopted was selected; and
- The measures decided upon to monitor the significant environmental effects of implementing of the Plan.

#### 3.7 Difficulties Encountered

No significant difficulties were encountered in undertaking the assessment.

**Table 3.1 Checklist of Information included in this Environmental Report** 

Information Required to be included in the Environmental Report	Corresponding Section of this Report
(A) Outline of the contents and main objectives of the plan or programme, and of its relationship with other relevant plans and programmes	Sections 2, 5 and 8
(B) Description of relevant aspects of the current state of the environment and the evolution of that environment without implementation of the plan or programme	Section 4
(C) Description of the environmental characteristics of areas likely to be significantly affected	Sections 4, 7 and 8
(D) Identification of any existing environmental problems which are relevant to the plan or programme, particularly those relating to European Sites	Section 4
(E) List environmental protection objectives, established at international, EU or National level, which are relevant to the plan or programme and describe how those objectives and any environmental considerations have been taken into account when preparing the Plan	Sections 5, 7, 8 and 9
(F) Describe the likely significant effects on the environment	Sections 7 and 8
(G) Describe any measures envisaged to prevent, reduce and as fully as possible offset any significant adverse environmental effects of implementing the plan or programme	Section 9
(H) Give an outline of the reasons for selecting the alternatives considered, and a description of how the assessment was undertaken (including any difficulties)	Sections 3, 6, 7 and 8
(I) A description of proposed monitoring measures	Section 10
(J) A non-technical summary of the above information	Non-Technical Summary
(K) Interrelationships between each environmental topic	Addressed as it arises within each Section

#### **Section 4** Environmental Baseline

#### 4.1 Introduction

Reflecting the specifications in the SEA Directive, the relevant aspects of the current state of the environment for the following environmental components are identified in this section:

- Biodiversity, Flora and Fauna;
- Population and Human Health;
- Material Assets;
- Water;
- Air and Climatic Factors:
- Landscape;
- Cultural Heritage;
- Soil: and
- The interrelationship between the above factors.

Information which is relevant to planning and project development and associated environmental assessments and administrative consent of projects is identified (note that Article 5 of the SEA Directive, in accordance with the established European principle of subsidiarity, requires that the Environmental Report includes the information that may reasonably be required taking into account, inter alia, the extent to which certain matters are more appropriately assessed at different levels in that process in order to avoid duplication of the assessment).

## 4.2 Geographical Scope of the Assessment

The area to which the Plan relates covers part of the Dingle Peninsula in County Kerry (see Figure 4.1).

## 4.3 National Reporting on the Environment

The EPA's "Ireland's Environment - An Assessment 2016" report provides an integrated assessment of the overall quality of Ireland's environment, the pressures being placed on it and the societal responses to current and emerging environmental issues. This report has informed various parts of the environmental baseline provided below. The

key environmental challenges or messages identified by the report are:

#### **Environment and Health and Wellbeing**

Recognising the benefits of a good quality environment to health and wellbeing.

#### Climate Change

Accelerating mitigation actions to reduce greenhouse gas emissions and implement adaptation measures to increase resilience in dealing with adverse climate impacts.

#### **Implementation of Legislation**

Improving the tracking of plans and policies and the implementation and enforcement of environmental legislation to protect the environment.

#### **Restore and Protect Water Quality**

Implementing measures that achieve ongoing improvement in the environmental status of water bodies from source to the sea.

#### **Sustainable Economic Activities**

Integrating environmental sustainability ideas and performance accounting across economic sectors and sectoral plans should be a key policy for growth.

#### **Nature and Wild Places**

Protecting pristine and wild places that act as biodiversity hubs, contributing to health and wellbeing, and providing tourism opportunities

#### **Community Engagement**

Informing, engaging and supporting communities in the protection and improvement of the environment.

The report highlights that high quality green and blue spaces are not just for nature but are for peoples' health and wellbeing, particularly in the context of an increasingly urban society and increasing settlement densities.

## 4.4 Sustainable Development Goals

Implementation of the Plan will contribute towards efforts to achieve a number of the 17 Sustainable Development Goals of the 2030 Agenda for Sustainable Development, which were adopted by world leaders in 2015 at a United Nations Summit and came into force in 2016. These Goals include:

- Goal 3. Ensure healthy lives and promote wellbeing for all at all ages.
- Goal 6. Ensure availability and sustainable management of water and sanitation for all.

- Goal 7. Ensure access to affordable, reliable, sustainable and modern energy for all.
- Goal 8. Promote sustained, inclusive and sustainable economic growth, full and productive employment and decent work for all.
- Goal 9. Build resilient infrastructure, promote inclusive and sustainable industrialization and foster innovation.
- Goal 11. Make cities and human settlements inclusive, safe, resilient and sustainable.
- Goal 12. Ensure sustainable consumption and production patterns.
- Goal 13. Take urgent action to combat climate change and its impacts.
- Goal 15. Protect, restore and promote sustainable use of terrestrial ecosystems, sustainably manage forests, combat desertification, and halt and reverse land degradation and halt biodiversity loss.

# 4.5 Likely Evolution of the Environment in the Absence of the Plan

The likely evolution of the environment in the absence of a plan would resemble the environmental effects that are described for Alternative 1 (Business as Usual) under Section 7

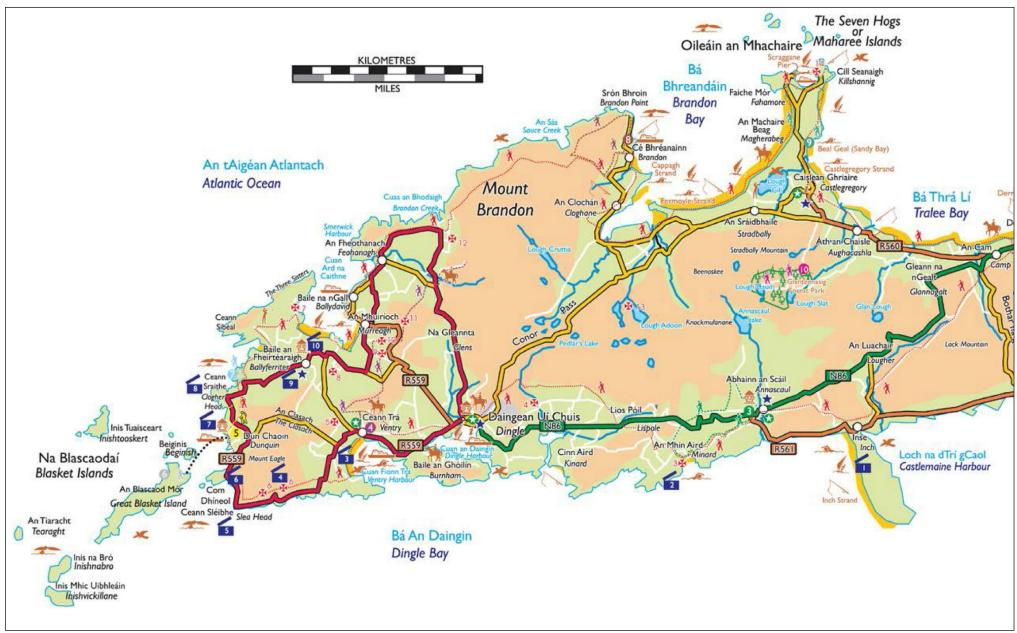


Figure 4.1 Area to which the Plan relates

## 4.6 Biodiversity and Flora and Fauna

#### 4.6.1 Overview

Information on biodiversity and flora and fauna which is relevant to project planning and development and associated environmental assessment and administrative consent of projects includes available information on designated ecological sites and protected species, ecological connectivity (including stepping stones and corridors) and non-designated habitats.

#### Ecological designations include:

 Special Areas of Conservation<sup>8</sup> (SACs) and Special Protection Areas<sup>9</sup> (SPAs);

- <sup>8</sup> SACs have been selected for protection under the European Council Directive on the conservation of natural habitats and of wild fauna and flora (92/43/EEC) by the DECLG due to their conservation value for habitats and species of importance in the European Union. The Habitats Directive seeks to establish Natura 2000, a network of protected areas throughout the EU. It is the responsibility of each member state to designate SACs to protect habitats and species, which, together with the SPAs designated under the 1979 Birds Directive, form Natura 2000.
- <sup>9</sup> SPAs have been selected for protection under the 1979 European Council Directive on the Conservation of Wild Birds (79/409/EEC) referred to as the Birds Directive by the DECLG due to their conservation value for birds of importance in the European Union.
- <sup>10</sup> pNHAs were published on a non-statutory basis in 1995, but have not since been statutorily proposed or designated. These sites are of significance for wildlife and habitats.
- <sup>11</sup> Ramsar Sites are designated and protected under the Convention of Wetlands of International Importance, especially as Water Fowl Habitat, which was established at Ramsar in 1971 and ratified by Ireland in 1984. Ireland presently has 45 sites designated as Wetlands of International Importance, with surface areas of 66,994 hectares. The objective of a Ramsar site is the conservation of wetlands for wildfowl. While Ireland ratified the Ramsar Convention in 1984 there is no legal backing for Ramsar sites unless they are also Nature Reserves or SPAs and as such are protected by the Wildlife Acts 1976 and 2000 or the Birds or Habitats Directives. There are two Ramsar Sites located within the peninsula: Castlemaine Harbour (3IE016) and Tralee Bay (3IE015).
- <sup>12</sup> Under the OSPAR Convention to Protect the Marine Environment of the North East Atlantic, Ireland committed to establishing marine protected areas to protect biodiversity (OSPAR MPAs). Ireland established a number of its cSACs as OSPAR MPAs for marine habitats. There are two OSPAR MPAs adjacent to the peninsula: Tralee Bay and Magharees Peninsula, West to Cloghane OSPAR MPA, and the Blasket Islands OSPAR MPA.
- <sup>13</sup> Salmonid waters are designated and protected as under the European Communities (Quality of Salmonid Waters) Regulations 1988 (SI No. 293 of 1988). Designated Salmonid Waters are capable of supporting salmon (*Salmo*)

- Proposed Natural Heritage Areas (pNHAs)<sup>10</sup>;
- Nature Reserves;
- Ramsar Sites<sup>11</sup>;
- Marine Protected Areas (MPAs)<sup>12</sup>;
- Salmonid Waters<sup>13</sup>;
- Shellfish Waters<sup>14</sup>;
- Freshwater Pearl Mussel catchments;
- Flora Protection Order<sup>15</sup> sites;
- Certain entries to the Water Framework Directive Register of Protected Areas<sup>16</sup>;
- Wildfowl Sanctuaries (see S.I. 192 of 1979)<sup>17</sup>;
- Tree Preservation Orders (TPOs)<sup>18</sup>;
- Ecological connectivity and networks;
- EPA Ecological Network Classes<sup>19</sup>;
- CORINE Landcover<sup>20</sup>.
- Watercourses, wetlands and peatlands; and
- Other sites of high biodiversity value or ecological importance, e.g. BirdWatch Ireland's 'Important Bird Areas'.

salar), trout (Salmo trutta), char (Salvelinus) and whitefish (Coregonus).

14 In order to protect existing shellfish waters and to ensure

- <sup>14</sup> In order to protect existing shellfish waters and to ensure the future protection of these areas, the European Union introduced the Shellfish Waters Directive (2006/113/EC). The purpose of this Directive is to put in place concrete measures to protect waters, including shellfish waters, against pollution and to safeguard certain shellfish populations from various harmful consequences, resulting from the discharge of pollutant substances into the sea. The Directive applies to the aquatic habitat of bivalve and gastropod molluscs only (includes oysters, mussels, cockles, scallops and clams). It does not include crustaceans such as lobsters, crabs and crayfish.
- <sup>15</sup> The current list of plant species protected by Section 21 of the Wildlife Act, 1976 is set out in the Flora (Protection) Order, 1999.
- <sup>16</sup> In response to the requirements of the Water Framework Directive a number of water bodies or parts of water bodies which must have extra controls on their quality by virtue of how their waters are used by wildlife have been listed on Registers of Protected Areas (RPAs). RPAs include those for Protected Habitats or Species, Shellfish, Salmonid, Nutrient Sensitive Areas, Recreational Waters and Drinking Water.
- $^{17}$  Wildfowl Sanctuaries are areas that have been excluded from the 'Open Season Order' so that game birds can rest and feed undisturbed. There are 68 sanctuaries in the State. Shooting of game birds is not allowed in these sanctuaries.
- $^{18}$  TPOs are a planning mechanism whereby individual trees or groups of trees can be identified as important and protected by a TPO.
- <sup>19</sup> This is an EPA dataset identifying a national spread of Ecological Network Classes which have been informed by CORINE land cover data. The study developed criteria to classify the relative importance of different areas within an Ecological Network. Five Classes of areas were defined on the basis of naturalness.
- <sup>20</sup> Land cover is the observed physical cover, as seen from the ground or through remote sensing, including for example natural or planted vegetation, water and human constructions which cover the earth's surface.

## 4.6.2 Key Ecological Sensitivities

Key ecological sensitivities comprise:

- Upland areas stretching from the Slieve Mish range to Mount Brandon - these support populations of many rare plant species such as Betony and Cornish Moneywort (endemic to the Dingle Peninsula);
- Aquatic and riverine ecology associated with the peninsula's various streams, rivers (such as Garfinny River Owenascaul, Emlagh, Feohanagh and Groin) and lakes (such as Gill, Cruite, Anascaul-Scail and Geal); and
- Coastal areas and marine waters and associated aquatic ecology.

The sensitive features – both habitats and species – identified for European designations that cover much of the Peninsula (see Section 4.6.4 below) are likely to be indicative of the key sensitive features across and surrounding Peninsula.

#### 4.6.3 Existing Fáilte Ireland Environmental Monitoring

Fáilte Ireland regularly engages environmental research that is used to make informed management decisions and produce robust guidelines to facilitate the protection of the environment. From its inception in 2014, the Wild Atlantic Way (WAW) Operational Programme Monitoring Programme (undertaken to date by CAAS on behalf of Fáilte Ireland guided by relevant stakeholders) has been conducting research into the impacts of tourism on the receiving environment. To date the surveys have covered 43 sites and monitored the activities and effects of over 20,000 visitors to WAW discovery points.

This research characterises visitor movements at each site while examining the ecological features and sensitives present. A detailed assessment of the site facilities and management actions on site is also undertaken. From this data, impacts to ecological features are quantified in a systematic way and management recommendations are made. Over the first 4 years of the monitoring, the data has shown that visitors themselves cause low-level effects, and high-level effects are

predominantly caused by the mismanagement of sites. As well as the site-specific data being collected, the monitoring program collates and interprets existing national environmental indicator data compiling the results into annual macro monitoring reports. The WAW monitoring research is guided by an independent working group that steers the research and develops the program as the data is collected. This working group comprises of members from the EPA, NPWS, Environmental Pillar and a representative from each of the County Councils along the WAW.

Each year the results are refined and published online in the form of Visitor Observation Reports, Ecological Impact Reports and the Macro Monitoring Reports. The reports are then dissected and detailed reports containing all relevant site-specific information are sent to each of the County Councils along the WAW; as well as any site management teams at sites not under the management of the County Council. This ensures that the research can be harnessed on site by those responsible while contributing towards informed management plans and guidelines created by Fáilte.

This extensive database demonstrates that over 85% of visitors observed at WAW discovery points are having low or no effects on the ecological features or processes at these sites. Ecological impacts observed comprise:

- Destruction of structures, vegetation or fauna;
- Trampling of herbaceous vegetation;
- Disturbance of wildlife;
- Heavy littering or dumping quantities of waste;
- Addition/alteration of site features, transient emissions, noise;
- Harvesting of large quantities of shells from beach sites;
- Fishing activities;
- Removal and throwing of large rocks; and
- Unrestricted dogs causing disturbances to wildlife.

It is assumed that visitor interactions within the area to which the Plan relates will be consistent with the trends, activities and effects recorded in this dataset.

The Monitoring Programme has identified that dunes, machair, maritime grasslands and upland habitats such as heathlands are the most sensitive/vulnerable to visitor effects.

Therefore, the management of visitor movements within these habitats is key for the avoidance of potential effects.

#### 4.6.4 European Sites

A significant portion of the Peninsula, its coastline and its surrounding waters are designated as European Sites (see Section 4.6.4 below). European Sites in the area to which the Plan relates occur in the greatest concentrations along the coastline and in upland areas. European Sites comprise:

- Special Areas of Conservation<sup>21</sup> (SACs), including candidate SACs; and
- Special Protection Areas<sup>22</sup> (SPAs).

The SEA uses the same zone of influence cited in the AA; a 15 km buffer around the area to which the Plan relates (see sites within this zone listed on Table 4.1 and mapped on Figure 4.2). The AA review of all sites within this zone has allowed a determination to be made that in the absence of significant hydrological links the characteristics of the VEDP will not impose effects beyond the 15 km buffer.

There are number of SACs designated within and adjacent to the Peninsula including Mount Brandon SAC<sup>23</sup>, Castlemaine Harbour SAC<sup>24</sup>, Tralee Bay and Magharee Peninsula, West to Cloghane SAC<sup>25</sup>, Blasket Islands SAC<sup>26</sup> and Slieve Mish Mountains SAC<sup>27</sup>.

There are number of SPAs designated within and adjacent to the Peninsula including Dingle

Peninsula SPA<sup>28</sup>, Magharee Islands SPA<sup>29</sup>, Castlemaine Harbour SPA<sup>30</sup>, Tralee Bay Complex SPA<sup>31</sup> and Blasket Islands SPA<sup>32</sup>.

Table 4.1 European Sites within and adjacent to the area to which the Plan relates

European Sites			
Designation	Code	Site Name	
SAC	000332	Akeragh, Banna and Barrow Harbour	
	000343	Castlemaine Harbour	
	000365	Killarney National Park, Macgillycuddy's Reeks And Caragh River Catchment	
	000370	Lough Yganavan And Lough Nambrackdarrig	
	000375	Mount Brandon	
	002070	Tralee Bay And Magharees Peninsula, West To Cloghane	
	002112	Ballyseedy Wood	
	002165	Lower River Shannon	
	002172	Blasket Islands	
	002185	Slieve Mish Mountains	
	002261	Magharee Islands	
	002263	Kerry Head Shoal	
SPA	004008	Blasket Islands	
	004029	Castlemaine Harbour	
	004125	Magharee Islands	
	004153	Dingle Peninsula	
	004154	Iveragh Peninsula	
	004188	Tralee Bay Complex	
	004189	Kerry Head	

For more detail on European Sites please refer to the AA document that accompanies the Plan and this SEA Environmental Report.

<sup>&</sup>lt;sup>21</sup> SACs have been selected for protection under the European Council Directive on the conservation of natural habitats and of wild fauna and flora (92/43/EEC) due to their conservation value for habitats and species of importance in the European Union. The Habitats Directive seeks to establish Natura 2000, a network of protected areas throughout the EU. It is the responsibility of each member state to designate SACs to protect habitats and species, which, together with the SPAs designated under the 1979 Birds Directive, form Natura 2000. The European Communities (Birds and Natural Habitats) Regulations 2011 consolidate the European Communities (Natural Habitats) Regulations 1997 to 2005 and the European Communities (Birds and Natural Habitats)(Control of Recreational Activities) Regulations 2010. The Regulations have been prepared to address several judgments of the Court of Justice of the European Union (CJEU) against Ireland, notably cases C-418/04 and C-183/05, in respect of failure to transpose elements of the Birds Directive and the Habitats Directive into Irish law.

<sup>&</sup>lt;sup>22</sup> SPAs have been selected for protection under the 1979 European Council Directive on the Conservation of Wild Birds (79/409/EEC) - referred to as the Birds Directive - due to their conservation value for birds of importance in the EU.

<sup>&</sup>lt;sup>23</sup> Sensitive features include: Vegetated sea cliffs; Oligotrophic waters; Oligotrophic to mesotrophic standing waters; Heaths; Grasslands; and Blanket bogs and Freshwater Pearl Mussel.

<sup>&</sup>lt;sup>24</sup> Sensitive features include: Estuaries; Mudflats and sandflats; Vegetated sea cliffs; Mediterranean salt meadows; Embryonic shifting dunes; Salmon; and Otter.

<sup>&</sup>lt;sup>25</sup> Sensitive features include: Estuaries; Mudflats and sandflats; Coastal lagoons; Reefs; Shifting dunes; Fixed coastal dunes; and Otter.

<sup>&</sup>lt;sup>26</sup> Sensitive features include: Reefs; Vegetated sea cliffs; Heaths; Sea caves; Harbour Porpoise; and Grey Seal.

<sup>&</sup>lt;sup>27</sup> Sensitive features include: Heaths; Calcareous rocky slopes; Killarney Fern.

<sup>&</sup>lt;sup>28</sup> Sensitive features include: Fulmar; Peregrine; and Chough.

<sup>&</sup>lt;sup>29</sup> Sensitive features include: Storm Petrel; Common Gull; Common Tern; and Arctic Tern.

<sup>30</sup> Sensitive features include: Red-throated Diver; Cormorant; Mallard; Oystercatcher; and Redshank.

<sup>&</sup>lt;sup>31</sup> Sensitive features include: Whooper Swan; Brent Goose; and Oystercatcher.

<sup>&</sup>lt;sup>32</sup> Sensitive features include: Herring Gull; Kittiwake; Arctic Tern and Razorbill.

## 4.6.5 Natural Heritage Areas and Proposed Natural Heritage Areas

Natural Heritage Areas (NHAs) are designated due to their national conservation value for ecological and/or geological/geomorphological heritage. They cover nationally important seminatural and natural habitats, landforms or geomorphological features, wildlife plant and animal species or a diversity of these natural attributes. NHAs are designated under the Wildlife (Amendment) Act 2000. Proposed NHAs (pNHAs) were published on a non-statutory basis in 1995, but have not since been statutorily proposed or designated.

There are no NHAs designated within or adjacent to the Peninsula but there are number of pNHAs including those listed on Table 4.2 and mapped on Figure 4.3.

Table 4.2 pNHAs within and adjacent to the area to which the Plan relates

the area to which the Plan relates			
Proposed Natural Heritage Areas			
Designation	Code	Site Name	
pNHA	000332	Akeragh, Banna And Barrow Harbour	
	000343	Castlemaine Harbour	
	000365	Killarney National Park, Macgillycuddy's Reeks And Caragh River Catchment	
	000370	Lough Yganavan And Lough Nambrackdarrig	
	000375	Mount Brandon	
	001341	Church Hill, Tralee	
	001350	Doulus Head To Cooncrome Harbour	
	001359	Illaunnabarnagh Island	
	001372	Parkmore Point	
	001377	Slea Head	
	001379	Sybil Point/Carrigbrean	
	001384	Ventry Dunes And Marshes	
	001958	Smerwick Harbour Sandhills And Marshes	
	001960	Burnham Inlet	
	001961	Emlagh East Salt Marshes	
	001962	Mucklaghmore Island	
	001963	Gurrig Island (Magharees)	

<sup>&</sup>lt;sup>33</sup> The CORINE (Coordinated Information on the Environment) land cover data series was devised as a means of compiling geo-spatial environmental information in a standardised and comparable manner. CORINE has become a key data source for informing environmental and planning policy on a national and European level. The main land cover type in Ireland is agricultural land including

Proposed Natural Heritage Areas		
	001964	Illauntannig
		(Magharees)
	001965	Inishtooskert And
		Illaunimmil (Magharees)
	002070	Tralee Bay And
		Magharees Peninsula,
		West To Cloghane

#### 4.6.6 Land Cover Mapping

CORINE<sup>33</sup> land cover mapping for the Peninsula is shown on Figure 4.4. The two most dominant land cover types are pastures and peat bogs.

Categories from CORINE mapping that may indicate areas likely to contain Annex I habitats, in the area to which the Plan relates, include:

- Peat bogs;
- Natural grassland;
- Water bodies;
- Coastal lagoons;
- Mixed forests;
- Coniferous forest;
- Moors and heaths;
- Intertidal flats;
- Beaches dunes sand;
- Inland marshes;
- Sparsely vegetated areas;
- Salt marshes;
- Transitional woodland and scrub; and
- Land principally occupied by agriculture with areas of natural vegetation.

## 4.6.7 Register of Protected Areas

In response to the requirements of the Water Framework Directive a number of water bodies or parts of water bodies that must have extra controls on their quality by virtue of how their waters are used by people and by wildlife have been listed on Registers of Protected Areas (RPAs).

The groundwater underlying the Peninsula is part of the wider groundwater area relating to drinking water sources.

There are number of rivers on the Peninsula that are included on the RPA for drinking water:

forestry, which accounts for two-thirds of the national landmass. Most of this is permanent grassland pastures. Peatlands and wetlands are the second most widespread land cover type, covering almost one-fifth of the country. While forested areas cover about one-tenth of the country. Despite rapid development in the past two decades, Ireland's landscape is predominantly rural and agricultural.

Feohanagh; Owenalondrig, Owenacashla; Gowlane; Finglas (Tralee Bay); Emlagh; and Shanakgal.

Tralee Bay, Inner Bay Maharees and Cromane are listed on the RPA for shellfish areas.

The number of bathing locations around the Peninsula are also included on the RPA for bathing waters: Fionntrá (Ventry); Inch; Castlegregory; and Maharabeg.

#### 4.6.8 Other Designations

Other designations mapped on Figure 4.3 include Nature Reserves and Freshwater Pearl Mussel catchments.

Nature Reserves are areas of importance to wildlife, which is protected under Ministerial order. There are currently 78 Statutory Nature Reserves in Ireland. Most are owned by the State but some are owned by organisations or private landowners. There are four Nature Reserves designated within or adjacent to the Peninsula: Tearaght Island (to the west of the Peninsula); Mount Brandon; Derrymore Island (in the north of the Peninsula); and Tralee Bay (to the north of the Peninsula).

Freshwater Pearl Mussel is a globally threatened, long-lived and extremely sensitive species that can be impacted by many forms of pollution, particularly sediment and nutrient pollution and by hydrological and morphological changes, which may arise from developments, activities or changes in any part of the catchment. There are two Fresh Pearl Mussel catchments identified (see Figure 4.3):

- Catchments of SAC populations listed in S.I. 296 of 2009; and
- Catchments of other extant populations.

#### 4.6.9 Existing Problems

The Department of Arts, Heritage and the Gaeltacht's Article 17 report on the Status of EU Protected Habitats and Species in Ireland (2013) identifies many Irish habitats to be of unfavourable status and many to be still declining, although it also identifies that a range of positive actions are underway. The report identifies that the majority of EU-protected species are, however, in "Favourable" status in Ireland, and stable, although a small number are considered to be in "Bad" status and

continue to require concerted efforts to protect them.

The Plan includes robust measures to contribute towards the protection of biodiversity and flora and fauna and associated ecosystem services.

Previous changes in land uses arising from human development have resulted in a loss of biodiversity and flora and fauna however, legislative objectives governing biodiversity and fauna were not identified as being conflicted with.

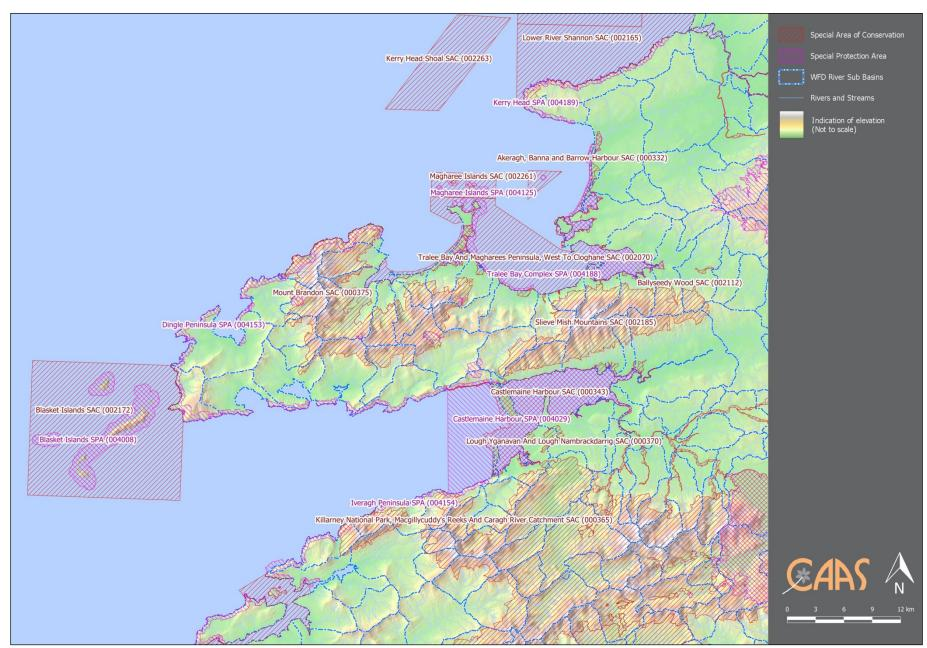


Figure 4.2 European Sites within and adjacent to the area to which the Plan relates

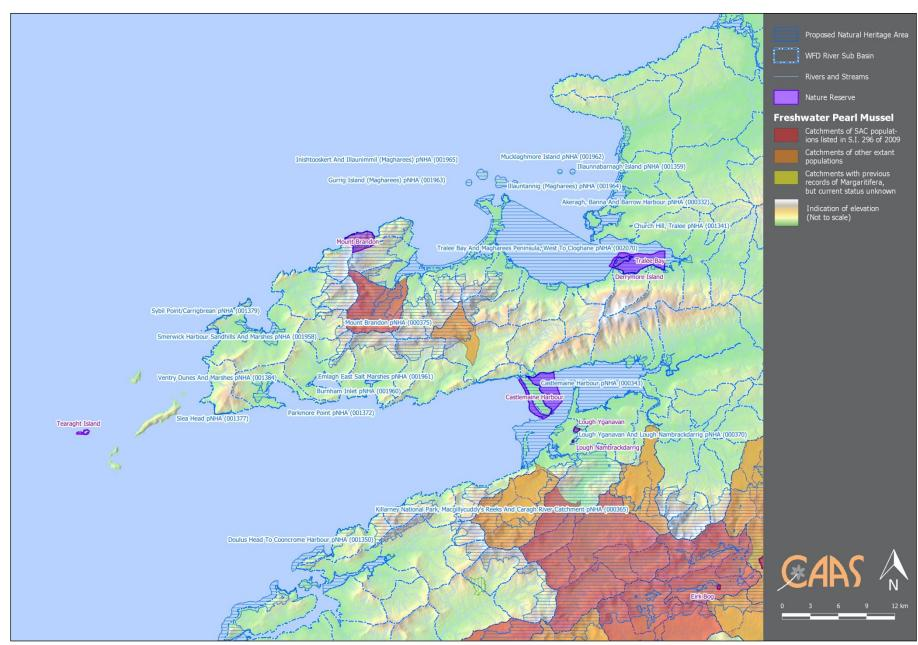
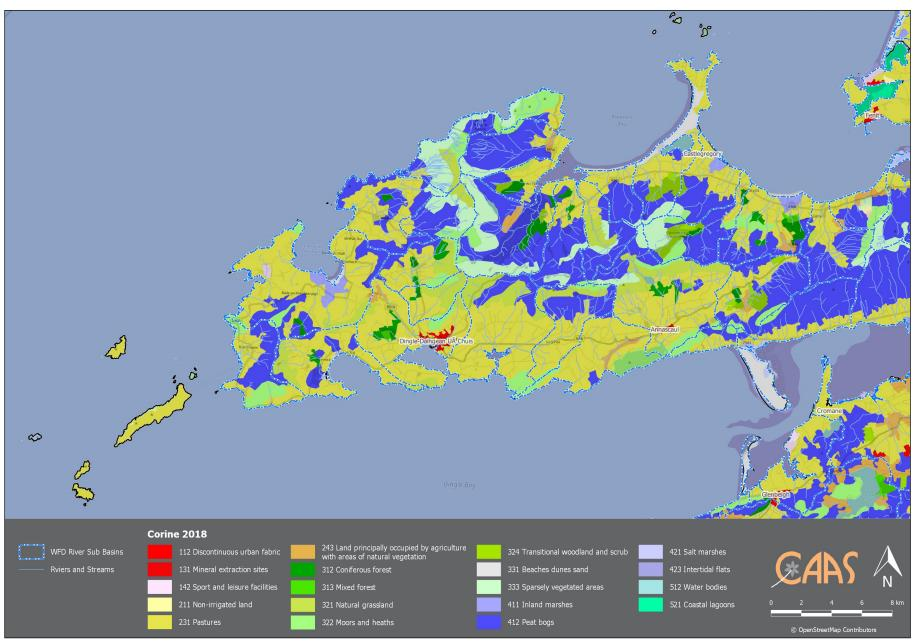
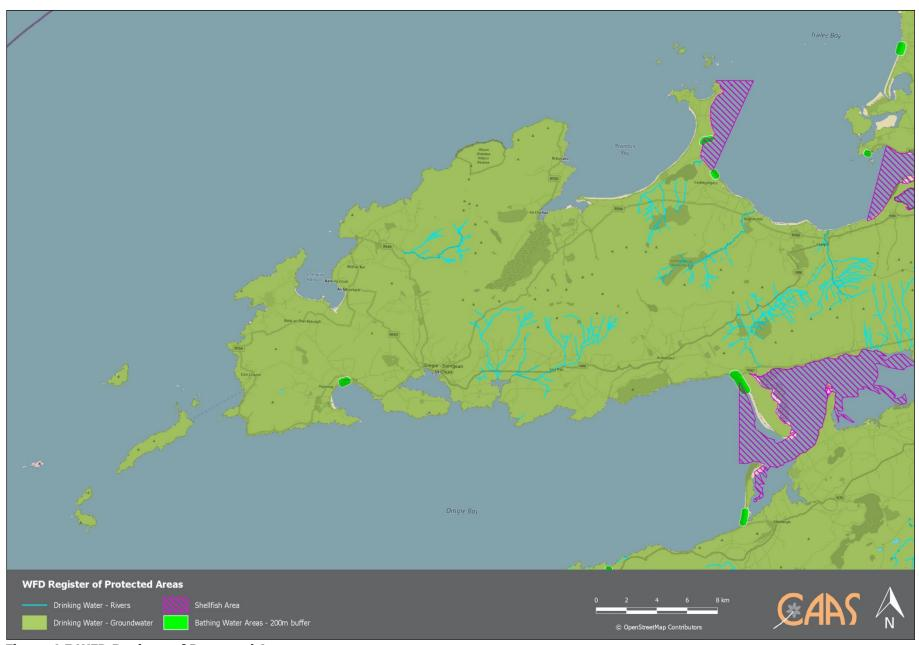


Figure 4.3 Other Ecological Designations within and adjacent to the area to which the Plan relates



**Figure 4.4 CORINE Land Cover Mapping 2018** 



**Figure 4.5 WFD Register of Protected Areas** 

## 4.7 Population and Human Health

#### 4.7.1 Population

Using the 2016 Census data, the population of the Dingle Peninsula to which the Plan relates was estimated to be 10,350 persons<sup>34</sup> and population of Daingean Uí Chúis, the biggest settlement on the Peninsula was 2,050 persons.

Population has the potential to interact with various environmental components. Potential interactions include:

- Interactions with landslides (see Section 4.8.4);
- Recreational and development pressure on habitats and landscapes (see Section 4.6);
- Contribution towards increase in demand for waste water treatment at the municipal level (see Section 4.11);
- Contribution towards increase in demand for water supply and associated potential impact of water abstraction (see Section 4.11);
- Potential interactions in flood-sensitive area (see Section 4.9.9); and
- Potential effects on water quality (see Section 4.9).

#### 4.7.2 Human Health

Human health has the potential to be impacted environmental vectors upon by (i.e. environmental components such as air, water or soil through which contaminants or pollutants, which have the potential to cause harm, can be transported so that they come into contact with human beings). Hazards or nuisances to human health can arise as a result of exposure to these vectors arising from incompatible adjacent land uses for example. These factors have been considered with regard to the description of: the baseline of each environmental component; and the identification and evaluation of the likely significant environmental effects of implementing the Plan.

#### 4.7.3 Existing Problems

The greatest health risk from radiation in Ireland is caused by radon. The presence of radon gas, a naturally occurring radioactive gas that originates from the decay of uranium in rocks and soils, occurs across the country. It accounts for more than half of the total radiation dose received by the Irish population. As a known carcinogen, in the same category as tobacco smoke and asbestos it is a cause of lung cancer. Exposure to radon for long periods or at high concentrations can lead to lung cancer.

The number of homes within the area to which the Plan relates with radon levels above the reference level is within the normal range experienced in other locations across the country<sup>35</sup>.

Also refer to the other sections of this report referred to above with respect interactions with other environmental components.

#### 4.8 **Soil**

#### 4.8.1 Introduction

Soil is the top layer of the earth's crust. It is formed by mineral particles, organic matter, water, air and living organisms. Soil can be considered as a non-renewable natural resource because it develops over very long timescales. It is an extremely complex, variable and living medium and performs many vital functions including: food and other biomass production, storage, filtration transformation of many substances including water, carbon, and nitrogen. Soil has a role as a habitat and gene pool, serves as a platform for human activities, landscape and heritage and acts as a provider of raw materials. Such functions of soil are worthy of protection because of their socio-economic as well as environmental importance. Soils in any area are the result of the interaction of various factors, such as parent material, climate, vegetation and human action.

To date, there is no legislation which is specific to the protection of soil resources. However,

http://www.epa.ie/radiation/radonmap

<sup>&</sup>lt;sup>34</sup> Total population was estimated using the interactive Census 2016 mapping tool for Small Area Population Statistics (SAPMAP) for the following Electoral Divisions: Ballinvoher, An Baile Dubh, Ballynacourty, Cé Bhréanainn, Castlegregory, An Clochán, Deelis, An Daingean, Dún

Chaoin, Dún Urlann, Na Gleannta, Inch, Cill Maoilchéadir, Cill Chuáin, Cinn Aird, Lack, Márthain, An Mhin Aird, An Sráidbhaile, Ceann Trá, Kilgobban and Knockglass.

<sup>35</sup> Mapping available at

there is currently an EU Thematic Strategy on the protection of soil that includes a proposal for a Soil Framework Directive that proposes common principles for protecting soils across the EU.

#### 4.8.2 Soil Types

Rain fed peat soils and brown podzols are the two most dominant soils across the Peninsula (see Figure 4.6). Much of the peat soils areas are subject to ecological designations (see Section 4.6). Other soils identified across the area to which the Plan relates include:

- Lithosols<sup>36</sup> in the upland and coastal areas;
- Brown earths<sup>37</sup> to the north-east, south and south-east of the Peninsula; and
- Alluvial soils<sup>38</sup> in the flood plains of the rivers and streams.

Outcropping rock is identified in a number of upland locations.

#### 4.8.3 County Geological Sites

There are number of County Geological Sites across the area to which the Plan relates. These Sites do not receive statutory protection like Natural Heritage Areas but receive an effective protection from their inclusion in the planning system.

The greatest concentrations of County Geological Sites across the Peninsula occur in upland and coastal areas<sup>39</sup>.

#### 4.8.4 Landslides

The term "landslide" describes a wide variety of processes that result in the downward and outward movement of materials such as rock, debris, earth, mud and peat under the force of gravity. Issues such as existing ground conditions, slope stability and storage of

excavated material have the potential to influence susceptibility to landslides/bog bursts. The potential impacts of landslides include loss of human life/injury, flooding, pollution of watercourses and impacts upon aquatic biodiversity.

The Peninsula has several locations with a history of multiple landslide events<sup>40</sup>. These events occur in upland areas and in areas along the Peninsula's south coast and include Kinard West (2016), Dun Chaoin (2007), Ballymacdoyle Hill (c. 2000) and Ardrinane (c. 1999). The GSI have identified various upland and coastal areas across the Peninsula that are of high and moderately high levels of landslide susceptibility.

#### 4.8.5 Existing Problems

There have been a number of landslide events across the Peninsula and there are various areas identified by the GSI as being of elevated levels of landslide susceptibility (see Section 4.8.4).

Legislative objectives governing soil were not identified as being conflicted with.

<sup>&</sup>lt;sup>36</sup> Lithosols are shallow non-calcareous soils, commonly overlying hard rock or skeletal and gravelly material. They tend to be stony soils, or with shattered bedrock and are associated with frequent rock outcrops.

<sup>&</sup>lt;sup>37</sup> Brown earths are well drained mineral soils, associated with high levels of natural fertility.

 $<sup>^{38}</sup>$  These are associated with alluvial (clay, silt or sand) river deposits.

<sup>&</sup>lt;sup>39</sup> County Geological Sites include Blasket Island; Slea Head; Dunbeg; Ballymore to Slea Head; Parkmore Point; Slea Head to Dunquin; Blasket Island; Dunquin; Commons North; Dingle Silurian Coast; Sybil Head - Smerwick Harbour; Dun an Oir Coosgorrib (Smerwick Harbour);

Trabeg Strand - Bulls Head; Minard Bay - Bull Head Annascaul; Kilmurry Bay to Minard Castle; Lough Doon; Lough Doon/ Brandon; Mount Brandon; Sauce Creek; Ballydavid Head; Kilmurry Bay to Minard Castle; Inch - Castlemaine Harbour –Rossbehy; Inch to Redcliff; Camp Valley; Caherconree and Derrymore Glen; Owencashla Valley; Brandon Bay; Maharees; and Tralee Bay.

<sup>&</sup>lt;sup>40</sup> Over 2,500 landslide events are recorded in the National Landslides Database available from GSI (<a href="www.qsi.ie">www.qsi.ie</a>). This dataset also includes Landslide Susceptibility Mapping to assist in the identification of areas that are likely to experience land sliding.

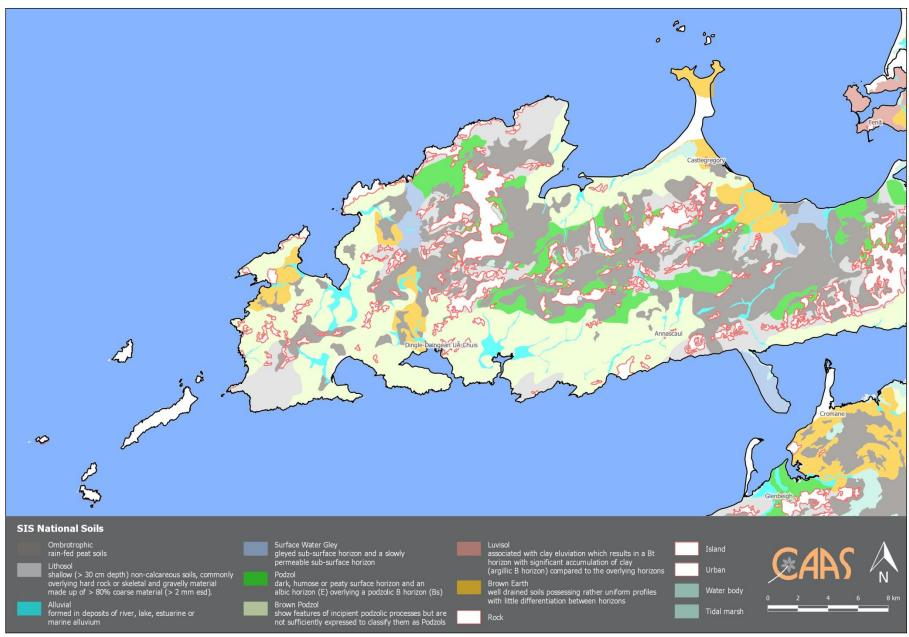


Figure 4.6 Soils

#### 4.9 Water

### 4.9.1 The Water Framework Directive

Since 2000, Water Management in the EU has been directed by the Water Framework Directive 2000/60/EC (WFD). The WFD requires that all Member States implement the necessary measures to prevent deterioration of the status of all waters - surface, ground, estuarine and coastal - and protect, enhance and restore all waters with the aim of achieving *good status*. All public bodies are required to coordinate their policies and operations so as to maintain the *good status* of water bodies which are currently unpolluted and improve polluted water bodies to *good status*.

Article 4 of the WFD sets out various exemptions for deterioration in status caused as a result of certain physical modifications to water bodies. This is provided: all practicable mitigation measures are taken; there are reasons of overriding public interest or the benefits to human health, safety or sustainable development outweigh the benefits in achieving the WFD objective; there are no better alternatives; and the reasons for the physical modification are explained in the River Basin Management Plan (RBMP).

The EU's Common Implementation Strategy Guidance Documents No. 20 and 36 provide guidance on exemptions to the environmental objectives of the WFD.

For the purpose of assessment, reporting and management, water is divided into groundwater, rivers, lakes, estuarine waters and coastal waters that are in turn divided into specific, clearly defined water bodies.

#### 4.9.2 Zone of Influence

The Zone of Influence of the Plan beyond the area to which the Plan relates, with respect to impacts upon waters can be estimated to be all

<sup>41</sup> This catchment includes the area drained by the River Feale and all streams entering tidal water in Tralee Bay and between Clogher Head and Kilconly Point. The catchment is characterised by an inland upland area underlain by shales and sandstones with low-lying coastal area underlain by relatively pure karstified limestones and mountainous peninsular areas that are underlain by old red sandstone.
<sup>42</sup> This catchment includes the area drained by the Rivers Laune and Maine and all streams entering tidal water bodies of groundwater and all surface waters downstream areas of catchments which drain the area to which the Plan relates.

#### 4.9.3 Surface Water Drainage

A catchment is an area of land contributing to a waterbody, with all the water ultimately running off to a single outlet. The WFD requires water quality management to be based on natural river catchments i.e. by reference to the natural, environmental unit rather than by reference to administrative or legal boundaries, which often fragment river catchments.

The main rivers in the area are the Milltown River, Feohanagh River, Garfinny River, Owenanscaul River and the Owenalondrig River.

The surface water from the area to which the Plan relates drains into two catchments: Tralee Bay-Feale<sup>41</sup> to the north of the Peninsula; and Laune-Maine-Dingle Bay<sup>42</sup> to the south.

#### 4.9.4 Surface Water Status

The WFD defines 'overall surface water status' as the general expression of the status of a body of surface water, determined by the poorer of its ecological status and its chemical status. Thus, in order to achieve 'good surface water status' both the ecological status and the chemical status of a surface water body need to be at least 'good'.

Ecological status is an expression of the structure and functioning of aquatic ecosystems associated with surface waters. Such waters are classified as of 'good ecological status' when they meet Directive requirements.

Chemical Status is a pass/fail assignment with a failure defined by a face-value exceedance of an Environmental Quality Standards (EQS) for one or more Priority Action Substances (PAS) listed in Annex X of the Water Framework Directive (WFD). The EQS values for individual PAS substances are set at European level. Good

between Glanearagh Head and Clogher Head. In this catchment, the limestone valley is nearly completely submerged by the sea – having been preferentially eroded compared to the sandstone ridges lying either side of it and the valley is now filled by Dingle Bay while the sandstone ridges on either side form the Iveragh and Dingle Peninsulas.

surface water chemical status means that concentrations of pollutants in the water body do not exceed the environmental limit values specified in the Directive.

The WFD surface water status (2010-2015) of rivers, lakes, coastal and transitional waters, within and surrounding the area to which the Plan relates as shown on Figure 4.7.

Rivers are generally of *high* or *good* status. However the Milltown, Oweanafeanna and Glennahoo. Rivers and their tributaries are identified as being of *poor* status Owenmore River and its tributaries are identified as being of *moderate* status. Lough Gill in the north of the Peninsula is identified as being of *poor* status. In addition, there are a number of *unassigned*<sup>43</sup> rivers and lakes across the Peninsula.

To the north of the Peninsula, the status of the coastal water in Tralee Bay is identified as *moderate* (Inner Bay) and *good* (Outer Bay), and *poor* status (Lough Gill; transitional waterbody).

To the south of the Peninsula coastal waters are identified as unassigned while the transitional waters of Castlemaine Harbour are identified as being of *good* status.

#### 4.9.5 Groundwater Status

Groundwater is stored in the void spaces in underground layers of rock, or aquifers. These aquifers are permeable, allowing both the infiltration of water from the soils above them and the yielding of water to surface and coastal waters. Groundwater is the part of the subsurface water that is in the saturated zone the zone below the water table, the uppermost level of saturation in an aquifer at which the pressure is atmospheric, in which all pores and fissures are full of water.

For groundwater bodies, the approach to classification is different from that for surface water. For each body of groundwater, both the chemical status and the quantitative must be determined. Both have to be classed as either *good* or *poor*. The WFD sets out a series of criteria that must be met for a body to be classed as good chemical and quantitative status.

The WFD status (2010-2015) of all groundwater underlying the area to which the Plan relates is identified as being of *good status*, meeting the objectives of the WFD.

## 4.9.6 Aquifer Vulnerability and Productivity

The Geological Survey of Ireland (GSI) rates groundwaters according to both their productivity and vulnerability to pollution. The area to which the Plan relates is underlain by a poor bedrock aquifer (unproductive except for local zones).

Aquifer vulnerability refers to the ease with which pollutants of various kinds can enter into groundwater. The aquifers underlying most the area to which the Plan relates are generally classified as being of *high vulnerability* and *extreme vulnerability* and *rock at or near surface or Karst* (see Figure 4.8).

## 4.9.7 WFD Registers of Protected Areas

The WFD requires that Registers of Protected Areas (RPAs) are compiled for a number of water bodies or part of water bodies which must have extra controls on their quality by virtue of how their waters are used by people and by wildlife.

The WFD requires that these RPAs contain: areas from which waters are taken for public or private water supply schemes; designated shellfish production areas; bathing waters; areas which are affected by high levels of substances most commonly found in fertilizers, animal and human wastes - these areas are considered nutrient sensitive; areas designated for the protection of habitats or species e.g. Salmonid areas; Special Areas of Conservation (SACs); and, Special Protection Areas (SPAs).

Entries to the RPAs within and adjacent to the area to which the Plan relates include:

- All groundwater and surface waters sustaining areas designated as SACs and SPAs – SACs and SPAs are mapped on Figure 4.2;
- The transitional Lee Estuary at Tralee, which is designated a Nutrient Sensitive

CAAS for Fáilte Ireland 26

\_

<sup>&</sup>lt;sup>43</sup> There is a data gap relating to WFD surface water status data. Overall status is currently not assigned and the term "unassigned status" applies in respect of these waterbodies.

- Area (this is to the north east of the area to which the Plan relates);
- Inner Bay (Maharees), Cromane, and Tralee Bay are all identified as Shellfish Areas (these areas are mapped on Figure 4.5).
- Groundwater across the Peninsula is included on the RPA for Groundwater Drinking Water (see Figure 4.5); and
- A number of rivers are included on the RPA for Drinking Water Rivers (see Figure 4.5).

#### 4.9.8 Bathing Waters

For bathing waters, Mandatory and Guide Values are set out for bathing waters in the 2006 EU Bathing Water Directive and transposing Regulations. Mandatory Values are values that must be observed if the bathing area is to be deemed compliant with the Directive. Compliance with Guide Values exceeds guidance with Mandatory Values and can be regarded as quality objectives which bathing sites should endeavour to achieve.

Bathing waters are now classed into four quality categories; 'Excellent', 'Good', 'Sufficient', or 'Poor' with a minimum target of 'Sufficient' required to be achieved for all bathing waters.

The most recent available data from the EPA<sup>44</sup> shows that all bathing waters within the Peninsula reported on are of *Excellent* water quality.

Further to this information on bathing water quality, the Blue Flag award is given to beaches and marinas that have excellent water quality and maintain other standards including effective and appropriate management to ensure the protection of the natural environment and safety standards. The Peninsula bathing locations at Inch, Ventry and Magherabeg were awarded with the Blue Flag in 2019.

#### 4.9.9 Flooding

Certain areas across the Peninsula are at risk from coastal and fluvial flooding.

Historical flooding is documented at Murreagh, An Daingean, Lios Póil, Clóghane and Castlegregory.

<sup>44</sup> EPA Report on *Bathing Water Quality in Ireland 2018* 

Predictive flood risk mapping is available from the Office of Public Works (OPW) for rivers and coastal areas across the Peninsula, with detailed mapping available for the Castlemaine Harbour, An Daingean and Tralee areas.

Strategic Flood Risk Assessment (SFRA) as required by the 'The Planning System and Flood Risk Management Guidelines for Planning Authorities' (OPW and DEHLG, 2009) is relevant to project planning and development and associated environmental assessment and administrative consent of projects.

#### 4.9.10 Existing Problems

Subject to exemptions provided for by Article 4 of the WFD, based on available water data, certain surface and groundwater bodies will need improvement in order to comply with the objectives of the WFD.

There is historic and predictive evidence of elevated levels of flood risk from fluvial and coastal sources at various locations across the Peninsula.

CAAS for Fáilte Ireland 27

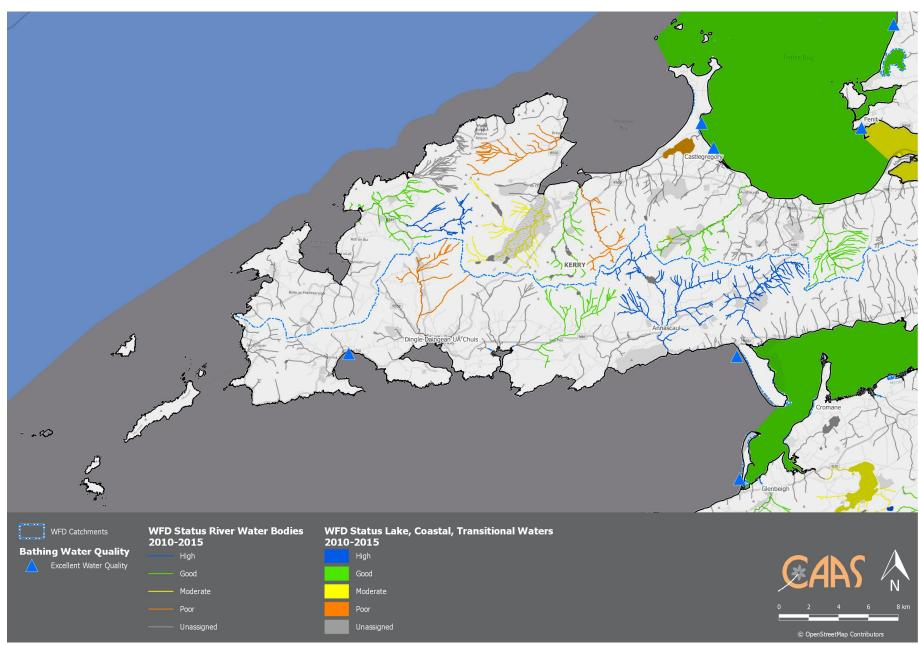


Figure 4.7 Surface Water Status (2010-2015)

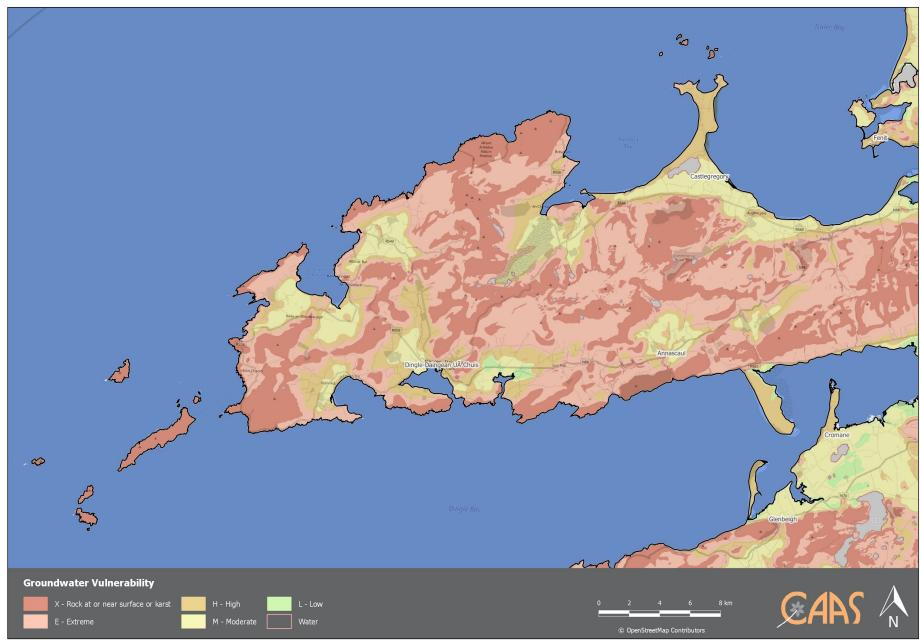


Figure 4.8 Groundwater Vulnerability

# 4.10 Air and Climatic Factors

#### 4.10.1 Climatic Factors

Various provisions relating to climatic factors have been integrated into the Plan, compliance with which will need to be demonstrated by those seeking or maintaining funding from Fáilte Ireland. Such measures include those relating to (for more detail refer to Section 9):

- Walking and cycling; and
- Contribution towards European and national objectives for climate adaptation and mitigation, taking into account a wide range of detailed measures including those relating to resilience.

Interactions with climatic factors are also present with other environmental components including water/flooding (see Section 4.9).

Total emissions of greenhouse gases by humans come from various sectors including transport, agriculture, energy industries, manufacturing combustion, industrial processes, residential developments, commercial services developments, waste management processes and Fluorinated gases equipment (such as refrigeration and fire protection systems).

Ireland's Provisional Greenhouse Gas Emissions 1990-2017 (EPA, 2018) details provisional estimates of greenhouse gas emissions for the period 1990-2017. For 2017, total national greenhouse gas emissions are estimated to be 60.75 million tonnes carbon dioxide equivalent (Mt CO<sub>2</sub>eq). This is 0.9% lower (0.53 Mt CO<sub>2</sub>eq) than emissions in 2016.

The EPA 2018 publication *Ireland's Greenhouse Gas Emission Projections 2017-2035* provides an assessment of Ireland's progress towards achieving its emission reduction targets set down under the EU Effort Sharing Decision (Decision No 406/2009/EC) for the years 2013-2020 and a longer-term assessment based on current projections. Ireland's 2020 target is to achieve a 20% reduction of non-Emission Trading Scheme (non-ETS) sector emissions (i.e. agriculture, transport, the built environment, waste and non-energy intensive industry) on 2005 levels with annual limits set

for each year over the period 2013-2020. Key Insights identified as part of the report's package of documents are that:

- Latest EPA greenhouse gas emissions projections indicate an overall increase in greenhouse gas emissions from most sectors. The projected growth in emissions is largely underpinned by projected strong economic growth and relatively low fuel prices leading to increasing energy demand over the period.
- The positive impact on emissions of existing and planned policies and measures is tempered by the strong economic outlook and associated increase in energy demand.
- Ireland is not projected to meet 2020 emissions reduction targets and is not on the right trajectory to meet longer term EU and national emission reduction commitments.
- Fossil fuels such as coal and peat continue to be key contributors to emissions from the power generation sector and the extent of their use will be a key determinant in influencing future emissions trends from this sector.
- A strong growth in emissions projections from the transport sector is attributed to a rise in fuel consumption particularly for diesel cars and diesel freight up to 2025. A projected accelerated deployment of electric vehicles between 2025 and 2030 does however result in a projected decline in emissions during this period.
- Agriculture emissions are projected to continue to grow steadily over the period. This is based on an updated outlook that sees an increase in animal numbers particularly for the dairy herd.
- The gap between the two scenarios With Existing Measures and With Additional Measures – is narrowing over the period to 2020 indicating that mitigation options in the short-term are largely established.
- These projections do not consider the impact of policies and measures that form part of the recently announced National Development Plan or the full impact of policies and measures included in the National Mitigation Plan. It is anticipated that additional impact will be provided to the EPA by relevant Government Departments and

Agencies and included in the 2019 Emission Projections.

Ireland's National Policy position is to reduce  $CO_2$  emissions in 2050 by 80% on 1990 levels across the Energy Generation, Built Environment and Transport sectors, with a goal of Climate neutrality in the Agriculture and Land-Use sector. The 2016 emissions for all of these sectors are rising, making achievement of long-term goals more difficult.

The Government's 2019 Climate Action Plan reflects the central priority that climate change will have in Ireland's political and administrative systems into the future, setting out governance arrangements including the carbon-proofing of government policies, the establishment of carbon budgets, the strengthening of the Climate Change Advisory Council and providing greater accountability to the Oireachtas.

The National Mitigation Plan (Department of Communications, Climate Action and Environment, 2017), represents an initial step to set Ireland on a pathway to achieve the level of decarbonisation required. It is a whole-of-Government Plan, reflecting in particular the central roles of the key Ministers responsible for the sectors covered by the Plan – Electricity Generation, the Built Environment, Transport and Agriculture, as well as drawing on the perspectives and responsibilities of a range of other Government Departments.

The National Adaptation Framework Department of Communications, Climate Action and Environment, 2018), sets out the national strategy to reduce the vulnerability of the country to the negative effects of climate change and to avail of positive impacts. The National Adaptation Framework outlines a whole of government and society approach to climate adaptation. Under the Framework, a number of Government Departments will be required to prepare sectoral adaptation plans in relation to a priority area that they are responsible for.

The use of alternative fuels, including electricity, forms a significant part of government policy to reduce emissions, including from transport. Greater use of alternative fuels, including renewable energy, has the potential to further contribute towards energy security.

### 4.10.2 Ambient Air Quality

In order to protect human health, vegetation and ecosystems, EU Directives set down air quality standards in Ireland and the other Member States for a wide variety of pollutants. These pollutants are generated through fuel combustion, in space heating, traffic, electricity generation and industry and, in sufficient amounts, could affect the well-being of the areas inhabitants. The EU Directives include details regarding how ambient air quality should be monitored, assessed and managed.

The principles to this European approach are set out in the Ambient Air Quality and Cleaner Air for Europe (CAFE) Directive (2008/50/EC) (which replaces the earlier Air Quality Framework Directive 1996 and the first, second and third *Daughter Directives*; the fourth *Daughter Directive* will be included in CAFE at a later stage).

In order to comply with the directives mentioned above, the EPA measures the levels of a number of atmospheric pollutants. For the purposes of monitoring in Ireland, four zones are defined in the Air Quality Standards Regulations 2002 (SI No. 271 of 2002).

The EPA's (2018) *Air Quality in Ireland 2017* identifies that:

- No levels above the EU limit value were recorded at any of the ambient air quality network monitoring sites in Ireland in 2017;
- The tighter World Health Organisation (WHO) guideline values were exceeded at a number of monitoring sites for particulate matter (PM<sub>10</sub> and PM<sub>2.5</sub>), ozone and NO<sub>2</sub>; and
- 2017 dioxin survey shows that concentrations of dioxins and similar pollutants remain at a consistently low level in the Irish environment.

In order to apply with European Directives relating to air quality, the EPA manages the National Ambient Air Quality Network and measures the levels of a number of atmospheric pollutants at locations across the country. The current<sup>45</sup> air quality in the Rural West Air Quality Region is identified by the EPA as being *good*.

CAAS for Fáilte Ireland 31

\_

<sup>45 13/06/2019 (</sup>http://www.epa.ie/air/quality/)

#### 4.10.3 Noise

Noise is unwanted sound. The Noise Directive - Directive 2002/49/EC relating to the assessment and management of environmental noise - is part of an EU strategy setting out to reduce the number of people affected by noise in the longer term and to provide a framework for developing existing EU policy on noise reduction from source. The Directive requires competent authorities in Member States to:

- Draw up strategic noise maps for major roads, railways, airports and agglomerations, using harmonised noise indicators and use these maps to assess the number of people which may be impacted upon as a result of excessive noise levels;
- Draw up action plans to reduce noise where necessary and maintain environmental noise quality where it is good; and,
- Inform and consult the public about noise exposure, its effects, and the measures considered to address noise.

In compliance with the Directive and transposing Environmental Noise Regulations (SI No. 140 of 2006), Noise Action Plans have been prepared for each local authority area within the country. These action plans address the agglomeration of Dublin and major roads, railways and airports. The Action Plans include noise mapping and are required to include measures to manage noise issues and effects, including noise reduction if necessary.

# 4.10.4 Existing Problems

The Climate Change Advisory Council's Annual Review 2018 has identified that Ireland will miss 2020 and 2030 emissions reduction targets unless urgent action that leads to tangible and substantial reductions in greenhouse gas emissions is taken. The Plan will, in combination with various plans and programmes, contribute towards reducing/limiting increases in greenhouse gas emissions and moving in the direction of these targets.

#### 4.11 Material Assets

#### 4.11.1 Water Services

#### 4.11.1.1 Waste Water

The EPA's 2018 report '*Urban Waste Water Treatment in 2017*' identified that:

- Waste water treatment at 28 of Ireland's 179 large urban areas did not meet relevant standards and improvements are needed at 148 urban areas;
- Raw sewage is released into the environment from 38 urban areas; and
- Significant capital investment to upgrade deficient waste water treatment systems is required to comply with EU standards, improve water quality, and prevent pollution of rivers, lakes and bathing water and to protect shellfish and pearl mussel habitats.

Based on the EPA's assessment of monitoring information provided by Irish Water and the enforcement activities carried out by the EPA, this report identifies urban areas with the most important environmental issues that must be addressed.

Waste Water Treatment Plants serving the area to which the Plan relates are not currently listed as priority areas, where improvements are required to resolve urgent environmental issues.

There are four urban areas in County Kerry listed currently as priority areas (Abbeydorney, Castleisland, Kilgarvan and Tralee), where improvements are required to resolve urgent environmental issues.

Settlements and rural areas across the Peninsula are served by a combined sewer network, including septic tanks and sewerage treatment schemes serving agglomerations under 500 P.E. (including Cloghane, Feohanagh, Murreagh, Ballyferriter, Ventry, Cloghane and Anascaul).

The most recent EPA's report on Waste Water Discharge Licence Audit for Dingle Waste Water Treatment Plant (Licence No. D0185-01) shows that facility's operation and environmental

performance are satisfactory and in compliance with the discharge licence limit values<sup>46</sup>.

Since 2015, Irish Water, working in partnership with Kerry County Council, has upgraded the waste water treatment plants in Ballylongford, Tarbert, Kilgarvan and Ardfert. Significant improvements have also been made at Dingle, Cahersiveen, Killarney and Tralee, with further improvements also planned for Tralee and Kenmare. Capacity improvements will help to support new development in these areas, including tourism related development.

#### **4.11.1.2 Water Supply**

Drinking water supply in the area to which the Plan relates is provided by domestic water wells and private/public water supply schemes (including the Dingle Public Water Supply).

Under Section 58 of the Environmental Protection Agency Act 1992, the EPA is required to collect and verify monitoring results for all water supplies in Ireland covered by the European Communities (Drinking Water) Regulations, 2000. The EPA publishes their results in annual reports that are supported by Remedial Action Lists (RALs). The RAL identifies water supplies that are not in compliance with the Regulations mentioned above.

The most recent EPA Remedial Action List (Q2 of 2019) does not list the Dingle Public Water Supply as being in need of improvement.

# 4.11.2 Public Assets and Infrastructure

Settlements across the Peninsula include Dingle Town, Stradbally, Inch, Murreagh, Ballydavid, Ventry and Castlegregory. Dingle is the largest settlement on the Peninsula and is designated a District Centre by the Kerry County Development Plan (district centres are large settlements that provide a range of services to the towns, villages and rural areas in their catchments).

Dingle Peninsula is served by rail, bus and regional and strategic roads, linking the Peninsula with Tralee-Killarney Hub. The Peninsula is also served by the Port at Dingle Town and Kerry International Airport (KIA) at Farranfore. The port and harbour have many

<sup>46</sup>EPA (2018) Waste Water Discharge License Audit Report (http://www.epa.ie/licences/lic\_eDMS/090151b2806c9934\_pdf)

functions including fishing, marine leisure and tourism.

Public assets and infrastructure that have the potential to be impacted upon by the development of tourism related infrastructure, if unmitigated, include resources such as public open spaces, parks and recreational areas; buildings services; public and infrastructure (electricity, aas, telecommunications, water supply, waste water infrastructure etc.). These resources are generally located within the immediate outskirts of urban/suburban areas.

Various provisions relating to material assets have been integrated into the Plan, compliance with which will need to be demonstrated by those seeking or maintaining funding from Fáilte Ireland. Such measures include those relating to Critical Infrastructure and the Mitigation of Traffic (for more detail refer to Section 9).

### 4.11.3 Waste Management

Waste management across the Peninsula is guided by the Southern Region Waste Management Plan 2015-2021. The Southern Waste Region comprises the 10 local authority areas of Carlow, Clare, Cork County, Cork City, Limerick City and County, Kerry, Kilkenny, Tipperary, Waterford City and County and Wexford. The Plan provides a framework for the prevention and management of waste in a sustainable manner.

# 4.11.4 Existing Problems

The provisions of the Plan will contribute towards protection of the environment with regard to impacts arising from material assets.

The provisions of infrastructure and supporting services for development, particularly water and waste water services, is critical.

2018 saw long dry spells, which Met Éireann compared to 1976 when similar drought conditions were experienced across the country. The prolonged hot weather during the summer caused a huge increase in water usage across the country. As demand for water rose to critical levels, Irish Water's supplies were put under severe stress as more water was being

CAAS for Fáilte Ireland 33

-

used than could be produced. Public Water Supply Schemes on the Dingle Peninsula were also under pressure during this extended period of dry weather. As a result, measures were taken to reduce consumption to help replenishing water supplies and to minimise the impact on communities and businesses in County Kerry<sup>47</sup>.

Irish Water is currently preparing a National Water Resources Plan (NWRP) to address issues with the supply and demand for drinking water in Ireland over the short, medium and long term. Measures have been integrated into the VEDP that will ensure that those receiving funding from Fáilte Ireland will not direct additional tourists towards specific locations in instances where significant problems with critical infrastructure have been identified (for more detail refer to Section 9).

### 4.12 Cultural Heritage

# 4.12.1 Archaeological Heritage

Archaeology is the study of past societies through the material remains left by those societies and the evidence of their environment. Archaeological sites and monuments vary greatly in form and date; examples include earthworks of different types and periods, (e.g. early historic ringforts and prehistoric burial mounds), megalithic tombs from the Prehistoric period, medieval buildinas, urban archaeological deposits and underwater features.

The European Convention on Protection of the Archaeological Heritage known as the Valletta Convention of 1992. This was ratified by Ireland in 1997 and requires that appropriate consideration be given to archaeological issues at all stages of the planning and development process.

Archaeological heritage is protected under the National Monuments Acts (1930-2004), Natural Cultural Institutions Act 1997 and the Planning Acts.

The Record of Monuments and Places (RMP) is an inventory, put on a statutory basis by amendment to the National Monuments Act 1994, of sites and areas of archaeological

<sup>47</sup> Information from Irish Water's website www.water.ie

significance, numbered and mapped. It is available from the National Monuments Service and at archaeology.ie.

The term 'monument' includes all man-made structures of whatever form or date except buildings habitually used for ecclesiastical purposes. All monuments in existence before 1700 A.D. are automatically considered to be historic monuments within the meaning of the Acts. Monuments of architectural and historical interest also come within the scope of the Acts. Monuments include: any artificial or partly artificial building, structure or erection or group of such buildings, structures or erections; any cave, stone or other natural product, whether or not forming part of the ground, that has been artificially carved, sculptured or worked upon or which (where it does not form part of the place where it is) appears to have been purposely put or arranged in position; any, or any part of any, prehistoric or ancient tomb, grave or burial deposit, or, ritual, industrial or habitation site; and any place comprising the remains or traces of any such building, structure or erection, any such cave, stone or natural product or any such tomb, grave, burial deposit or ritual, industrial or habitation site, situated on land or in the territorial waters of the State', but excludes 'any building or part of any building, that is habitually used for ecclesiastical purposes' (National Monuments Acts 1930-2004).

A recorded monument is a monument included in the list and marked on the map, which comprises the RMP set out county by county under Section 12 of the National Monuments (Amendment) Act, 1994 by the Archaeological Survey of Ireland. The definition includes Zones of Archaeological Potential in towns and all other monuments of archaeological interest, which have so far been identified.

The archaeology of the Dingle Peninsula includes 44 National Monuments of which 36 are in state ownership, 2 are in state guardianship and 6 are subject to preservation orders<sup>48</sup>. These monuments are mapped on Figure 4.9.

The archaeology of the Peninsula is dominated by early ecclesiastical sites and secular sites of the Early Medieval Period, such as clocháns and ringforts. Particularly high densities of Recorded Monuments occur in the townlands of Fahan,

<sup>&</sup>lt;sup>48</sup> Kerry County Development Plan 2015-2021, Chapter 11: Built and Cultural Heritage

Glanfahan, Coumeenoole North and Coumeenoole South.

The Loch a'Dúin Valley near Cloghane contains the most remarkable series of monuments from the Bronze Age. The Dingle Peninsula has the largest collection of Ogham stones in the country, the earliest form of Irish writing, used as landmarks, or linked in with land ownership. One of the finest ogham stones is located in Dun Chaoin, overlooking the Blasket Islands, on the summit of Dún Mór.

There are number of monastic sites across the Peninsula with a variety of remains such as oratories, cross slabs, holy wells, beehive huts, shrines, burials, sun dials, and enclosing features. Some have been excavated, such as Reasc, near Ballyferriter; others, like Oileáin tSeanaigh off the coast of Castlegregory, remain practically untouched since they were deserted in the 12<sup>th</sup> century.

The UNESCO World Heritage Site of Sceilg Mhichíl is an example of an early religious settlement deliberately sited on a pyramidal rock in the ocean. Sceilg Mhichíl is also designated a National Monument in State ownership.

Underwater Archaeology Unit was established within the National Monuments Service to manage and protect Ireland's underwater cultural heritage, including the quantification of the underwater resource and assessing development impacts in order to manage and protect this aspect of Ireland's heritage. The Shipwreck Inventory is principally a desktop survey with information gathered from a broad range of cartographic, archaeological and historical sources, both documentary and pictorial. An inventory of wrecks covering the coastal waters off County Dublin was published in 2008. Wrecks over 100 years old and archaeological objects found underwater are protected under the National Monuments (Amendment) Acts 1987 and 1994. Significant wrecks less than 100 years old can be designated by Underwater Heritage Order on account of their historical, archaeological or artistic importance. Such Orders can also be used to designate areas of seabed or land covered by water to more clearly define and

<sup>49</sup> Curtilage is normally taken to be the parcel of ground immediately associated with the Protected Structure, or in use for the purposes of the structure. Protection extends to the buildings and land lying within the curtilage. While the curtilage sometimes coincides with the present property boundary, it can originally have included lands, features or

protect wreck sites and archaeological objects. Under the legislation all diving on known protected wreck sites or with the intention of searching for underwater cultural heritage is subject to licensing requirements.

There are a number of historically recorded shipwrecking events located in vicinity of the Dingle Peninsula.

Therefore, coastal waters, tidal estuaries and rivers within and surrounding the area to which the Plan relates, may contain many features and finds associated with maritime/riverine heritage such as shipwrecks, piers, quay walls, fords, stepping stones and associated archaeological objects and features.

# 4.12.2 Architectural Heritage

The term architectural heritage is defined in the Architectural Heritage (National Inventory) and Historic Monuments Act 1999 as meaning all: structures and buildings together with their settings and attendant grounds, fixtures and fittings; groups of structures and buildings; and, sites which are of technical, historical, archaeological, artistic, cultural, scientific, social, or technical interest.

Records of Protected Structures are legislated for under Section 12 and Section 51 of the Planning and Development Act 2000 as amended. Protected structures are defined in the Planning and Development Act 2000 as amended as structures, or parts of structures that are of special interest from an architectural, historical, archaeological, artistic, cultural, scientific, social or technical point of view.

In relation to a protected structure or proposed protected structure, the following are encompassed:

- The interior of the structure;
- The land lying within the curtilage<sup>49</sup> of the structure;
- Any other structures lying within that curtilage and their interiors; and,

even buildings now in separate ownership, e.g. the lodge of a former country house, or the garden features located in land subsequently sold off. Such lands are described as being attendant grounds, and the protection extends to them just as if they were still within the curtilage of the Protected Structure.

 All fixtures and features that form part of the interior or exterior of any structure or structures referred to in subparagraph (i) or (iii).

Protected structures designated across the Peninsula are mapped on Figure 4.9. Clusters of these are concentrated within already developed villages, urban and suburban areas such as district town of Daingean Uí Chúis or smaller settlements of Annascaul, Baile an Fheirtéaraigh and Ceann Trá.

In addition to Protected Structures, the Planning and Development Act, 2000 provides the legislative basis for the protection of Architectural Conservation Areas (ACAs). An ACA is a place, area or group of structures or townscape that is of special architectural, historical, archaeological, artistic, cultural, scientific, social or technical interest or value, or contributes to the appreciation of protected structures, whose character it is an objective to preserve in a development plan. The ACA designation requires that planning permission must be obtained before significant works can be carried out to the exterior of a structure in the ACA that might alter the character of the structure or the ACA.

There are three ACAs designated on the Peninsula, one at Dingle, covering non-contiguous parts of the town centre and two in the rural townlands in Ardamore and Kildurrihy.

### 4.12.3 Existing Problems

The context of archaeological and architectural heritage has changed over time however no existing conflicts with legislative objectives governing archaeological and architectural heritage have been identified.

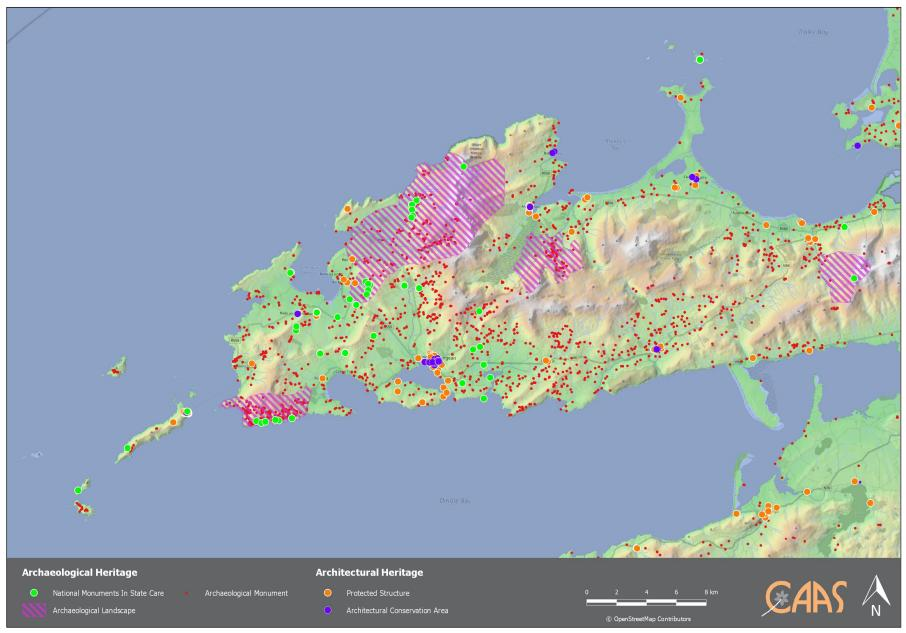


Figure 4.9 Archaeological and Architectural Heritage

# 4.13 Landscape

### 4.13.1 Topography

The Peninsula comprises an area of varied landscape/seascape with rivers, lakes, pastures and mountains, stretching into the Atlantic Ocean on Ireland's south-west coast. The Peninsula is dominated by the range of mountains that forms its spine, running from the Slieve Mish range to Mount Brandon, Ireland's second highest peak. The coastline consists of steep sea cliffs, broken by sandy beaches, with two large sand spits at Inch in the south and the Maharees in the north. The Blasket Islands lie to the west of the Peninsula.

# 4.13.2 Landscape Character Assessment

The area to which the Plan relates is identified as being situated within seven Landscape Character Areas as listed below:

- LCA 31: Mount Eagle and Blasket Islands:
- LCA 30: Ventry and Dingle Harbours;
- LCA 32: Smerwick Harbour and Brandon Highlands;
- LCA 28: Brandon Bay;
- LCA 29: Gartinny Valley;
- LCA 27: Tralee Bay and North Slieve Mish Mountains; and
- LCA 33: Owenascaul Valley.

There are four archaeological landscapes designated within/partially within these Landscape Character Areas as mapped on Figure 4.9 and listed below:

- Mount Brandon;
- Lough Adoon/Kilmore/Ballyhoneen;
- Caherconree/Beheenagh/ Curracullenagh; and
- Coumeenoole North and South/ Fahan/Glanfahan.

The townlands of Glanfahan, Fahan, Coumeenoole North and South, west of Ventry provide an example of an extensive Early Medieval, secular landscape. The townlands of Ballynahow, Ballinknockane, Ballynavenooragh, Ballybrack and Ballinloghig provide an example of an extensive and nationally important, ecclesiastical and secular Early Medieval landscape that owes its outstanding

preservation to its location in an upland area of marginal lands.

Homesteads and settlements, field boundaries and field patterns, buildings and monuments, demesnes, planted woodlands, cut bogs, roads, quarries, mines and factories all attest to the imprint of people on the landscape and give distinctive character to different places across the Peninsula.

# 4.13.3 Protected Views and Prospects

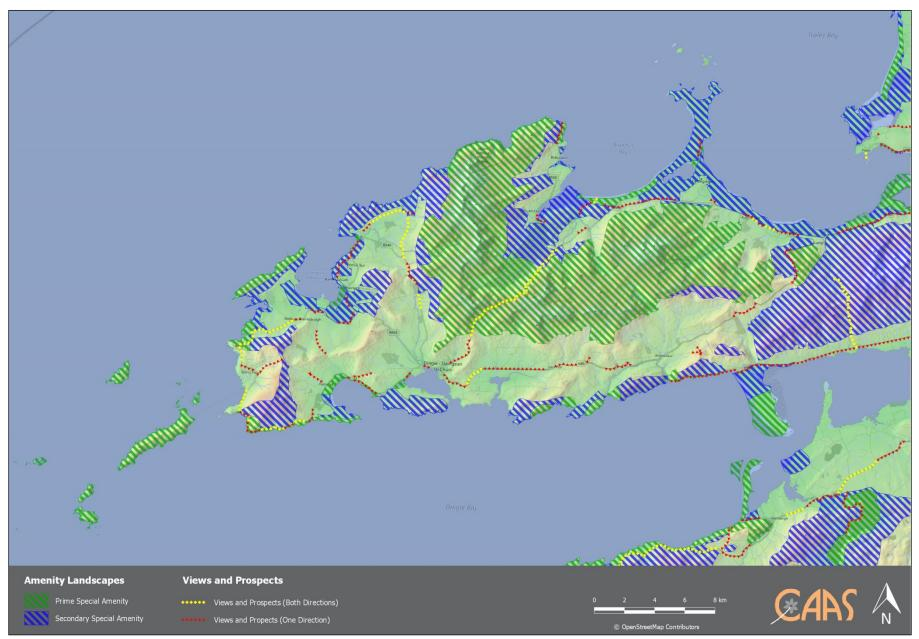
The Dingle Peninsula contains many sites, areas and vantage points from which views over areas of great natural beauty, local landmarks, historic landscapes, may be obtained. In addition to scenic views, the County also contains important prospects i.e. prominent landscapes or areas of special amenity value or special interest that are visible from the surrounding area.

The following landscape designations provided for by the Kerry County Development Plan are considered when assessing planning applications and are mapped on Figure 4.10:

- Prime Special Amenity Area;
- Secondary Special Amenity Area; and
- Views and Prospects.

# 4.13.4 Existing Environmental Problems

The legislative objectives governing landscape and visual appearance were not identified as being conflicted with.



**Figure 4.10 Landscape Designations** 

# **Section 5** Strategic Environmental Objectives

Strategic Environmental Objectives (SEOs) are methodological measures developed from policies that generally govern environmental protection objectives established at international, Community or Member State level e.g. the environmental protection objectives of various European Directives that have been transposed into Irish law and that are required to be implemented.

The SEOs are set out under a range of topics and are used as standards against which the provisions of the Plan and the alternatives are evaluated in order to help identify which provisions would be likely to result in significant environmental effects and where such effects would be likely to occur, if - in the case of adverse effects - unmitigated.

The SEOs are linked to indicators that can facilitate monitoring the environmental effects of the Plan as well identifying targets that the Plan can help work towards.

All SEOs, indicators and targets are provided on Table 5.1 overleaf.

Further detail on legislation, plans and programmes are provided under Section 2 (and associated Appendix II "Relationship with Legislation and Other Plans and Programmes") and Section 4.

**Table 5.1 Strategic Environmental Objectives, Indicators and Targets** 

Environmental Component	Strategic Environmental Objectives	Indicators	Targets
Biodiversity, Flora and Fauna	B1: To contribute towards compliance with the Habitats and Birds Directives with regard to the protection of European Sites and Annexed habitats and species <sup>50</sup>	B1: Conservation status of habitats and species as assessed under Article 17 of the Habitats Directive	B1: Maintenance of favourable conservation status for all habitats and species protected under National and International legislation to be unaffected by implementation of the Plan <sup>51</sup>
	B2: To contribute towards compliance with Article 10 of the Habitats Directive with regard to the management of features of the landscape which - by virtue of their linear and continuous structure or their function act as stepping stones (designated or not) - are of major importance for wild fauna and flora and essential for the migration, dispersal and genetic exchange of wild species	B2: Percentage loss of functional connectivity without remediation resulting from Plan	B2: No significant ecological networks or parts thereof which provide functional connectivity to be lost without remediation resulting from the Plan
	B3: To contribute towards avoidance of significant impacts on relevant habitats, species, environmental features or other sustaining resources in designated sites including Wildlife Sites <sup>52</sup> and to ensure compliance with the Wildlife Acts 1976-2010 with regard to the protection of species listed on Schedule 5 of the principal Act	B3i: Number of significant impacts on relevant habitats, species, environmental features or other sustaining resources in designated sites including Wildlife Sites resulting from the Plan  B3ii: Number of significant impacts on the protection of listed species	B3i: Avoid significant impacts on relevant habitats, species, environmental features or other sustaining resources in designated sites including Wildlife Sites resulting from the Plan  B3ii: No significant impacts on the protection of listed species resulting from the Plan
Population and Human Health	PHH1: To contribute towards the protection of populations and human health from exposure to incompatible landuses	PHH1: Occurrence (any) of a spatially concentrated deterioration in human health arising from environmental factors resulting from the Plan, as identified by the Health Service Executive and Environmental Protection Agency	PHH1: No spatial concentrations of health problems arising from environmental factors as a result the Plan
Soil	S1: To minimise land take and loss to extent of soil resource	S1: Artificial surfaces land cover extent	S1: Contribute towards the target of the National Planning Framework's SEA (2018) to "Maintain built surface cover nationally to below the EU average of 4%."
Water	W1: To contribute towards the maintenance and improvement, where possible, of the quality and status of surface waters	W1i: Classification of Overall Status (comprised of ecological and chemical status) under the European Communities Environmental Objectives (Surface Waters) Regulations 2009 (SI No. 272 of 2009) W1ii: Mandatory and Guide values as set by the EU Bathing Water Directive and transposing Bathing	W1i: No deterioration in the status of any surface water or adverse effect upon the ability of any surface water to achieve 'good status' as a result of the Plan  W1ii: No deterioration in the value of bathing waters or adverse effect upon the ability of
		Water Quality Regulations (SI No. 79 of 2008)	any bathing water to achieve Mandatory values and, where possible, Guide values as a result of the Plan

 $<sup>^{50}</sup>$  'Annexed habitats and species' refer to those listed under Annex I, II & IV of the EU Habitats Directive and Annex I of the EU Birds Directive.

-

Except as provided for in Article 6(4) of the Habitats Directive, viz. There must be: (a) No alternative solution available; (b) Imperative reasons of overriding public interest for the programme to proceed; and (c) Adequate compensatory measures in place.
 The definition of a 'wildlife site' provided by the Planning and Development Act 2000, as amended, includes Natural Heritage

<sup>&</sup>lt;sup>32</sup> The definition of a 'wildlife site' provided by the Planning and Development Act 2000, as amended, includes Natural Heritage Areas (NHAs) and proposed NHAs.

Environmental	Strategic Environmental	Indicators	Targets
Component	W2: To contribute towards maintaining and improving, where possible, the chemical and quantitative status of groundwaters	W2: Interactions with Groundwater Quality Standards and Threshold Values under Directive 2006/118/EC resulting from development adhering to the Plan	W2: Not to affect the ability of groundwaters to comply with Groundwater Quality Standards and Threshold Values under Directive 2006/118/EC, subject to exemptions provided for by Article 4 of the WFD
	W3: To contribute towards compliance with the provisions of the Flood Risk Management Guidelines	W3: Compliance of relevant lower tier assessments and decision making with the Flood Risk Management Guidelines	W3: For lower tier assessments and decision making to comply with the Flood Risk Management Guidelines
Air and Climatic Factors	AC1: To contribute towards climate adaptation and mitigation	AC1: Demonstration of compliance with provisions relating to climate adaptation and mitigation have been integrated into the Plan.	C1: To maximise the amount of measures relating to climate adaptation and mitigation being implemented
Material Assets	M1: For development to be served with adequate and appropriate critical infrastructure with sufficient capacity (drinking water, waste water, waste and transport) that does not present a danger to human health  M2: To contribute towards the protection of public assets and infrastructure, including that relating to recreation and	M1: Number of instances whereby additional tourists are directed by beneficiaries of funding towards areas in the Plan area where adequate and appropriate critical infrastructure with sufficient capacity is unavailable  M2: Number of significant adverse effects on the use of or access to public assets and infrastructure	M1: No instances whereby additional tourists are directed by beneficiaries of funding towards areas in the Plan area where adequate and appropriate critical infrastructure with sufficient capacity that does not present a danger to human health are unavailable  M2: No significant adverse effects on the use of or access to public assets and infrastructure
	leisure, transport, utilities and marine areas and fisheries  M3: To reduce waste volumes, minimise waste to landfill and increase recycling and reuse	M3: Preparation and implementation of construction and environmental management plans	M3: For construction and environmental management plans to be prepared and implemented for relevant projects
Cultural Heritage	CH1: To contribute towards the protection of archaeological heritage including entries to the Record of Monuments and Places and/or their context	CH1: Percentage of entries to the Record of Monuments and Places protected from significant adverse effects arising from the Plan	CH1: No unauthorised adverse effects on archaeological heritage resulting from implementation of the Plan
	CH2: To contribute towards the protection of architectural heritage including entries to the Records of Protected Structures and Architectural Conservation Areas and their context	CH2: Percentage of entries to the Records of Protected Structures and Architectural Conservation Areas and their context protected from significant adverse effects arising from the Plan	CH2: No unauthorised adverse effects on architectural heritage resulting from implementation of the Plan
Landscape	L1: To avoid conflicts with the appropriate protection of statutory designations relating to the landscape, including those included in the land use plans of Kerry County Council	L1: Number of unmitigated conflicts with the appropriate protection of statutory designations relating to the landscape, including those included in the land use plans of Kerry County Council	L1: No unmitigated conflicts with the appropriate protection of statutory designations relating to the landscape, including those included in the land use plans of Kerry County Council

# **Section 6** Description of Alternatives

#### 6.1 Introduction

As per the requirements of the SEA Directive, this SEA considers reasonable alternatives, which are capable of being implemented for Plan, taking into account the objectives and the geographical scope of the Plan.

# **6.2** Current Situation (Alternative 1: Business as Usual)

With respect to reputation and volume, the Dingle Peninsula is high-performing destination. In tourism terms however, the area suffers from being seen as:

- Highly seasonal;
- High volume, low-value;
- Dominated by a mature area within the destination (hot spots Dingle Town) juxtaposed with emerging destinations across the destinations not benefiting from tourism to the same level; and
- Functioning as a microcosm of the island of Ireland with 30% of the landmass holding 70% of the traffic.

The potential socio-economic benefits of tourism are not currently being realised and it is widely regarded that tourism on the Dingle Peninsula is at a crossroads. The volume of tourists is the cause of intense pressure on the local culture, community and environment, compromising the experience itself.

There is also concern that the nature of tourism demand and tourist behaviour is resulting in a suboptimal economy with a lower than acceptable level of tourist spending and retained economic impact in the community.

Despite the association of high volumes of visitor traffic to the Dingle Peninsula, it is key pockets of the destination that experience this level of visitor pressure while surrounding areas continue to have capacity for development.

This current situation presents **Alternative 1 (Business as Usual)** to be considered by the SEA. Numbers of visitors would continue to increase under this scenario – consistent with the development of tourism over many decades. The most popular locations on the Peninsula would see the largest increases in visitors, which would occur during the peak season.

# 6.3 Prepare a Plan (Alternatives 2A and 2B: Prepare a Plan)

The challenges posed by the current situation (see Section 6.2) establish a potential need for a plan that seeks to better manage tourism on the Peninsula; facilitating, promoting, supporting and coordinating stakeholders (including local authorities, other government agencies, tourism operators, communities and visitors) in their activities in a way that is consistent with existing and emerging plans that have been subject to environmental assessment. Such a plan would not provide consent, establish a framework for granting consent or contribute towards a framework for granting consent (such frameworks fall under the remit of other public authorities). Any projects would continue to be required to comply, as relevant, with the various provisions of documents that form the statutory decision-making and consent-granting framework.

Features of such a Plan (in combination with the wider and extensive policy and wider and extensive policy and planning framework planning framework) would include:

- Addressing issues of seasonality and regionality while realising increased socio-economic benefits:
- Creating new and improve existing visitor experiences, and communicate cohesive and unified stories to the visitor;
- Motivating international tourists to visit and stay in the local communities across the Peninsula and increasing the economic dividend generated by international visitors to the area;
- Supporting the ongoing tourism development of the Dingle Peninsula, evolving from visitor attraction to a year-round tourism destination; and
- Simulating increased dispersion of visitors across the Dingle Peninsula throughout the year.

Under Alternative 2 there are two separate alternatives:

# Alternative 2A: A Plan with Additional Requirements for Environmental Protection and Management

Fáilte Ireland provides funding sustainable tourism projects including land use and infrastructural development and land use activities. In order to achieve funding (including promotion) for land use or infrastructural development or land use activities from Fáilte Ireland, **Alternative 2A** would require Fáilte Ireland's stakeholders to demonstrate compliance with measures relating to sustainable development, environmental protection and environmental management contained within the following Fáilte Ireland published documents:

- Wild Atlantic Way Operational Programme Appendix 5 "Site Maintenance Guidelines" and other relevant measures from the Fáilte Ireland visitor and habitat management guidelines series (and any subsequent replacements); and
- Wild Atlantic Way Operational Programme Appendix 6 "Environmental Management for Local Authorities and Others" (and any subsequent replacements).

In order to be realised, projects included in the Plan (in a similar way to other projects from any other sector) would have to demonstrate compliance, as relevant, with various provisions of legislation, policies, plans and programmes that form the statutory decision-making and consent-granting framework, of which the Plan is not part and does not contribute towards.

Further environmental requirements would be integrated into the Plan under Alternative 2A, relating to infrastructure capacity, visitor management and green infrastructure and ecosystem services.

# Alternative 2B: A Plan without Additional Requirements for Environmental Protection and Management

Alternative 2B would not include the requirements for environmental protection and management described under Alternative 2A. Projects would continue to be required to comply, as relevant, with the various provisions of documents that form the statutory decision-making and consent-granting framework.

# **Section 7** Evaluation of Alternatives

#### 7.1 Introduction

This section provides a comparative evaluation of the environmental effects of implementing the alternatives that are detailed under Section 6. This determination sought to understand whether each alternative was likely to improve, conflict with or have a neutral interaction with environmental components.

# 7.2 Methodology

The relevant aspects of the current state of the environment (see Section 4) and the Strategic Environmental Objectives (see Section 5 and Table 7.1) are used in the evaluation of alternatives.

The alternatives are evaluated using compatibility criteria (see Table 7.2 below) in order to determine how they would be likely to affect the status of the SEOs. The SEOs and the alternatives are arrayed against each other to identify which interactions - if any - would cause effects on specific components of the environment. Where the appraisal identifies a likely conflict with the status of an SEO the relevant SEO code is entered into the conflict column - e.g. B1 which stands for the SEO likely to be affected - in this instance 'To contribute towards compliance with the Habitats and Birds Directives with regard to the protection of European Sites and Annexed habitats and species<sup>53</sup>'.

The interactions identified are reflective of likely significant environmental effects<sup>54</sup>.

The degree to which effects can be fully determined at this level of decision-making is limited, as the Plan will be implemented alongside planning and project development and associated environmental assessments and administrative consent of projects. Nonetheless, a comparative evaluation of the various alternatives can be provided.

CAAS for Fáilte Ireland 45

5

<sup>&</sup>lt;sup>53</sup> 'Annexed habitats and species' refer to those listed under Annex I, II & IV of the EU Habitats Directive and Annex I of the EU Birds Directive.

<sup>&</sup>lt;sup>54</sup> These effects include secondary, cumulative, synergistic, short, medium and long-term permanent and temporary, positive and negative effects.

Table 7.1 Strategic Environmental Objectives<sup>55</sup>

Component Biodiversity, Flora and Fauna B2	To contribute towards compliance with the Habitats and Birds Directives with regard to the protection of European Sites and Annexed habitats and species <sup>56</sup> To contribute towards compliance with Article 10 of the Habitats Directive with regard to the management of features of the landscape which - by virtue of their linear and continuous	
Flora and Fauna	protection of European Sites and Annexed habitats and species <sup>56</sup> To contribute towards compliance with Article 10 of the Habitats Directive with regard to the	
	To contribute towards compliance with Article 10 of the Habitats Directive with regard to the	
B2		
	management of features of the landscape which - by virtue of their linear and continuous	
	structure or their function act as stepping stones (designated or not) - are of major	
	importance for wild fauna and flora and essential for the migration, dispersal and genetic	
	exchange of wild species	
В3	To contribute towards avoidance of significant impacts on relevant habitats, species,	
	environmental features or other sustaining resources in designated sites including Wildlife	
	Sites <sup>57</sup> and to ensure compliance with the Wildlife Acts 1976-2010 with regard to the	
	protection of species listed on Schedule 5 of the principal Act	
Population and PHH		
Human Health	incompatible landuses	
Soil S1	To minimise land take and loss to extent of soil resource	
Water W1	To contribute towards the maintenance and improvement, where possible, of the quality and	
	status of surface waters	
W2	To contribute towards maintaining and improving, where possible, the chemical and	
	quantitative status of groundwaters	
W3	To contribute towards compliance with the provisions of the Flood Risk Management	
	Guidelines	
Air and Climatic AC1	To contribute towards climate adaptation and mitigation	
Factors		
Material Assets M1	For development to be served with adequate and appropriate critical infrastructure with	
	sufficient capacity (drinking water, waste water, waste and transport) that does not present	
	a danger to human health	
M2	To contribute towards the protection of public assets and infrastructure, including that	
	relating to recreation and leisure, transport, utilities and marine areas and fisheries	
M3	To reduce waste volumes, minimise waste to landfill and increase recycling and reuse	
Cultural CH1	To contribute towards the protection of archaeological heritage including entries to the	
Heritage	Record of Monuments and Places and/or their context	
CH2	To contribute towards the protection of architectural heritage including entries to the Records	
	of Protected Structures and Architectural Conservation Areas and their context	
Landscape L1	To avoid conflicts with the appropriate protection of statutory designations relating to the	
	landscape, including those included in the land use plans of Kerry County Council	

#### Table 7.2 Criteria for appraising the effect of Alternatives on SEOs

Likely to <u>Improve</u> status of SEOs		Potential Conflict with status of SEOs - likely to be mitigated by complying with other measures included within the Plan		Probable <b>Conflict</b> with status of SEOs- unlikely to	
to the <b>Greatest</b> degree	to a Moderate degree	to a <b>Lesser</b> degree	to a <u>Moderate</u> degree	to a <u><b>Greater</b></u> degree	be fully mitigated

 <sup>55</sup> See Section 5 for a description of Strategic Environmental Objectives.
 56 'Annexed habitats and species' refer to those listed under Annex I, II & IV of the EU Habitats Directive and Annex I of the EU Birds Directive.

<sup>&</sup>lt;sup>57</sup> The definition of a 'wildlife site' provided by the Planning and Development Act 2000, as amended, includes Natural Heritage Areas (NHAs) and proposed NHAs.

#### 7.3 Cumulative Effects

Cumulative effects are one of the types of effects that have been considered by the assessment of the alternatives. Cumulative effects can be described as the addition of many small impacts to create one larger, more significant, impact.

There are two types of potential cumulative effects that have been considered, namely:

- Potential intra-Plan cumulative effects these arise from the interactions between different types of potential environmental effects resulting from a plan, programme, etc. Where there are elevated levels of environmental sensitivities (such as those identified under Section 4), future development could result in environmental conflicts and lead to a deterioration in environmental integrity. The interrelationships between environmental components that help determine these potential effects are identified on Table 8.4 in Section 8 e.g. interrelationships between: human health and water quality; human health and air quality; human health and flood risk; and ecology and water quality.
- Potential *inter-Plan* cumulative effects these arise when the effects of the implementation of one plan occur in combination with those of other plans, programmes, developments, etc.

In considering the relationship with legislation and other plans and programmes it is important to note that the Plan will form part of a wider and extensive policy and planning framework that covers sectors including tourism, agriculture, forestry, fisheries, energy, industry, transport, waste management, water management, telecommunications and land use planning (see Section 2, 4 and 5 and Appendix II) for a range of sectors at a range of levels (e.g. National, Regional, County and Local). Legislation, plans and programmes from these other sectors also take into account demands from both residents and tourists when considering infrastructure and service needs. These plans, in turn, are also subject to their own SEA and AA requirements and include their own requirements relating to environmental protection and management. In this way, the environment is protected in a holistic manner so that the interactions of other uses and their associated plans and programmes are taken into account. Where they exist, the SEA recognises the existence of other environmental assessments with a view to avoid duplication of assessment, in compliance with the SEA Directive.

The National Planning Framework (NPF) sets out Ireland's planning policy direction for the next 22 years. The NPF is to be implemented through Regional Spatial and Economic Strategies (RSESs) and lower tier Development Plans and Local Area Plans. The RSES for the Southern Region (Dingle is located within the Southern Region) sets out objectives relating tourism development, that have been subject to environmental assessment, including those relating to: enhancing provision of tourism and leisure amenity; promoting tourism activity; developing a road network and public transport services, facilitating improved visitor access and longer dwell times; developing walking and cycling trails, opening greater accessibility to the marine and countryside environment by sustainable modes; and facilitating appropriate tourism development, including that relating to greenways, blueways and peatlands. When adopted, the RSES will inform the review of existing, assessed Development Plans and Local Area Plans, which already include various provisions relating to land use, tourism and infrastructure. Such reviews will also be subject to environmental assessments.

Implementation of the Plan shall be consistent with and conform with the NPF, RSES and lower-tier land use plans, including provisions relating to sustainable development, environmental protection and environmental management that have been integrated into these documents including through SEA and AA processes. In order to be realised, projects included in the Plan (in a similar way to other projects from any other sector) will have to comply, as relevant, with various legislation, policies, plans and programmes (including requirements for lower-tier Appropriate Assessment, Environmental Impact Assessment and other licencing requirements as appropriate) that form the statutory decision-making and consent-granting framework, of which the Plan is not part and does not contribute towards. These provisions are in addition to those that have been integrated into the Plan that will contribute towards sustainable development, environmental protection and environmental management (see Section 9).

Effects<sup>58</sup> that may arise as a result of implementing the Plan, in combination with the existing statutory planning/decision-making and consent-granting framework, have been mitigated to the extent that the only residual adverse effects likely to occur as a result of implementation of the Plan are those that are identified under Table 8.3.

Cumulative effects that have been considered include those resulting from the Plan in-combination with the following:

- Land use policy, plans and programmes (e.g. the National Planning Framework, the Regional Spatial and Economic Strategy, Development Plans and Local Area Plans);
- Water services, waste management, transport and energy infrastructure plans (e.g. Irish Water's Water Services Strategic Plan and associated Capital Investment Plan, Regional Waste Management Plans, Transportation Policies and Strategies, Grid25 and associated Implementation Programme) and the Local Economic and Community Plans; and
- Environmental protection and management plans (e.g. River Basin Management Plans, National Mitigation Plan, National Adaptation Framework, and Flood Risk Management Plans).

Potential cumulative effects include the following arising from the alternatives in combination with the plans etc. detailed above (note that potential adverse cumulative effects will be mitigated by provisions that have been integrated into the Plan - see Section 9):

- Contribution towards sustainable development, environmental protection and environmental management – various provisions for which are provided for in the aforementioned plans (Alternatives 1, 2A and 2B).
- Need for and use of services, infrastructure and other development (to service development, including tourism), including those related to water services, transport, access or accommodation, that are planned for and consented through the statutory framework and associated potential adverse environmental effects on various environmental components including biodiversity and flora and fauna, the status of waters, human health, soil, emissions, cultural heritage and landscape (Alternatives 1, 2A and 2B).
- Contribution towards climate adaptation and mitigation through measures such as those relating to walking and cycling, charging infrastructure, flood risk management and resilience (**Alternatives 1, 2A and 2B**).
- Contribution towards travel related greenhouse gas and other emissions to air as a result of increases in tourist numbers (**Alternatives 1, 2A and 2B**).
- Helps to minimise likelihood of exceeding capacity in material assets as a result of not directing
  additional tourists towards specific locations in instances where significant problems with critical
  infrastructure (drinking water, waste water, waste and transport) have been identified
  (Alternative 2A). This would positively impact upon the protection and management of
  environmental components such as human health, water, soil, air and climatic factors.
- Contribution towards the protection and management of biodiversity and flora and fauna (in designated sites, including European Sites and Wildlife Sites, and Annexed habitats and species, listed species, ecological connectivity and non-designated habitats) through visitor management strategies, as relevant and appropriate (**Alternative 2A**).
- In combination with plans and programmes from all sectors potential adverse effects on all environmental components arising from all development in greenfield and brownfield areas (e.g. infrastructural, residential, accommodation, economic, forestry, agricultural etc.). The type of these effects are consistent with those described on Table 7.3. These plans and programmes from other sectors undergo SEA and comply with environmental legislation while projects are subject to EIA and AA, as relevant (Alternatives 1, 2A and 2B).

CAAS for Fáilte Ireland 48

<sup>&</sup>lt;sup>58</sup> Effects include in-combination effects – those arising from services and infrastructure (to service development, including tourism) that are planned for and consented through the statutory framework including the NPF, RSES and lower-tier land use plans. Examples may include developments/operation of developments relating to water services, transport, access or accommodation. Mitigation includes that which has been integrated into the Plan – please refer to Section 9 of this report.

### 7.4 Detailed Consideration of Alternatives

Table 7.3 below describes effects common to all Alternatives (1, 2A and 2B).

**Table 7.3 Effects Common to All Alternatives** 

Environmental Component		tives, in combination with the existing statutory
	Significant Positive Effect, likely to	g and consent-granting framework <sup>59</sup> Potential Significant Adverse Effect, if
	occur	unmitigated
Biodiversity and flora and fauna	<ul> <li>Contribution towards the protection and management of biodiversity and flora and fauna (in designated sites, including European Sites and Wildlife Sites, and Annexed habitats and species, listed species, ecological connectivity and non-designated habitats)</li> <li>Contribution towards the maintenance of existing green infrastructure and its ecosystem services.</li> <li>Contribution towards protection of biodiversity and flora and fauna as</li> </ul>	Arising from both construction and operation of tourism related development/activities:  • Loss of/damage to biodiversity in designated sites (including European Sites and Wildlife Sites) and Annexed habitats and species, listed species, ecological connectivity and non-designated habitats; and disturbance to biodiversity and flora and fauna;  • Habitat loss, fragmentation and deterioration, including patch size and edge effects; and  • Disturbance (e.g. due to noise and lighting along transport corridors) and displacement of protected species such as birds and bats.
Population and human health	a result of contributing towards the protection of environmental vectors, air, water and soil.  Contribution towards the protection of human health.  Contribution towards the protection amenity usage and access.  Contribution towards the sustainable growth of tourism and associated sustenance and growth of communities in Dingle.	<ul> <li>Potential interactions if effects upon environmental vectors such as water are not mitigated.</li> <li>Potential interactions if additional tourists are directed towards specific locations in instances where significant problems with critical infrastructure (drinking water, waste water, waste and transport) have been identified.</li> </ul>
Soil	<ul> <li>Contribution towards minimising land-take and loss of extent of soil resource.</li> <li>Contribution towards the protection of the environment from contamination.</li> <li>Contributes towards protection of designated sites of geological heritage.</li> </ul>	<ul> <li>Adverse impacts upon the hydrogeological and ecological function of the soil resource.</li> <li>Adverse effects on designated geological heritage sites.</li> <li>Potential for increase in coastal /river bank erosion.</li> </ul>
Water	<ul> <li>Contribution towards the protection of water resources (including the status of surface and groundwaters), bathing water quality and water based designations.</li> <li>Contribution towards flood risk management and appropriate drainage.</li> </ul>	<ul> <li>Adverse impacts upon the status of water bodies and entries to the WFD Register of Protected Areas (ecological and human value), arising from changes in quality, flow and/or morphology.</li> <li>Increase in flood risk.</li> </ul>
Air and climatic factors	Contribution towards climate adaptation and mitigation.	<ul> <li>Potential conflict, in combination with plans and programmes from all sectors including transport and land use planning, between increases in visitors (which is likely to result in an increase in greenhouse gas emissions and other emissions to air, including from aviation, with associated interactions with climatic factors) and local, national and European objectives to reduce carbon emissions.</li> <li>Potential conflicts between transport movements, including car movements, and air quality.</li> </ul>

<sup>&</sup>lt;sup>59</sup> Effects include in-combination effects – those arising from services, infrastructure and other development (to service development, including tourism) that are planned for and consented through the statutory framework including the NPF, RSES and lower-tier land use plans. Examples may include developments/operation of developments relating to water services, transport, access or accommodation. Effects would be to varying degrees – refer to Table 7.4 for comparative evaluation.

CAAS for Fáilte Ireland 49

\_

Environmental Component	Environmental Effects from all Alternatives, in combination with the existing statutory planning/decision-making and consent-granting framework					
	Significant Positive Effect, likely to occur	Potential Significant Adverse Effect, if unmitigated				
Material Assets	<ul> <li>Contributes towards protection and allows for continued use of public assets and infrastructure.</li> <li>Contribution towards compliance with national and regional water services and waste management policies.</li> </ul>	<ul> <li>Increased number of visitors have the potential to increase traffic levels.</li> <li>The need to provide adequate and appropriate water services (it is the function of Irish Water to provide for such needs).</li> <li>Increases in waste levels and residual wastes from visitors and construction of developments.</li> <li>Potential impacts upon public assets and infrastructure.</li> </ul>				
Cultural Heritage	<ul> <li>Contribution towards the long-term protection of archaeological and architectural heritage.</li> </ul>	<ul> <li>Potential effects on designated and unknown archaeological heritage.</li> <li>Potential effects on architectural heritage.</li> </ul>				
Landscape	Contribution towards the protection of landscape designations.	<ul> <li>Occurrence of adverse visual impacts, especially in marine, island and ridge areas where, and conflicts with the appropriate protection of statutory designations relating to the landscape.</li> <li>Changes in the appearance of the landscape.</li> </ul>				

#### Alternative 1: Business as Usual

Sustainable development, environmental management and environmental protection under Alternative 1 is provided through the existing statutory planning and consent framework. These measures would contribute towards positive effects on the protection and management of all environmental components (see Table 7.3).

Tourism related development would continue to be planned for and consented through the existing statutory planning and consent framework. Potential adverse effects (see Table 7.3) would continue be mitigated through that process.

In the absence of a Plan, there would continue to be an increase in tourist numbers – consistent with the development of tourism over many decades. The most popular locations on the Peninsula would see the largest increases in visitors, which would occur during the peak season. This would give rise to greater concentration of tourists during peak seasons and in the most popular locations thereby increasing potential environmental effects on all components and peak load additions on various infrastructure in particular locations/at particular times.

Contributions towards in an increase in travel related greenhouse gas and other emissions to air, including from aviation, would not occur as a result a Plan that seeks to lengthen dwell time and grow visitor numbers however increases in tourist numbers would occur. Similarly, the positive mitigatory effects as a result of provisions of a Plan, such as those relating to sustainable mobility, traffic management and compliance with climate adaptation and management plans/strategies would not be provided for.

There would be one layer of mitigation under Alternative, through the existing statutory planning and consent framework.

# Alternative 2A: A Plan with Additional Requirements for Environmental Protection and Management

In addition to the measures relating to sustainable development, environmental protection, environmental management (and associated effects - see Table 7.3), which are provided under all alternatives, and measures relating to seasonality and regionality, provided for by this alternative and Alternative 2B, this alternative would provide additional requirements for environmental protection and management, including those taken from the Wild Atlantic Way Operational Programme and those relating to infrastructure capacity, visitor management and green infrastructure and ecosystem services. In order to be realised, projects included in the Plan (in a similar way to other projects from any other sector) would have to demonstrate compliance, as relevant, with various provisions of legislation, policies, plans and programmes that form the statutory decision-making and consent-granting framework, of which the Plan is not part and does not contribute towards.

Tourism related development would continue to be planned for and consented through the existing statutory planning and consent framework. Potential adverse effects (see Table 7.3) would continue be mitigated through that process.

Although a Plan would help to improve the seasonal and geographic spread of visitors, a Plan's objective would be to increase the number of visitors to the Peninsula. Although this would be likely to happen without a Plan, a Plan would have the potential to increase numbers of tourists – and associated potential adverse effects – to a greater degree than would be the case if there was no Plan. This would be likely to contribute towards in an increase in travel related greenhouse gas and other emissions to air, including from aviation. These increases will be mitigated by provisions that have been integrated into the Plan, including those relating to sustainable mobility and compliance with the Climate Action Plan 2019, the National Climate Change Adaptation Framework (2018 and any subsequent versions) and the National Mitigation Plan (2017 and any subsequent versions).

A Plan would also help to promote new experiences – including those relating to land use activities and developments. These would also have the potential to increase adverse effects. Notwithstanding this, there would be three layers of mitigation, through:

- The existing statutory planning and consent framework;
- Visitor management strategies; and
- Additional environmental requirements for environmental protection and management, under this alternative.

# Alternative 2B: A Plan without Additional Requirements for Environmental Protection and Management

In addition to the measures relating to sustainable development, environmental management and environmental protection (and associated effects - see Table 7.3), which are provided under all alternatives, this Alternative (2B) would provide measures to improve seasonality and regionality – Alternative 2A would provide this also. Seasonality and regionality provide a greater spread of tourists throughout the year and across the Peninsula thereby reducing potential environmental effects and peak load additions on various infrastructure in particular locations/at particular times.

Tourism related development would continue to be planned for and consented through the existing statutory planning and consent framework. Potential adverse effects (see Table 7.3) would continue be mitigated through that process.

Although a Plan would help to improve the seasonal and geographic spread of visitors, a Plan's objective would be to increase the number of visitors to the Peninsula. Although this would be likely to happen without a Plan, a Plan would have the potential to increase numbers of tourists — and associated potential adverse effects — to a greater degree than would be the case if there was no Plan.

This would be likely to contribute towards in an increase in travel related greenhouse gas and other emissions to air, including from aviation. These increases would be mitigated by the wider planning framework.

A Plan would also help to promote new experiences – including those relating to land use activities and developments. These would also have the potential to increase adverse effects. Notwithstanding this, there would be one layer of mitigation, through the existing statutory planning and consent framework.

### 7.5 Selected Alternative for the Plan

Taking into account the environmental effects detailed above and the challenges and opportunities present for tourism across the Peninsula, Fáilte Ireland have proceeded with Alternative 2A "A Plan with Additional Requirements for Environmental Protection and Management". A comparative assessment of all three alternatives against SEOs is provided on Table 7.4 overleaf.

	Likely t	to <b>Improve</b> status of SEOs	;	Potential Conflict with status of SEOs - likely to be mitigather the Pla		Probable Conflict
	to the <b>Greatest</b> degree	to a <b>Moderate</b> degree	to a <u>Lesser</u> degree	to a Moderate degree	to a <b>Greater</b> degree	with status of SEOs- unlikely to be fully mitigated
Alternative 1: Business as Usual			B1 B2 B3 PHH1 S1 W1 W2 W3 AC1 M1 M2 M3 CH1 CH2 L1 Sustainable development, environmental management and environmental protection is provided through the existing statutory planning and consent framework. These measures would contribute towards positive effects on the protection and management of all environmental components (see Table 7.3).		B1 B2 B3 PHH1 S1 W1 W2 W3 AC1 M1 M2 M3 CH1 CH2 L1 Tourism related development would continue to be planned for and consented through the existing statutory planning and consent framework. Potential adverse effects (see Table 7.3) would continue be mitigated through that process.  B1 B2 B3 PHH1 S1 W1 W2 W3 AC1 M1 M2 M3 CH1 CH2 L1 In the absence of a Plan, there would likely to be a continuing increase in tourist numbers — consistent with the development of tourism over many decades. The most popular locations on the Peninsula would be likely to see the largest increases in visitors, which would be likely to occur during the peak season. This would be likely to give rise to greater concentration of tourists during peak seasons and in the most popular locations thereby increasing potential environmental effects on all components and peak load additions on various infrastructure in particular locations/at particular times.	mugateu
Alternative 2A: A Plan with Additional Requirements for Environmental Protection and Management	B1 B2 B3 PHH1 S1 W1 W2 W3 AC1 M1 M2 M3 CH1 CH2 L1 In addition to the measures relating to sustainable development, environmental protection, environmental management (and associated effects - see Table 7.3) and measures relating to seasonality, regionality and visitor management strategies, provided for by this alternative and Alternative 2B, this Alternative (2A) would provide additional requirements for environmental protection and management.			B1 B2 B3 PHH1 S1 W1 W2 W3 AC1 M1 M2 M3 CH1 CH2 L1  Tourism related development would continue to be planned for and consented through the existing statutory planning and consent framework. Potential adverse effects (see Table 7.3) would continue be mitigated through that process.  B1 B2 B3 PHH1 S1 W1 W2 W3 AC1 M1 M2 M3 CH1 CH2 L1  Although a Plan would help to improve the seasonal and geographic spread of visitors, a Plan's objective would be to increase the number of visitors to the Peninsula. Although this would be likely to happen without a Plan, a Plan would have the potential to increase numbers of tourists – and associated potential adverse effects – to a greater degree. A Plan would also help to promote new experiences – including those relating to land use activities and developments. These would also have the potential to increase adverse effects.  Notwithstanding these issues, there would be three layers of mitigation, through:  • The existing statutory planning and consent framework;  • Visitor management strategies; and  • Additional environmental requirements for environmental protection and management, under this alternative.		

SEA Environmental Report for the Dingle Peninsula Visitor Experience Development Plan

		SEA CHVIIOH	nental Report for ti	<u>ne Dingle Peninsula Visitor Expe</u> i		
	Likely	to <u>Improve</u> status of SEOs		<u>Potential Conflict</u> with status of S	EOs - likely to be mitigated by complying with other measures included within the Plan	Probable Conflict
	to the <b>Greatest</b> degree	to a <b>Moderate</b> degree	to a <u>Lesser</u> degree	to a <b>Moderate</b> degree	to a <u>Greater</u> degree	with status of SEOs- unlikely to be fully mitigated
Alternative 2B: A Plan without Additional Requirements for Environmental Protection and Management		B1 B2 B3 PHH1 S1 W1 W2 W3 AC1 M1 M2 M3 CH1 CH2 L1 In addition to the measures relating to sustainable development, environmental management and environmental protection (and associated effects - see Table 7.3), this alternative would provide measures relating to seasonality and regionality – such measures would also be provided for by Alternative 2A.			B1 B2 B3 PHH1 S1 W1 W2 W3 AC1 M1 M2 M3 CH1 CH2 L1  Tourism related development would continue to be planned for and consented through the existing statutory planning and consent framework. Potential adverse effects (see Table 7.3) would continue be mitigated through that process.  B1 B2 B3 PHH1 S1 W1 W2 W3 AC1 M1 M2 M3 CH1 CH2 L1  Although a Plan would help to improve the seasonal and geographic spread of visitors, a Plan's objective would be to increase the number of visitors to the Peninsula. Although this would be likely to happen without a Plan, a Plan would have the potential to increase numbers of tourists — and associated potential adverse effects — to a greater degree.  A Plan would also help to promote new experiences — including those relating to land use activities and developments. These would also have the potential to increase adverse effects.  Notwithstanding this, there would be two layers of mitigation, through:  • The existing statutory planning and consent framework; and  • Visitor management strategies.	

# **Section 8 Evaluation of Plan Provisions**

#### 8.1 Introduction

The relevant aspects of the current state of the environment (see Section 4) and the Strategic Environmental Objectives (see Section 5 and Table 8.1) are used in the assessment of the Plan.

The provisions are evaluated using compatibility criteria (see Table 8.2) in order to determine how they would be likely to affect the status of the SEOs. The SEOs and the Plan provisions are arrayed against each other to identify which interactions - if any - would cause effects on specific components of the environment. Where the appraisal identifies a likely conflict with the status of an SEO the relevant SEO code is entered into the conflict column - e.g. B1 which stands for the SEO likely to be affected - in this instance 'To contribute towards compliance with the Habitats and Birds Directives with regard to the protection of European Sites and Annexed habitats and species<sup>60</sup>'.

The interactions identified are reflective of likely significant environmental effects<sup>61</sup>:

- Interactions that would be likely to improve the status of a particular SEO would be likely to result in a significant positive effect on the environmental component to which the SEO relates.
- Interactions that would potentially conflict with the status of an SEO and would be likely to be mitigated would be likely to result in potential significant negative effects however these effects will be mitigated by measures which have been integrated into the Plan (see Section 9).
- Interactions that would probably conflict with the status of an SEO and would be unlikely to be
  mitigated would be likely to result in a significant negative effect on the environmental
  component to which the SEO relates.

The degree to which effects can be fully determined at this level of decision-making is limited, as the Plan will be implemented alongside planning and project development and associated environmental assessments and administrative consent of projects. More detailed environmental measures may emanate from such assessments, further facilitating the mitigation of adverse effects.

CAAS for Fáilte Ireland 54

-

 $<sup>^{60}</sup>$  'Annexed habitats and species' refer to those listed under Annex I, II & IV of the EU Habitats Directive and Annex I of the EU Birds Directive.

<sup>&</sup>lt;sup>61</sup> These effects include secondary, cumulative, synergistic, short, medium and long-term permanent and temporary, positive and negative effects.

### **Table 8.1 Strategic Environmental Objectives**

Environmental	Code	Strategic Environmental Objectives	
Component			
Biodiversity,	B1	To contribute towards compliance with the Habitats and Birds Directives with regard to the	
Flora and Fauna		protection of European Sites and Annexed habitats and species <sup>62</sup>	
	B2	To contribute towards compliance with Article 10 of the Habitats Directive with regard to the	
		management of features of the landscape which - by virtue of their linear and continuous	
		structure or their function act as stepping stones (designated or not) - are of major	
		importance for wild fauna and flora and essential for the migration, dispersal and genetic	
		exchange of wild species	
	В3	To contribute towards avoidance of significant impacts on relevant habitats, species,	
		environmental features or other sustaining resources in designated sites including Wildlife	
		Sites <sup>63</sup> and to ensure compliance with the Wildlife Acts 1976-2010 with regard to the	
Population and	PHH1	protection of species listed on Schedule 5 of the principal Act  To contribute towards the protection of populations and human health from exposur	
Human Health	PHHI	incompatible landuses	
Soil	S1	To minimise land take and loss to extent of soil resource	
Water	W1	To contribute towards the maintenance and improvement, where possible, of the quality and	
		status of surface waters	
	W2	To contribute towards maintaining and improving, where possible, the chemical and	
		quantitative status of groundwaters	
	W3	To contribute towards compliance with the provisions of the Flood Risk Management	
		Guidelines	
Air and Climatic	AC1	To contribute towards climate adaptation and mitigation	
Factors			
Material Assets	M1	For development to be served with adequate and appropriate critical infrastructure with	
		sufficient capacity (drinking water, waste water, waste and transport) that does not present	
	142	a danger to human health	
	M2	To contribute towards the protection of public assets and infrastructure, including that	
	М3	relating to recreation and leisure, transport, utilities and marine areas and fisheries  To reduce waste volumes, minimise waste to landfill and increase recycling and reuse	
Cultural	CH1 To contribute towards the protection of archaeological heritage including entries to the		
Heritage	CIII	Record of Monuments and Places and/or their context	
	CH2	To contribute towards the protection of architectural heritage including entries to the Records	
	J	of Protected Structures and Architectural Conservation Areas and their context	
Landscape	L1	To avoid conflicts with the appropriate protection of statutory designations relating to the	
		landscape, including those included in the land use plans of Kerry County Council	

### Table 8.2 Criteria for appraising the effect of Plan provisions on SEOs

Potential <b>Conflict</b> with status of SEOs- likely to be mitigated		No Likely interaction with status of SEOs
or case and, as as amagasas	be mitigated	

CAAS for Fáilte Ireland 55

<sup>&</sup>lt;sup>62</sup> 'Annexed habitats and species' refer to those listed under Annex I, II & IV of the EU Habitats Directive and Annex I of the EU Birds Directive.

<sup>&</sup>lt;sup>63</sup> The definition of a 'wildlife site' provided by the Planning and Development Act 2000, as amended, includes Natural Heritage Areas (NHAs) and proposed NHAs.

# 8.2 Overall Findings

The overall findings of the SEA are that:

#### The Plan contributes towards Compliance with Environmental Legislation and Guidelines

Fáilte Ireland are integrating all recommendations arising from the SEA and AA processes into the Plan (see Section 9 of this report), facilitating compliance of the Plan with various European and National legislation and Guidelines relating to the sustainable development, environmental protection and environmental management.

Implementation of the Plan will contribute towards efforts to achieve a number of the 17 Sustainable Development Goals<sup>64</sup> of the 2030 Agenda for Sustainable Development, which were adopted by world leaders in 2015 at a United Nations Summit and came into force in 2016.

#### • The Plan provides for Environmental Protection and Management

Fáilte Ireland provides funding for sustainable tourism projects that emerge as part of specific, competitive, themed and time-bound grant schemes or as part of wider strategic partnerships. These include projects relating to land use, infrastructural development and land use activities and attractions. Reference made to such projects included in the Plan does not guarantee funding. While funding is provided to certain projects, Fáilte Ireland is not the developer.

In order to achieve funding (including promotion) for land use or infrastructural development or land use activities from Fáilte Ireland, Fáilte Ireland's stakeholders shall be required to demonstrate compliance<sup>65</sup> with measures relating to sustainable development, environmental protection and environmental management contained within the following Fáilte Ireland published documents:

- Wild Atlantic Way Operational Programme Appendix 5 "Site Maintenance Guidelines" and other relevant measures from the Fáilte Ireland visitor and habitat management guidelines series (and any subsequent replacements); and
- Wild Atlantic Way Operational Programme Appendix 6 "Environmental Management for Local Authorities and Others" (and any subsequent replacements).

In order to be realised, projects included in the Plan (in a similar way to other projects from any other sector) will have to comply, as relevant, with various provisions of legislation, policies, plans and programmes that form the statutory decision-making and consent-granting framework, of which the Plan is not part and does not contribute towards. Such legislation, policies, plans and programmes include:

- Requirements for lower-tier environmental assessment, including EIA and AA;
- The Kerry County Development Plan, including various provisions relating to sustainable development, environmental protection and environmental management; and
- The Climate Action Plan 2019, the National Climate Change Adaptation Framework (2018 and any subsequent versions) and the National Mitigation Plan (2017 and any subsequent versions).

CAAS for Fáilte Ireland 56

\_

<sup>&</sup>lt;sup>64</sup> Including: Goal 3 Ensure healthy lives and promote well-being for all at all ages; Goal 6 Ensure availability and sustainable management of water and sanitation for all; Goal 7 Ensure access to affordable, reliable, sustainable and modern energy for all.; Goal 8 Promote sustained, inclusive and sustainable economic growth, full and productive employment and decent work for all; Goal 9 Build resilient infrastructure, promote inclusive and sustainable industrialization and foster innovation; Goal 11 Make cities and human settlements inclusive, safe, resilient and sustainable; Goal 12 Ensure sustainable consumption and production patterns; Goal 13 Take urgent action to combat climate change and its impacts; Goal 15 Protect, restore and promote sustainable use of terrestrial ecosystems, sustainably manage forests, combat desertification, and halt and reverse land degradation and halt biodiversity loss.

<sup>&</sup>lt;sup>65</sup> Demonstration of compliance may be supported by monitoring undertaken by the beneficiary.

Further requirements have been integrated into the Plan under the headings of "Infrastructure Capacity", "Visitor Management" and "Green Infrastructure and Ecosystem Services" - see Section 1.1 of this Environmental Report.

#### The Plan is likely to contribute towards, in combination with other governmental policies, plans etc., an increase in greenhouse gas emissions - although such increases will be mitigated

The Plan seeks to lengthen dwell time and grow visitor numbers to the Dingle Peninsula and would, in combination with other governmental policies, plans etc., be likely to contribute towards in an increase in travel related greenhouse gas and other emissions to air, including from aviation. These increases will be mitigated by provisions that have been integrated into the Plan, including those relating to sustainable mobility and compliance with the Climate Action Plan 2019, the National Climate Change Adaptation Framework (2018 and any subsequent versions) and the National Mitigation Plan (2017 and any subsequent versions).

Furthermore, as identified in the Climate Action Plan (Government of Ireland, 2019):

"Since 2012, greenhouse gas emissions associated with flights operating in the European Economic Area (EEA), including domestic flights as well as those to and from third countries, are covered by the EU ETS66. Airlines are required to monitor, report and verify their emissions, and to surrender allowances against those emissions. Airlines receive tradable allowances covering a certain level of emissions from their flights per year and must purchase allowances to cover any shortfall between their allocated sum of free emissions allowances and their actual emissions, as reported annually.

To support the planned development of a global Carbon Offsetting and Reduction Scheme for International Aviation (CORSIA) by the International Civil Aviation Organisation (ICAO), the EU agreed in 2014 to limit the scope of aviation in the EU ETS to flights within the EEA. CORSIA will come into effect in 2021 and aims to stabilise global aviation emissions at 2020 levels by requiring airlines to offset any emissions growth after 2020 by purchasing eligible emission units generated by projects that reduce emissions in other sectors. As Ireland is a member of ICAO, Irish aircraft operators will have to offset any emissions growth after 2020 by purchasing eligible emission units, i.e. pay full carbon price."

### The Plan is Consistent with the existing Statutory Decision-Making and Consent-**Granting Framework**

Implementing the Plan will involve Failte Ireland helping to facilitate, promote, support and coordinate stakeholders (including local authorities, other government agencies, tourism operators, stakeholders and visitors) in their activities in a way that is consistent with existing and emerging plans that have been subject to environmental assessment. The Plan does not provide consent, establish a framework for granting consent or contribute towards a framework for granting consent.

The Plan is situated alongside a hierarchy of statutory documents setting out public policy for, among other things, land use development, tourism, infrastructure, sustainable development, environmental protection and environmental management. These other existing policies, plans etc. have been subject to their own environmental assessment processes, as relevant, and form the decision-making and consent-granting framework.

The National Planning Framework (NPF) sets out Ireland's planning policy direction for the next 22 years. The NPF is to be implemented through Regional Spatial and Economic Strategies (RSESs) and lower tier Development Plans and Local Area Plans. The RSES for the Southern Region (that includes the area to which the Plan relates) sets out objectives relating tourism development, that have been subject to environmental assessment, including those relating to: enhancing provision of tourism and leisure amenity; promoting tourism activity; developing a road network and public transport services, facilitating improved visitor access and longer dwell

<sup>&</sup>lt;sup>66</sup> Emissions Trading Scheme (ETS)

times; developing walking and cycling trails, opening greater accessibility to the marine and countryside environment by sustainable modes; and facilitating appropriate tourism development, including that relating to greenways, blueways and peatlands. When adopted, the RSES will inform the review of existing, assessed lower-tier Development Plans and Local Area Plans, which already include various provisions relating to land use, tourism and infrastructure. Such reviews will also be subject to environmental assessments.

Implementation of the Plan shall be consistent with and conform with the NPF, RSES and lower-tier land use plans, including provisions relating to sustainable development, environmental protection and environmental management that have been integrated into these documents, including through SEA and AA processes. In order to be realised, projects included in the VEDP (in a similar way to other projects from any other sector) will have to comply, as relevant, with various legislation, policies, plans and programmes (including requirements for lower-tier Appropriate Assessment, Environmental Impact Assessment and other licencing requirements as appropriate) that form the statutory decision-making and consent-granting framework, of which the Plan is not part and does not contribute towards.

#### • Potentially Significant Adverse Effects to be mitigated

Potentially significant adverse environmental effects arising from the Plan, in combination with the existing statutory decision-making and consent-granting framework, are detailed on Table 8.3. These effects will be mitigated by the various provisions that have been integrated into the Plan including those that have arisen through the SEA and AA processes (see Section 9).

Table 8.3 details the various types of environmental effects likely to arise with respect to the Plan (as developed from the selected alternatives – see Section 7) as a direct result of activities under the Plan and in combination with the existing statutory decision-making and consent-granting framework. By complying with appropriate mitigation measures - including those that have been integrated into the Plan - potentially significant adverse environmental effects which could arise as a result of implementing the Plan would be likely to be avoided, reduced or offset.

**Table 8.3 Overall Findings – Environmental Effects arising from Plan Provisions** 

Environmental Component	Environmental Effects, in combination with	n the existing statutory planning/decision-mak	king and consent-granting framework <sup>67</sup>	SEO Codes
	Significant Positive Effect, likely to occur	Potential Significant Adverse Effect, if unmitigated	Residual Adverse Non-Significant Effects	
Biodiversity and flora and fauna	<ul> <li>Contribution towards the protection and management of biodiversity and flora and fauna (in designated sites, including European Sites and Wildlife Sites, and Annexed habitats and species, listed species, ecological connectivity and non-designated habitats) including through:         <ul> <li>Visitor management strategies; and</li> <li>VEDP requirements for environmental protection and management.</li> </ul> </li> <li>Contributes towards the maintenance of existing green infrastructure and its ecosystem services.</li> <li>Contribution towards protection of biodiversity and flora and fauna as a result of contributing towards the protection of environmental vectors, air, water and soil.</li> </ul>	Arising from both construction and operation of tourism related development/activities:  Loss of/damage to biodiversity in designated sites (including European Sites and Wildlife Sites) and Annexed habitats and species, listed species, ecological connectivity and non-designated habitats; and disturbance to biodiversity and flora and fauna; Habitat loss, fragmentation and deterioration, including patch size and edge effects; and Disturbance (e.g. due to noise and lighting along transport corridors) and displacement of protected species such as birds and bats.	<ul> <li>Loss of an extent of non-protected habitats and species arising from the replacement of seminatural land covers with artificial surfaces arising from projects consented through the statutory planning/consent-granting framework.</li> <li>Losses or damage to ecology (these would be: in compliance with relevant legislation; and mitigated as projects would demonstrate compliance with various environmental protection and management measures)</li> </ul>	B1 B2 B3
Population and human health	<ul> <li>Contribution towards the protection of human health including through VEDP requirements for environmental protection and management.</li> <li>Contribution towards the protection of human health as a result of not directing additional tourists towards specific locations in instances where significant problems with critical infrastructure (drinking water, waste water, waste and transport) have been identified.</li> <li>Contribution towards the protection amenity usage and access.</li> <li>Contribution towards the sustainable growth of tourism and associated sustenance and growth of communities in Dingle.</li> </ul>	Potential interactions if effects upon environmental vectors such as water are not mitigated.  Potential interactions if additional tourists are directed towards specific locations in instances where significant problems with critical infrastructure (drinking water, waste water, waste and transport) have been identified.	Potential interactions with residual effects on environmental vectors. This has been mitigated by provisions that have been integrated into the Plan, including those relating to sustainable development, environmental protection and environmental management.	PHH1

<sup>&</sup>lt;sup>67</sup> Effects include in-combination effects – those arising from services, infrastructure and other development (to service development, including tourism) that are planned for and consented through the statutory framework including the NPF, RSES and lower-tier land use plans. Examples may include developments/operation of developments relating to water services, transport, access or accommodation. Mitigation includes that which has been integrated into the Plan – please refer to Section 9 of this report.

Environmental Component	Environmental Effects, in combination with	the existing statutory planning/decision-mak	king and consent-granting framework <sup>67</sup>	SEO Codes
	Significant Positive Effect, likely to occur	Potential Significant Adverse Effect, if unmitigated	Residual Adverse Non-Significant Effects	Coucs
Soil	<ul> <li>Various provisions (e.g. relating to maintaining the wildness of areas that have not yet been developed) help to minimise land-take and loss of extent of soil resource.</li> <li>Contribution towards the protection of the environment from contamination.</li> <li>Contributes towards protection of designated sites of geological heritage.</li> </ul>	<ul> <li>Adverse impacts upon the hydrogeological and ecological function of the soil resource.</li> <li>Adverse effects on designated geological heritage sites.</li> <li>Potential for increase in coastal /river bank erosion.</li> </ul>	<ul> <li>Loss of an extent of soil function arising from the replacement of semi-natural land covers with artificial surfaces and from sea level rise/coastal erosion.</li> </ul>	S1
Water	<ul> <li>Contribution towards the protection of water resources (including the status of surface and groundwaters), bathing water quality and water based designations including through integrating requirements for environmental protection and management into the Plan.</li> <li>Contribution towards flood risk management and appropriate drainage.</li> </ul>	<ul> <li>Adverse impacts upon the status of water bodies and entries to the WFD Register of Protected Areas (ecological and human value), arising from changes in quality, flow and/or morphology.</li> <li>Increase in flood risk.</li> </ul>	<ul> <li>Increased loadings as a result of development to comply with River Basin Management Plan.</li> <li>Flood related risks remain due to uncertainty with regard to extreme weather events – however such risks will be mitigated by: measures that have been integrated into the Plan; and the statutory planning/consent-granting framework.</li> </ul>	W1 W2 W3
Air and climatic factors	<ul> <li>Contribution towards climate adaptation and mitigation through measures relating to:         <ul> <li>Walking and cycling; and</li> <li>Contribution towards European and national objectives for climate adaptation and mitigation, taking into account a wide range of detailed measures including those relating to resilience.</li> </ul> </li> </ul>	<ul> <li>Potential conflict, in combination with plans and programmes from all sectors including transport and land use planning, between increases in visitors (which is likely to result in an increase in greenhouse gas emissions and other emissions to air, including from aviation, with associated interactions with climatic factors) and local, national and European objectives to reduce carbon emissions.</li> <li>Potential conflicts between transport movements, including car movements, and air quality.</li> </ul>	<ul> <li>An increase in travel related greenhouse gas and other emissions to air, including from aviation. This has been mitigated by provisions that have been integrated into the Plan, including those relating to sustainable mobility and compliance with the Climate Action Plan 2019, the National Climate Change Adaptation Framework (2018 and any subsequent versions) and the National Mitigation Plan (2017 and any subsequent versions).</li> <li>Risks remain due to uncertainty with regard to climate and interactions with issues including flooding and material assets.</li> </ul>	AC1
Material Assets	<ul> <li>Contributes towards protection and allows for continued use of public assets and infrastructure.</li> <li>Contains clear objectives around seasonality and regionality which look not only to spread the benefits of tourism but also the potential impacts/ load associated with tourism.</li> <li>Helps to minimise likelihood of exceeding capacity in material assets as a result of not directing additional tourists towards specific locations in instances where significant problems with critical infrastructure (drinking water, waste water, waste and transport) have been identified.</li> <li>Contribution towards compliance with national and regional water services and waste management policies.</li> </ul>	Increased number of visitors have the potential to increase traffic levels.  The need to provide adequate and appropriate water services (it is the function of Irish Water to provide for such needs).  Increases in waste levels and residual wastes from visitors and construction of developments.  Potential impacts upon public assets and infrastructure.	<ul> <li>Residual wastes to be disposed of in line with higher level waste management policies.</li> <li>Increased loading on critical infrastructure (drinking water, waste water, waste and transport) where no significant problems have been identified with this infrastructure.</li> <li>Exceedance of capacity in critical infrastructure risks remain due to uncertainty with regard to climate – however such risks will be mitigated by: measures that have been integrated into the Plan; and the statutory planning/consent-granting framework.</li> <li>Any impacts upon public assets and infrastructure to comply with statutory planning/consent-granting framework.</li> </ul>	M1 M2 M3

### SEA Environmental Report for the Dingle Peninsula Visitor Experience Development Plan

Environmental Component	Environmental Effects, in combination with the existing statutory planning/decision-making and consent-granting framework <sup>67</sup>						
	Significant Positive Effect, likely to occur	Potential Significant Adverse Effect, if unmitigated	Residual Adverse Non-Significant Effects				
Cultural Heritage	<ul> <li>Contribution towards the long-term protection of archaeological and architectural heritage by encouraging greater levels of awareness and appreciation through, use, interpretation and access, in line with the requirements relating to the protection of cultural heritage including: entries to the Record of Monuments and Places and/or their context; and entries to the Records of Protected Structures and Architectural Conservation Areas and their context.</li> </ul>	<ul> <li>Potential effects on designated and unknown archaeological heritage.</li> <li>Potential effects on architectural heritage.</li> </ul>	<ul> <li>Potential alteration to the context and setting of architectural heritage however, these will occur in compliance with legislation.</li> <li>Potential alteration to the context and setting of archaeological heritage however, this will occur in compliance with legislation.</li> <li>Potential loss of unknown archaeology however, this loss will be mitigated by measures integrated into the Plan.</li> </ul>	CH1 CH2			
Landscape	<ul> <li>Contribution towards the protection of landscape designations as a result of: facilitating compliance with relevant plans; and maintaining the wildness of areas that have not yet been developed.</li> </ul>	<ul> <li>Occurrence of adverse visual impacts, especially in marine, island and ridge areas where, and conflicts with the appropriate protection of statutory designations relating to the landscape.</li> <li>Changes in the appearance of the landscape.</li> </ul>	Residual visual effects (these would comply with landscape designation provisions).	L1			

# 8.3 Appropriate Assessment

Stage 2 Appropriate Assessment (AA) has been undertaken alongside preparation of the Plan. The requirement for AA is provided under the EU Habitats Directive (Directive 1992/43/EEC).

The conclusion of the AA is that the Plan will not affect the integrity of the European Sites, alone or in combination with other plans or projects.

The preparation of the Plan, SEA and AA has taken place concurrently and the findings of the AA have informed the SEA. Various content has been integrated into the Plan through the SEA and AA processes (see Section 9).

# 8.4 Interrelationship between Environmental Components

The SEA Directive requires the Environmental Report to include information on the likely significant effects on the environment, on issues such as biodiversity, fauna, flora, population, human health, soil, water, air, climatic factors, material assets, cultural heritage including architectural and archaeological heritage, landscape and the interrelationship between the above factors.

Likely significant effects on environmental components that are identified include those that are interrelated; implementation of the Plan will not affect the interrelationships between these components. The presence of significant interrelationships between environmental components is identified on Table 8.4.

**Table 8.4 Potential for Interrelationships between Environmental Components** 

Component	Biodiversity, flora and fauna	Population and human health	Soil	Water	Air and Climatic factors	Material assets	Cultural heritage	Landscape
Biodiversity, flora and fauna		No	Yes	Yes	Yes	Yes	No	Yes
Population and human health			Yes	Yes	Yes	Yes	No	Yes
Soil				Yes	Yes	Yes	No	No
Water					Yes	Yes	No	No
Air and Climatic factors						Yes	No	No
Material assets							Yes	Yes
Cultural heritage								Yes
Landscape								

#### 8.5 More Detailed Assessment of Plan Provisions

Central to the VEDP is the **Implementation** Plan that outlines the projects identified to deliver the Dingle Peninsula VEDP over the next five years. The work streams are categorised under four sections (A. Catalyst Projects, B. Experience Development Projects based on VEDP Themes, C. Destination Enabling Projects and D. Local Industry Focused projects) to provide a basis for all stakeholders to engage with the VEDP. For each action a timeframe for implementation is indicated: short (Year 1 of Plan implementation), medium (Years 2 and 3 of implementation) and long (Year 4 of implementation onwards) term. Lead agencies for each action are also identified, comprising:

- **BIM** Bord Iascaigh Mhara
- CC Comhaltas Ceoltóirí ÉIreann
- CFCD Comharchumann Forbartha Corca Dhuibhne
- CFLT Comharchumann Forbartha an Leith Triúigh Teoranta
- CI Colaiste Ide
- CIK Creative Ireland Kerry
- DFF Dingle Film Festival
- **DHP** Dingle Hospital Project
- **DK** Destination Kerry
- DPTA Dingle Peninsula Tourism Alliance
- **DWC** Dingle Way Committee
- ENG Ealaín na Gaeltachta
- FI Fáilte Ireland
- **FLAG** Fisheries Local Action Groups
- GAA Gaelic Athletic Association
- **GDC** Gaeltacht Local Development Groups
- **HSE** Health Service Executive
- IFA Irish Farmers Association
- IFI Inland Fisheries Ireland
- IHF Irish Hotels Federation

- ITT Institute of Technology Tralee
- KCC Kerry County Council
- KCT Kerry Craft Trail
- KETB Kerry Education Training Board
- LC Local Communities
- LEO Local Enterprise Office
- LL Local Link Kerry
- NEWKD North, East & West Kerry Development
- NMS National Monuments and National Parks and Wildlife Services

Likely to Potential Probable No Likely

- NTO National Trails Office
- OCD Oidhreacht Corca Dhuibhne
- OK Original Kerry
- **OPW**Office of Public Works
- RAI Restaurant Association of Ireland
- SHU Sacred Heart University
- **SKDP** South Kerry Development Partnership
- **TIL** Tourism Ireland Limited
- TK Taste Kerry
- **UnG** Údarás na Gaeltachta

### 8.5.1 Vision, Aims and Objectives

The average in a chiesting of the Dian include avaiding matingtional versions for	Improve status of SEOs	Conflict with status of SEOs- likely to be mitigated  B1 B2 B3	Conflict with status of SEOs- unlikely to be mitigated	interaction with status of SEOs
The overarching objectives of the Plan include providing motivational reasons for international tourists to visit and stay in the local communities throughout the Dingle Peninsula and increase the economic value generated by visitors to the destination. The purpose of the Plan is to present the stories and destination themes of the Dingle Peninsula and organise them into a development framework for adoption as a commercial action plan for the next five years.  The objectives of the Plan include:	B1 B2 B3 PHH1 S1 W1 W2 W3 AC1 M1 M2 M3 CH1 CH2 L1	PHH1 S1 W1 W2 W3 AC1 M1 M2 M3 CH1 CH2 L1		
<ul> <li>Deliver a Visitor Experience Development Plan (VEDP) as a five year destination development plan for the Dingle Peninsula.</li> <li>Ensure the local experiences are brought to life through the development of the optimal mix of hero and ancillary products that motivate, attract and retain visitors into an area.</li> <li>Develop a sustainable basis for destination development for the Dingle Peninsula centred on creating strong signature, supporting and ancillary experiences delivered through saleable experiences that excite consumers and buyers alike. In doing so, the Dingle Peninsula VEDP will seek to promote, sustain and enhance the natural and cultural heritage of the Plan area.</li> </ul>				
<ul> <li>Create the conditions to encourage international visitors to immerse themselves actively in the locale; interact with people; engage the senses by getting active in nature; attend festivals; learn the history and stories of the places; and enjoying the food and entertainment on offer. The focus is to deliver memorable moments that inspire tourists to not only share their experience with others but also encourage them to return.</li> <li>Motivate tourists to visit and stay in the local communities across the Dingle Peninsula through increased dispersion of visitors across all the communities of the Dingle Peninsula throughout the year.</li> </ul>				
The Dingle Peninsula is under the <b>Wild Atlantic Way key proposition</b> , which is to "Experience one of the wildest, most enhancing and culturally rich coastal touring routes in the world. Wherever you travel along the Wild Atlantic Way you'll find magic, adventure, history and beauty in abundance". The VEDP identifies <b>two overarching</b>				

**themes** for the Wild Atlantic Way key proposition under both of which four **Destination Experience Themes** are identified, with which visitors can connect with that showcase the key proposition, and associated **Hero Products** through which the Destination Themes can be accessed. **Supporting Experiences** and **Ancillary Experiences** are also identified.

**Destination Experience Themes** and associated **Hero Products** under the **overarching theme** of "Inspired Culture" are as follows:

- Theme: The Gaeltacht Life. Hero Products: Blasket Islands; Blasket Island Visitor centre; Irish Language Schools and vibrant Irish language in the community; An Tinteán Ceoil; and Oidhreacht Corca Dhuibhne
- **Theme:** Learning on the Edge. **Hero Products:** Dingle Cookery School; Louis Mulcahy Pottery Workshops; Watersports on the North Shore; Irish language learning at Oidhreacht Corca Dhuibhne
- Theme: Myths to Local Legends. Hero Products: Mount Brandon; Conor Pass; Annascaul Lake; and Gallarus Oratory.
- **Theme:** Centuries of Creative Spirit. **Hero Products:** Louis Mulcahy Pottery; Blasket Islands and Blasket Island Centre; and Brian De Staic, Jeweller.

**Destination Experience Themes** and associated **Hero Products** under the **overarching theme** of "Timeless Wellbeing" are as follows:

- Theme: Seasons of Vitality. Hero Products: Dingle Way; Slea Head Drive; Conor Pass; Dingle Sea Safari; Dingle Peninsula Blueways; Dingle Marina
- Theme: Wellbeing of Adventure. Hero Products: Dingle Way; Climb Mount Brandon; Surf the Wild Atlantic Way at Inch Beach; Watersports in Castlegregory and North Shore; Scuba Diving in the Maharees; SUP Tours Dingle
- Theme: A Social Energy. Hero Products: Irish Cultural Sessions in traditional pubs around Dingle Peninsula; An Tinteán Ceoil, Cloghane
- Theme: Peninsula of Contrasts. Hero Products: The Dingle Way; Blasket Islands; Slea Head Drive; Mount Brandon; Sea Safari & Harbour Cruises; Conor Pass; Eco Marine Tours

#### SEA Commentary:

The assessment of the Plan's objectives, themes, products and experiences against Strategic Environmental Objectives (SEOs B1, B2, B3, PHH1, S1, W1, W2, W3, AC1, M1, M2, M3, CH1, CH2 and L1) is consistent with the:

- Environmental effects detailed under subsections 8.2 to 8.4; and
- Assessments of the selected alternatives for the Plan provided at Section 7 of this report.

Implementing the VEDP will involve Fáilte Ireland helping to facilitate, promote, support and coordinate stakeholders (including local authorities, other government agencies, tourism operators, communities and visitors) in their activities in a way that is consistent with existing and emerging plans that have been subject to environmental assessment. The VEDP does not provide consent, establish a framework for granting consent or contribute towards a framework for granting consent. The VEDP is situated alongside a hierarchy of statutory documents setting out public policy for, among other things, land use development, tourism, infrastructure, sustainable development, environmental protection and environmental management. These other existing policies, plans etc. have been subject to their own environmental assessment processes, as relevant, and form the decision-making and consent-granting framework.

The SEA process that has been undertaken alongside the preparation of the Plan has brought about various changes to the emerging Plan through an iterative process. These measures are reproduced under Section 9 "Mitigation Measures" of this SEA Environmental Report. By integrating all SEA recommendations into the Plan, Fáilte Ireland is helping to ensure that:

- The potential significant adverse effects of implementing the Plan, in combination with implementation of other provisions from the Plan and other plans, programmes, etc., are avoided, reduced or offset; and
- The beneficial environmental effects of implementing the Plan, in combination with implementation of other provisions from the Plan and other plans, programmes, etc., are maximised.

Sustainability and the environment have been integrated into the Plan's objectives "promote, sustain and enhance the natural and cultural heritage of the Plan area".

## 8.5.2 Implementation Plan: Catalyst Projects

						Likely to Improve status of SEOs	Potential Conflict with status of SEOs- likely to be mitigated	Probable Conflict with status of SEOs- unlikely to be mitigated	No Likely interaction with status of SEOs
Experience		Action	Timeframe	Lead	Partner	B1 B2 B3 PHH1 S1	B1 B2 B3		
Traffic Management Plan	A.1	Undertake a programme of activity to devise a Traffic Management Plan that will investigate sustainable options to address visitor traffic movement throughout the Dingle Peninsula.	ST	ксс	FI DPTA	W1 W2 W3 AC1 M1 M2 M3 CH1 CH2 L1	PHH1 S1 W1 W2 W3 AC1 M1 M2 M3 CH1 CH2 L1		

		SEA Environmental Report				 Developine	1011
Experience		Action	III	neframe Lea	nd Partner		
Dingle Way	A.2	Assess the feasibility of enhancing the Dingle Way to become an internationally renowned walking destination and provide the necklace to integrate all local visitor experience themes. In developing the potential of the Dingle Way, examination with other stakeholders of the link to the Kerry Way to create an expanded international walking product should be reviewed.	LT	DWC	KCC UnG KCC FI NEWKD		
Dingle Way	A.3	Examine the options to secure the National Walk Scheme to facilitate the management and maintenance of the Dingle Way across the Dingle Peninsula.	ST	DWC	KCC UnG KCC FI NEWKD NTO		
Dingle Way	A.4	Explore the options to increase the level of off-road walking across the entire Dingle Way.	MT - LT	DWC	NEWKD UnG FI KCC		
Dingle Way	A.5	Review the requirements to deliver a more unified approach to communicating the practicalities of local walks and trails available to visitors throughout the Dingle Peninsula (e.g. consistent information template applied to all trails communicated online, signage and print formats). Examine the creation of a mapping / route information 'brand model' that provides a consistent approach to walks/trails information to convey an international walking destination with additional trail spurs off the Dingle Way introducing walkers to adjoining communities.	ST	DWC	KCC DK NEWKD UnG DPTA FI		
Dingle Way	A.6	Review options to enhance the Dingle Way experience that will focus on route segments to enable the visitor to become more immersed into the local community through local stories, accommodation, facilities and saleable experiences. Key themes should be identified for specific segments of the Dingle Way route to create the platform for enhancing the local stories associated with the area e.g. examining the Tom Crean potential of the area around Annascaul.	MT - LT	DWC	KCC DK NEWKD UnG DPTA FI		
Dingle Way	A.7	Examine the opportunity to scale up on one major walking event to create an internationally recognised walking festival adopting the Dingle Way theme and distributing festival activity across the Dingle Peninsula in the day and night time economy.	МТ	DWC	KCC DK NEWKD UnG DPTA FI		
		Assess the feasibility of Dingle Hospital delivering a gateway visitor experience for the Dingle Peninsula and provide visitor interpretation for the stories of the Peninsula while contributing to the sustainable tourism development of the destination.					
Dingle Hospital	A.8	Examine the creation of a sustainable tourism destination action plan that integrates with the wider sustainable living and environmenta projects being developed through the Dingle Hospital project group. The creation of the Plan will provide a wider destination focus to integrate with the recommended traffic management planning and the medium to long term focus on creating a renowned sustainable tourism destination.	ST - LT	UnG DHP	HSE KCC FI DPTA		
		Examine the potential to deliver an arts and cultural visitor experience within the Dingle Hospital project in addition to leveraging the innovation theme that have the potential to create additional visitor experiences in areas such as music and film.					
Brandon Basecamp	A.9	Assess the model for advancing the Brandon Basecamp proposal as a catalyst to enhance the potential of the area as a focal point for walking and leisure activities. Devise an action plan and multi party working group to assess the immediate phases to progress the concept.	ST	UnG CFLT	KCC FI		

Experience		Action	Tim	nefram	e Lead	Partner
Basecamp	A.10	Undertake a needs analysis to examine the local requirements to build on the Brandon Basecamp opportunity for walking from signage to communicating the multitude of route options within the local area and build on the opportunity presented by Mount Brandon as an iconic international walking destination within the enhancement of the Dingle Way.	ST		UnG CFLT	GDC KCC DWC
Blueway	A.11	Support the phased creation of the proposed Blueway Trails at eight pilot sites across the Dingle Peninsula identified within the Dingle Peninsula Marine Tourism Strategy.	ST-MT		ксс	UnG KETB KCC FLAG / BIM DPTA CFLT
Blueway	A.12	Undertake local tourism industry experience innovation training focused on the Blueway opportunity to integrate timeless wellbeing and inspired cultural experiences with the active leisure experiences the Blueway sites will provide across the Dingle Peninsula.	MT		KETB / FI	UnG KCC FLAG / BIM CFLT
Blasket Islands	A.13	Assess the potential to extend the opening period of the Blasket Islands Visitor Centre while assessing the delivery of improved mooring facilities on the Great Blasket island and landing access at Dun Chaoin.	ST		OPW	NPWS KCC FI
Blasket Islands	A.14	Examine the potential to create an enhanced Blasket Island Visitor Trail / Experience that incorporates the new OPW visitor facilities on the Great Blasket Island with the ability to experience the Island through an island perimeter walking trail enhanced through technological interpretation.	MT - LT	r	OPW	NPWS UnG FI KCC
Maharees	A.15	Assess the feasibility of developing new visitor experiences that enables the visitor engage in a sustainable manner with the Maharees and the Maharees Heritage Trail.	МТ		NEWKD LC	KCC FI
Maharees	A.16	Assess the opportunity to examine a Seven Hogs visitor experience linked with the destination opportunity for Spiritual Tourism and linking stories with other county wide spiritual tourism assets such as the Skelligs.  Develop the potential of Spiritual Tourism integrated with key sites that include Mount Brandon, St Brendans Trail, Cosán na Naomh, Maherees and the Holy Wells located across the Dingle Peninsula. Support the sustainable improvement of the trails to National Trails Office approved standards to enhance the existing Pilgrim Trails.	MT LT		NEWKD LC UnG FI	KCC KETB NPWS OPW NTO
Archaeology	A.17	Assess the feasibility of expanding the rich archaeological story of the Dingle Peninsula thro existing visitor sites such as Gallarus Oratory and Músaem Chorca Dhuibhne to enhance existing vis experiences while acting as an information and interpretation base to distribute visitors to surrounding archaeological sites.  Examine the creation of a series of archaeologica visitor experiences that build upon the density of archaeological sites and stories across the Dingle Peninsula from the Oghams to the Ice Age Valley (Gleann Seanchoirp, Loch a' Dúin) to Macha na B	d sitor	MT	OCD DPTA OPW	FI KCC LC UnG NEWKD CFLT COVC
Archaeology	A.18	Undertake a visitor experience audit at the Gallar Oratory site to assess the sites capacity for enha experience development.		ST	OPW	FI GOVC

Experience		Action	Timeframe	Lead	Partner
Irish Language	A.19	Support the development of a new focus on the Irish language and the ability of the visitor to experience the Irish language of the Dingle Peninsula. This will include the development a Five Year Plan to integrate Corcha Dhuibhne ag Caint into all tourism businesses and create an industry focused programme to integrate introductory elements of the Irish language within all visitor experiences that will be distinguishing features of the Dingle Peninsula experience. An Irish Language Development Programme will include an examination of the creation of supports such as  Basic vocabulary of meet and greet  Tour Guide Training  Bi-lingual design service to support a translation and the preparation of materials such as menus, itineraries and experiences  Bi-lingual accommodation  Provision of bi-lingual menus  Badges to identify the wearer as capable of interacting with visitors As Gaelige and English.	ST	UnG CFCD	GDC IHF RAI DPTA KCC CFLT
Irish Language	A.20	Develop a cluster of Irish speaking experiences that creates a peninsula wide trail for visitors to sample Sli na Gaeltacht from Irish speaking accommodation, activities or experiences that reflect Gaeltacht life throughout the Dingle Peninsula. The peninsula wide cluster should provide a trail / orientation for visitors to immerse themselves in unique Gaeltacht experiences learning about the life and culture of the Dingle Peninsula and the role of the Irish language.	ST - MT	UnG	FI GDC KCC DPTA

#### SEA Commentary:

The assessment of the Plan's Catalyst Projects against Strategic Environmental Objectives (SEOs B1, B2, B3, PHH1, S1, W1, W2, W3, AC1, M1, M2, M3, CH1, CH2 and L1) is consistent with the:

- Environmental effects detailed under subsections 8.2 to 8.4; and
- Assessments of the selected alternatives for the Plan provided at Section 7 of this report.

Implementing the VEDP will involve Fáilte Ireland helping to facilitate, promote, support and coordinate stakeholders (including local authorities, other government agencies, tourism operators, communities and visitors) in their activities in a way that is consistent with existing and emerging plans that have been subject to environmental assessment. The VEDP does not provide consent, establish a framework for granting consent or contribute towards a framework for granting consent. The VEDP is situated alongside a hierarchy of statutory documents setting out public policy for, among other things, land use development, tourism, infrastructure, sustainable development, environmental protection and environmental management. These other existing policies, plans etc. have been subject to their own environmental assessment processes, as relevant, and form the decision-making and consent-granting framework.

The SEA process that has been undertaken alongside the preparation of the Plan has brought about various changes to the emerging Plan through an iterative process. These measures are reproduced under Section 9 "Mitigation Measures" of this SEA Environmental Report. By integrating all SEA recommendations into the Plan, Fáilte Ireland is helping to ensure that:

- The potential significant adverse effects of implementing the Plan, in combination with implementation of other provisions from the Plan and other plans, programmes, etc., are avoided, reduced or offset; and
- The beneficial environmental effects of implementing the Plan, in combination with implementation of other provisions from the Plan and other plans, programmes, etc., are maximised.

These actions will contribute towards positive environmental effects (see Table 8.3) through:

- Sustainable development, environmental protection, environmental management (e.g. Action A.1 "Traffic Management Plan that will investigate sustainable options to address visitor traffic movement", Action A.8 "sustainable tourism destination action plan" and Action A.15 "engage in a sustainable manner");
- Regionality (dispersal of visitors throughout the area and greater use of capacity management principles, e.g. Action A.5 "additional trail spurs off the Dingle Way" and Action A.16 "linking stories with other county wide spiritual tourism assets such as the Skelligs"); and
- Visitor management (e.g. Action A.1 "Traffic Management Plan" and Action A.3 "management and maintenance of the Dingle Way").

The actions will also contribute towards the promotion of new experiences – including those relating to land use activities and developments – and would be likely to contribute towards an increase in the number and dwell time of visitors (and associated potential adverse effects – see Table 8.3) to the Dingle Peninsula. New built developments and increases in the number and dwell time of visitors would continue to be planned for, mitigated and consented through the existing statutory planning and consent framework. The mitigation of potential adverse effects arising (see Table 8.3) would also be contributed towards by additional VEDP measures, including those relating to infrastructure capacity, visitor management and green infrastructure and ecosystem services. Any amendment to the VEDP or integration of VEDP provisions into other Plans, Programmes etc. would have to be subject to Screening for SEA and AA processes and full assessments as relevant.

## 8.5.3 Implementation Plan Actions: Experience Development Projects

		Recommended Ac	Likely to Improve status of SEOs	Potential Conflict with status of SEOs- likely to be mitigated	Probable <b>Conflict</b> with status of SEOs-unlikely to be mitigated	<b>No Likely</b> interaction with status of SEOs			
		EXPERIENCE THEME - INSPIR				B1 B2 B3 PHH1 S1	B1 B2 B3 PHH1 S1	J	
Experience	2	Action	Timeframe	Lead	Partner	W1 W2	W1 W2		
Inspired Culture	B.1	Enhance an immersive and integrated creative craft trail experience throughout the Dingle Peninsula to provide visitors with local craft learning and immersive experiences building on the existing Kerry Craft Trail.	ST-MT	OK	UnG LEO FI KCC NEWKD	W3 AC1 M1 M2 M3 CH1 CH2 L1	W3 AC1 M1 M2 M3 CH1 CH2 L1		
Inspired Culture	B.2	Examine the feasibility of a National Irish Language Literature Festival with international partners and adopting the Blasket Visitor Centre as the key host venue and acting as a catalyst to developing off season workshop opportunities.	ST	OPW	KCC DPTA ENG				
Inspired Culture	B.3	Develop an immersive Peninsula wide food experience trail (Blas Chorca Dhuibhne and Place on a Plate) based on working with food champions of Chorca Dhuibhne and adherence to an agreed quality standard that differentiates the food proposition of the Dingle Peninsula.	ST	TK	RAI IFA NEWKD UnG				
Inspired Culture	B.4	Examine the potential to create a peninsula wide Rambling House programme led by An Tinteán Ceoil, Halla Le Chéile, Bréanainn as the anchor site to deliver a structured programme of accessible Irish music and cultural experiences throughout the Dingle Peninsula.	ST - MT	UnG	GDC VFI CFLT				
Inspired Culture	B.5	Assess the creation of an integrated approach to maximising the opportunity around screen tourism to create visitor experiences to highlight key film locations across the Dingle Peninsula. Examine the feasibility of creating a series of screen tourism focal points such as the Ryans Daughter old school house and the site for filming for Star Wars.  Assess the opportunity to create a co-ordinated Star Wars visitor experience focused on "where the force is strongest" at Ballyferriter and key locations with supporting visitor amenities.	ST - MT	DFF DPTA	FI UnG NEWKD LC				
Inspired Culture	B.6	Undertake a feasibility study to examine the requirements to renovate St James Church and graveyard to become a historical and cultural centre with the ability to link to the proposed spiritual tourism opportunity.	MT	КСС	LC St. James Committee Trust				
Inspired Culture	B.7	Examine the potential to develop and enhance the interpretation of the Tom Crean story that will contribute to the overarching ambition of an adventure hub status for the Dingle Peninsula.	МТ	LC	FI SKDP				
Inspired	B.8	Examine the potential of a local heritage experience trail in Keel/Boolteens and local walks that incorporates key points of heritage value for the Dingle Peninsula.	MT - LT	LC	SKDP				
Inspired	B.9	Examine the scope to create a seasonal local GAA cultural experience that introduces visitors to the heritage of Gaelic Games and the basic skills of Gaelic sports.	MT	GAA	LC NEWKD				
Inspired	B.10	Examine the requirements to support sustainable access to the Dún Beag Promontory Fort and develop enhanced visitor experiences to interpret the heritage of the site through sustainable approaches.	ST - MT	OPW NMS	LC FI				

							1	
Experience		Action	Timeframe	Lead	Partner			
Inspired Culture	B.11	Examine new methods of interpretation for key sites across the Dingle Peninsula that will link heritage and culture with the theme of innovation through new opportunities for story delivery e.g. Virtual Reality / Augmented Reality. Examine the pilot testing of key viewing points across the destination to develop a test case for AR / VR and enhanced forms of interpretation that promotes visitor immersion with no environmental impact.	МТ	DH	FI UnG ITT			
Inspired Culture	B.12	Examine the potential to develop the Dingle Peninsula 'pop up' arts and crafts series that provides a platform for local artists to interact with visitors while supporting the dispersion of visitors across the Dingle Peninsula.	ST - MT	ОК	UnG KCC CIK			
		EXPERIENCE THEME - TIMELE	SS WELLE	BEING				
Experience		Action	Timeframe	Lead	Partner			
Timeless Wellbeing	B.13	Develop clusters of seasonal Wellbeing experiences across the Dingle Peninsula among existing product providers that incorporate land, water, food and social wellbeing opportunities linked to the theme of Timeless Wellbeing and experiencing the four seasons on the Dingle Peninsula. Encourage the development of new Wellbeing experiences that focus on off peak season opportunities that will embrace the natural resources of the Dingle Peninsula.	ST	UnG CFLT	FI DPTA			
Timeless Wellbeing	B.14	Build on the portfolio of unique Dingle Peninsula mass participation events that convey the uniqueness of the Dingle Peninsula from the Brandon Bay Beach Half Marathon, Dingle Adventure Race, Ride Dingle to Wellbeing retreats and activities linked with accommodation providers.	ST	DPTA	UnG KCC FI			
Timeless Wellbeing	B.15	Develop the Dingle Peninsula outdoor adventure hub experience proposition with a focus on the North Shore as a centre of excellence for outdoor pursuits. Examine the requirements, facilities and amenities required to deliver a Centre of Excellence at key points on the North Shore for outdoor activities with a special focus on water based activities.	ST	LC	KCC NEWKD FI			
Timeless Wellbeing	B.16	Examine the sport tourism opportunity among accommodation providers to develop an off season positioning as a group training base for cycling and triathlon clubs.	ST	DPTA	LC IHF NEWKD			
Timeless Wellbeing	B.17	Create a series of the Dingle Peninsula cycling experience trails that link cycling routes with local experiences and increase profile of the Dingle Peninsula as a cycling destination and linked to proposed Blueway projects e.g. cycling combined with food experiences, cycling and arts / crafts experiences.	МТ	DPTA	UnG FLAG LC TK NEWKD			
Timeless Wellbeing	B.18	Undertake a feasibility study to examine the potential of angling tourism as a product area for expansion to include the opportunities that exist around sea fishing and restocking the Dingle Peninsula's lakes and rivers systems.	LT	IFI	UnG DPTA LC			
Timeless Wellbeing	B.19	Examine the feasibility and next phases involved in the creation of a focal point for Food (farm to fork model) and Wellbeing product development at Burnham House providing a new food experience centre supported by a cluster of food and Wellbeing enterprise experiences.	МТ	CI	UnG TK KETB			

#### SEA Commentary:

The assessment of the Plan's Catalyst Projects against Strategic Environmental Objectives (SEOs B1, B2, B3, PHH1, S1, W1, W2, W3, AC1, M1, M2, M3, CH1, CH2 and L1) is consistent with the:

- Environmental effects detailed under subsections 8.2 to 8.4; and
- Assessments of the selected alternatives for the Plan provided at Section 7 of this report.

Implementing the VEDP will involve Fáilte Ireland helping to facilitate, promote, support and coordinate stakeholders (including local authorities, other government agencies, tourism operators, communities and visitors) in their activities in a way that is consistent with existing and emerging plans that have been subject to environmental assessment. The VEDP does not provide consent, establish a framework for granting consent or contribute towards a framework for granting consent. The VEDP is situated alongside a hierarchy of statutory documents setting out public policy for, among other things, land use development, tourism, infrastructure, sustainable development, environmental protection and environmental management. These other existing policies, plans etc. have been subject to their own environmental assessment processes, as relevant, and form the decision-making and consent-granting framework.

The SEA process that has been undertaken alongside the preparation of the Plan has brought about various changes to the emerging Plan through an iterative process. These measures are reproduced under Section 9 "Mitigation Measures" of this SEA Environmental Report. By integrating all SEA recommendations into the Plan, Fáilte Ireland is helping to ensure that:

- The potential significant adverse effects of implementing the Plan, in combination with implementation of other provisions from the Plan and other plans, programmes, etc., are avoided, reduced or offset; and
- The beneficial environmental effects of implementing the Plan, in combination with implementation of other provisions from the Plan and other plans, programmes, etc., are maximised.

These actions will contribute towards positive environmental effects (see Table 8.3) through:

- Sustainable development, environmental protection, environmental management (e.g. Action B.6 "renovate St James Church and graveyard to become a historical and cultural centre", Action B.8 "incorporates key points of heritage value", Action B.10 "sustainable access to the Dún Beag Promontory Fort", Action B.11 "no environmental impact", Action B.17 "cycling destination" and Action B.18 "restocking the peninsula's lakes and rivers systems");
- Seasonality (more evenly spreading visitors over time by promoting all year round visitor experiences (e.g. Action B.9 "seasonal local GAA cultural experience" and Action B.13 "focus on off peak season opportunities");
- Regionality (dispersal of visitors throughout the area and greater use of capacity management principles, e.g. Action B.3 "peninsula wide food experience trail", Action B.4 "peninsula wide Rambling House programme" and Action B.12 "dispersion of visitors across the peninsula")

The actions will also contribute towards the promotion of new experiences – including those relating to land use activities and developments – and would be likely to contribute towards an increase in the number and dwell time of visitors (and associated potential adverse effects – see Table 8.3) to the Dingle Peninsula. New built developments and increases in the number and dwell time of visitors would continue to be planned for, mitigated and consented through the existing statutory planning and consent framework. The mitigation of potential adverse effects arising (see Table 8.3) would also be contributed towards by additional VEDP measures, including those relating to infrastructure capacity, visitor management and green infrastructure and ecosystem services. Any amendment to the VEDP or integration of VEDP provisions into other Plans, Programmes etc. would have to be subject to Screening for SEA and AA processes and full assessments as relevant.

## 8.5.4 Implementation Plan Actions: Destination Enabling Projects and Industry Development

		Recommended Ac	Likely to Improve status of SEOs	Potential Conflict with status of SEOs- likely to be mitigated	Probable Conflict with status of SEOs- unlikely to be mitigated	No Likely interaction with status of SEOs			
Destinati	on Er	nabling Projects				B1 B2 B3	B1 B2 B3		
Experience		Action	Timeframe	Lead	Partner	PHH1 S1	PHH1 S1		
Destination Projects	C.1	Enhance and grow as appropriate existing arts, culture, Irish Language and activity festivals on the Dingle Peninsula e.g. Féile na Bealtaine.  Enhance the existing festivals to incorporate the new stories and themes and further develop them to reflect the new experiences and spread across the Dingle Peninsula.	МТ	DPTA UnG LC	FI KCC	W1 W2 W3 AC1 M1 M2 M3 CH1 CH2 L1	W1 W2 W3 AC1 M1 M2 M3 CH1 CH2 L1		

		SEA Environmental Report				 	
erience		Action	Timeframe	Lead	Partner		
Destination Projects	C.2	Examine models of best practice to monitor and manage sustainable tourism across the Dingle Peninsula while also examining the opportunity to leverage off international sustainable destination management profiling opportunities such as Sustainable Destination Awards.	ST - LT	ксс	FI DHP SHU DPTA ITT		
<b>Destination Projects</b>	C.3	Identify and target international awards for the Dingle Peninsula to contest in the areas of sustainable and responsible tourism that contributes to the sustainable tourism ambition of the Dingle Peninsula.	МТ	КСС	FI DHP SHU DPTA		
<b>Destination</b> <b>Projects</b>	C.4	Explore the potential for the Dingle Peninsula to become the pilot site for Kerry through the adoption of the Barcelona Declaration of Tourism and Cultural Heritage (UNWTO).	МТ	ксс	DH FI DPTA		
Destination Projects	C.5	Devise an agri-tourism development programme to engage with the farming community to consider the creation of immersive agri-tourism experiences e.g. meet the producers, live like a local. Examine current agri providers to local industry (restaurants, retail) to identify potential new experiences e.g. milk suppliers that currently supply local manufacturers.	ST - MT	SKIN	IFA UnG KCC FI NEWKD		
Destination Proj- ects	C.6	Examine the creation of a destination agri-tourism pilot to link a number of agri-tourism food production experiences e.g. Farming story of Annascaul that showcases the farming story on the Wild Atlantic Way linked to the stories of the Maherees vegetables.	MT - LT	SKIN	TK IFA LC UnG NEWKD		
Destination Projects	C.7	Examine the feasibility of the development of an Outdoor Learning Centre for Biodiverity and Natural heritage to communicate the natural heritage of the Dingle Peninsula adopting the uniqueness of the Maherees as the initial focal point.	LT	LC	KCC NEWKD		
<b>Destination</b> <b>Projects</b>	C.8	Review options to consider the viability of the Castlegregory Visitor Information Office as the focus for visitor orientation across the North Shore commencing with peak season operations.	ST	LC	DPTA LC FI KCC		
Destination Projects	C.9	Support the pilot Local Link the Dingle Peninsula bus service with a view to expanding the reach of service across the Dingle Peninsula with interval services being provided for visitors and the local community using electric or another low emission alternative.	ST-MT	LL	ксс FI		
Destination Projects	C.10	Encourage the creation of conditions that will promote the creation of diverse categories of bed stock in the accommodation sector while also encouraging new levels of innovation in accommodation delivery e.g. glamping.	ST - LT	KCC	FI		
<b>Destination</b> <b>Projects</b>	C.11	Examine the provision of electronic tourist information signs at appropriate locations.	LT	ксс	FI CFLT		
<b>Destination</b> <b>Project</b>	C.12	Examine the opportunity to create a looped trail from Dingle Town around Cnoc an Chairn while also completing the Dingle Harbour Walk and examination of upgrading the lighthouse.	MT	DWC	KCC LC NEWKD CFLT		

andre d	D	SEA Environmental Report			1		_
		opment Action	Timeframe	Lead	Partner		
Industry additional development acceptage of the control of the co	D.1	Create a Dingle Peninsula Experience Innovation Academy that is the focal point for industry training and mentoring to develop new and innovative visitor experiences adopting the VEDP as basis for commercial development.	ST	FI	UnG ITT LEO KETB KCC		
Industry Development	D.2	Develop the capacity of the tourism industry to create saleable experiences for hosting and selling online to the international market.	ST	FI	UnG ITT LEO KETB KCC		
Industry Development	D.3	Examine options to create a supply chain for future staffing requirements across the tourism industry through engagement with third level and training industry partners.	ST	KETB ITT	SHU FI UnG DPTA		
Industry Development	D.4	Develop a training programme that supports the development of a new approach to guiding at key heritage sites throughout the Dingle Peninsula.	ST - MT	KETB ITT	OPW UnG		
Industry Development	D.5	Develop a Wellbeing focussed training and enterprise programme to create awareness of the scope and definition of local Wellbeing opportunities presented by the natural assets of the area and stimulate wellness related enterprise development.	ST	KETB ITT	UnG FI LEO		
Industry Development	D.6	Organise Dingle Peninsula wide industry familiarisation trips to build relationships between providers, to build awareness of what's on offer, and to reveal connections and partnership opportunities between tourism providers.	ST	DPTA	FI UnG IHF LC		
Industry Development	D.7	Examine the potential to locate a unique hospitality training facility on the Dingle Peninsula that incorporates both a hospitality staff training facility and visitor experience modelled on existing national models delivered by Education and Training Boards.	LT	КЕТВ	ITT LEO		
Industry Development	D.8	Examine ways to support the Dingle Peninsula Western Massachusetts Diaspora Association which aims to set up a recip- rocal marketing and promotional platform for both destinations on either side of the Atlantic. This will give the Dingle Peninsula (and Kerry) a base from which to promote the region into New England and the Mid Atlantic Region of New York State, City and New Jersey. This will have cultural, educa- tional, tourism and artisan opportunities.	ST	DPTA	FI LEO OK KCC UnG		

#### SEA Commentary:

The assessment of the Plan's Catalyst Projects against Strategic Environmental Objectives (SEOs B1, B2, B3, PHH1, S1, W1, W2, W3, AC1, M1, M2, M3, CH1, CH2 and L1) is consistent with the:

- Environmental effects detailed under subsections 8.2 to 8.4; and
- Assessments of the selected alternatives for the Plan provided at Section 7 of this report.

Implementing the VEDP will involve Fáilte Ireland helping to facilitate, promote, support and coordinate stakeholders (including local authorities, other government agencies, tourism operators, communities and visitors) in their activities in a way that is consistent with existing and emerging plans that have been subject to environmental assessment. The VEDP does not provide consent, establish a framework for granting consent or contribute towards a framework for granting consent. The VEDP is situated alongside a hierarchy of statutory documents setting out public policy for, among other things, land use development, tourism, infrastructure, sustainable development, environmental protection and environmental management. These other existing policies, plans etc. have been subject to their own environmental assessment processes, as relevant, and form the decision-making and consent-granting framework.

The SEA process that has been undertaken alongside the preparation of the Plan has brought about various changes to the emerging Plan through an iterative process. These measures are reproduced under Section 9 "Mitigation Measures" of this SEA Environmental Report. By integrating all SEA recommendations into the Plan, Fáilte Ireland is helping to ensure that:

• The potential significant adverse effects of implementing the Plan, in combination with implementation of other provisions from the Plan and other plans, programmes, etc., are avoided, reduced or offset; and

• The beneficial environmental effects of implementing the Plan, in combination with implementation of other provisions from the Plan and other plans, programmes, etc., are maximised.

These actions will contribute towards positive environmental effects (see Table 8.3) through:

- Sustainable development, environmental protection, environmental management (e.g. Action C.2 "models of best practice to monitor
  and manage sustainable tourism... sustainable destination management profiling opportunities such as Sustainable Destination
  Awards", Action C.3 "sustainable and responsible tourism", Action C.7 "Outdoor Learning Centre for Biodiversity and Natural
  heritage", Action C.9 "Local Link the Dingle peninsula bus service" and Action C.11 "electronic tourist information signs");
- Regionality (dispersal of visitors throughout the area and greater use of capacity management principles, e.g. Action C.1 "spread across the peninsula" and Action D.6 "peninsula wide"); and
- Visitor management (e.g. Action C.2 "models of best practice to monitor and manage sustainable tourism" and Action C.11 "electronic tourist information signs").

The actions will also contribute towards the promotion of new experiences – including those relating to land use activities and developments – and would be likely to contribute towards an increase in the number and dwell time of visitors (and associated potential adverse effects – see Table 8.3) to the Dingle Peninsula. New built developments and increases in the number and dwell time of visitors would continue to be planned for, mitigated and consented through the existing statutory planning and consent framework. The mitigation of potential adverse effects arising (see Table 8.3) would also be contributed towards by additional VEDP measures, including those relating to infrastructure capacity, visitor management and green infrastructure and ecosystem services. Any amendment to the VEDP or integration of VEDP provisions into other Plans, Programmes etc. would have to be subject to Screening for SEA and AA processes and full assessments as relevant.

## **Section 9 Mitigation Measures**

#### 9.1 Introduction

Mitigation measures are measures envisaged to prevent, reduce and, as fully as possible, offset any significant adverse impacts on the environment of implementing the Plan. Various environmental sensitivities and issues have been communicated to Fáilte Ireland through the SEA and Appropriate Assessment (AA) processes.

By integrating all SEA and AA recommendations into the Plan<sup>68</sup>, Fáilte Ireland is helping to ensure that:

- The potential significant adverse effects of implementing the Plan, in combination with implementation of other provisions from the Plan and other plans, programmes, etc., are avoided, reduced or offset; and
- The beneficial environmental effects of implementing the Plan, in combination with implementation of other provisions from the Plan and other plans, programmes, etc., are maximised.

Mitigation was achieved through the following:

- Establishing the status of the Plan and its interrelationship with the Statutory Decision-Making and Consent-Granting Framework<sup>69</sup>; and
- Integrating Requirements for Environmental Compliance into the Plan<sup>70</sup>.

# 9.2 Establishing the status of the Plan and its interrelationship with the Statutory Decision-Making and Consent-Granting Framework<sup>71</sup>

The SEA team worked with the Plan-preparation team at Fáilte Ireland in order to help establish the status of the Plan and its interrelationship with the Statutory Decision-Making and Consent-Granting Framework.

Implementing the VEDP will involve Fáilte Ireland helping to facilitate, promote, support and coordinate stakeholders (including local authorities, other government agencies, tourism operators, communities and visitors) in their activities in a way that is consistent with existing and emerging plans that have been subject to environmental assessment. **The VEDP does not provide consent, establish a framework for granting consent or contribute towards a framework for granting consent.** 

The VEDP is situated alongside a hierarchy of statutory documents setting out public policy for, among other things, land use development, tourism, infrastructure, sustainable development, environmental protection and environmental management. These other existing policies, plans etc. have been subject to their own environmental assessment processes, as relevant, and form the decision-making and consent-granting framework.

The National Planning Framework (NPF) sets out Ireland's planning policy direction for the next 22 years. The NPF is to be implemented through Regional Spatial and Economic Strategies (RSESs) and lower tier Development Plans and Local Area Plans. The RSES for the Southern Region (that includes the area to which the VEDP relates) sets out objectives relating tourism development, that have been subject to environmental assessment, including those relating to: enhancing provision of tourism and leisure amenity; promoting tourism activity; developing a road network and public transport services,

CAAS for Fáilte Ireland 75

-

<sup>&</sup>lt;sup>68</sup> All recommendations made by the SEA and AA processes either have already been integrated into the Plan that is being placed on public display or shall be integrated into the Plan in advance of adoption.

<sup>&</sup>lt;sup>69</sup> This framework includes various environmental requirements.

<sup>&</sup>lt;sup>70</sup> These requirements include those that have arisen through the SEA and/or AA processes.

<sup>&</sup>lt;sup>71</sup> This framework includes various environmental requirements.

facilitating improved visitor access and longer dwell times; developing walking and cycling trails, opening greater accessibility to the marine and countryside environment by sustainable modes; and facilitating appropriate tourism development, including that relating to greenways, blueways and peatlands. When adopted, the RSES will inform the review of existing, assessed lower-tier Development Plans and Local Area Plans, which already include various provisions relating to land use, tourism and infrastructure. Such reviews will also be subject to environmental assessments.

Implementation of the VEDP shall be consistent with and conform with the NPF, RSES and lower-tier land use plans, including provisions relating to sustainable development, environmental protection and environmental management that have been integrated into these documents including through SEA and AA processes. In order to be realised, projects included in the VEDP (in a similar way to other projects from any other sector) will have to comply, as relevant, with various legislation, policies, plans and programmes (including requirements for lower-tier Appropriate Assessment, Environmental Impact Assessment and other licencing requirements as appropriate) that form the statutory decision-making and consent-granting framework, of which the VEDP is not part and does not contribute towards.

Figure 9.1 provides a schematic of the relationship between Visitor Experience Development Plans and the existing Statutory Decision-Making and Consent-Granting Framework. Also indicated is the hierarchy of accompanying environmental assessment in force. Note that the Overall Findings of this SEA are provided under Section 8.2 of this SEA Environmental Report.

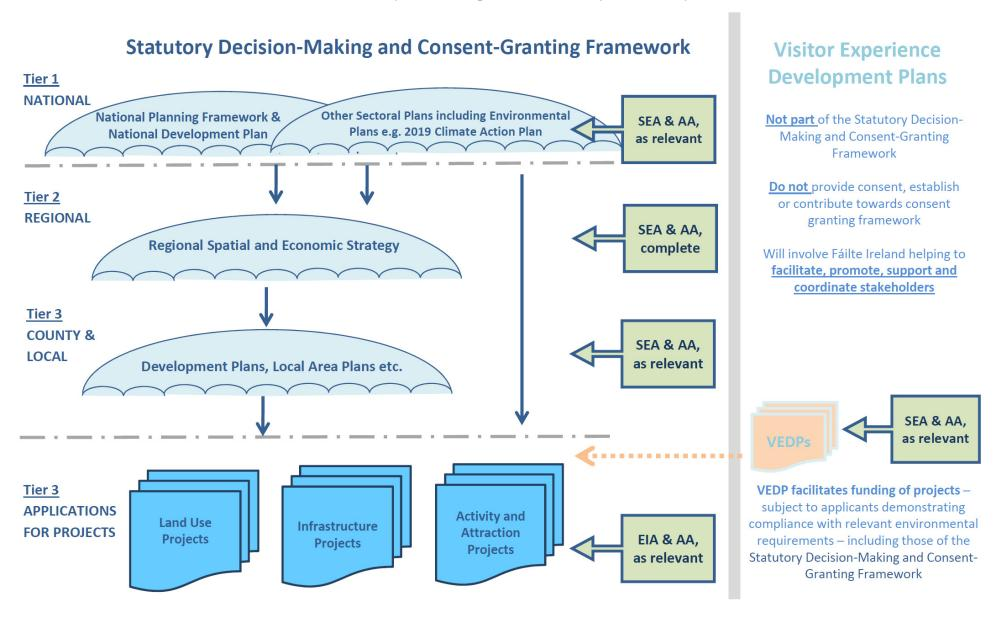


Figure 9.1 Statutory Decision-Making and Consent-Granting Framework, VEDPs and Environmental Assessment Requirements

## 9.3 Integrating Requirements for Environmental Protection and Management into the Plan<sup>72</sup>

The SEA and AA team worked with the Plan-preparation team at Fáilte Ireland in order to integrate requirements for environmental protection and management into the Plan.

Fáilte Ireland provides funding for sustainable tourism projects that emerge as part of specific, competitive, themed and time-bound grant schemes or as part of wider strategic partnerships. These include projects relating to land use, infrastructural development and land use activities and attractions. Reference made to such projects included in the Plan does not guarantee funding. While funding is provided to certain projects, Fáilte Ireland is not the developer.

In order to achieve funding (including promotion) for land use or infrastructural development or land use activities from Fáilte Ireland, Fáilte Ireland's stakeholders shall be required to demonstrate compliance<sup>73</sup> with measures relating to sustainable development, environmental protection and environmental management contained within the following Fáilte Ireland published documents:

- Wild Atlantic Way Operational Programme Appendix 5 "Site Maintenance Guidelines" and other relevant measures from the Fáilte Ireland visitor and habitat management guidelines series (and any subsequent replacements); and
- Wild Atlantic Way Operational Programme Appendix 6 "Environmental Management for Local Authorities and Others" (and any subsequent replacements).

In order to be realised, projects included in the VEDP (in a similar way to other projects from any other sector) will have to comply, as relevant, with various legislation, policies, plans and programmes (including requirements for lower-tier Appropriate Assessment, Environmental Impact Assessment and other licencing requirements as appropriate) that form the statutory decision-making and consent-granting framework, of which the VEDP is not part and does not contribute towards. Such legislation, policies, plans and programmes include:

- Requirements for lower-tier environmental assessment, including EIA and AA;
- The Kerry County Development Plan, including various provisions relating to sustainable development, environmental protection and environmental management<sup>74</sup>; and
- The Climate Action Plan 2019, the National Climate Change Adaptation Framework (2018 and any subsequent versions) and the National Mitigation Plan (2017 and any subsequent versions)<sup>75</sup>.

#### **Infrastructure Capacity**<sup>76</sup>

With respect to infrastructural capacity (including drinking water, wastewater, waste and transport) the potential impact on existing infrastructure as well as the potential environmental effects of a likely increase in tourism-related traffic volumes along any routes resulting from the relevant initiative shall be considered and mitigated as appropriate, where relevant. The promotion of developing visitor friendly infrastructure where it is required will also be encouraged.

#### Visitor Management<sup>77</sup>

Those receiving funding shall seek to manage any increase in visitor numbers and/or any change in visitor behaviour in order to avoid significant effects including loss of habitat and disturbance, including ensuring that new projects are a suitable distance from ecological sensitivities.

<sup>&</sup>lt;sup>72</sup> These requirements include those that have arisen through the SEA and/or AA processes.

<sup>&</sup>lt;sup>73</sup> Demonstration of compliance may be supported by monitoring undertaken by the beneficiary.

<sup>&</sup>lt;sup>74</sup> For more information please refer to Appendix II of this report or the website of the relevant public authority.

<sup>&</sup>lt;sup>75</sup> For more information please refer to Section 4.10 and/or

Appendix II of this report or the website of the relevant public authority.

<sup>&</sup>lt;sup>76</sup> This requirement has arisen through the SEA and/or AA processes.

<sup>&</sup>lt;sup>77</sup> This requirement has arisen through the SEA and/or AA processes.

Extensive research by Fáilte Ireland has shown improved environmental outcomes (including improved attainment of conservation objectives) in areas with visitor management strategies. Visitor management strategies will be required for proposed plans, programmes and projects that are to receive funding as relevant and appropriate.

#### **Green Infrastructure and Ecosystem Services**<sup>78</sup>

Those receiving funding shall contribute towards the maintenance of existing green infrastructure and its ecosystem services, taking into account the output of the Mapping and Assessment of Ecosystem Services project being undertaken by the NPWS. Proposals for the development of any green infrastructure should demonstrate the synergies that can be achieved with regard to the: provision of open space amenities; sustainable management of water; protection and management of biodiversity; protection of cultural heritage; and protection of protected landscape sensitivities.

CAAS for Fáilte Ireland 79

-

 $<sup>^{78}</sup>$  This requirement has arisen through the SEA and/or AA processes.

## **Section 10 Monitoring Measures**

#### 10.1 Introduction

The SEA Directive requires that the significant environmental effects of the implementation of plans and programmes are monitored. This section details the measures that have been selected in order to monitor the likely significant effects of implementing relevant Fáilte Ireland Plans, Programmes, etc.

Monitoring can demonstrate the positive effects facilitated by the Plan and can enable, at an early stage, the identification of unforeseen adverse effects and the undertaking of appropriate remedial action.

The occurrence of persistent significant adverse environmental effects which are directly attributable to tourism would necessitate consideration of the effects in the context of the Plan and a possible review of part(s) of the Plan.

## 10.2 Indicators and Targets

Monitoring is based around indicators that allow quantitative measures of trends and progress over time relating to the Strategic Environmental Objectives identified in Section 5 and used in the evaluation. Each indicator to be monitored is accompanied by the target(s) that were identified with regard to the relevant strategic actions.

Table 10.1 overleaf shows the current indicators and targets that have been selected for monitoring the likely significant environmental effects of implementing relevant Fáilte Ireland Plans, Programmes, etc. These monitoring measures are updated on an ongoing basis.

Monitoring is an ongoing process and the programme allows for flexibility and further refinement of indicators and targets.

#### 10.3 Sources

Confirmation of compliance with relevant environmental measures (see Section 9) will be a source of information for the Monitoring Programme. This documentation may include monitoring undertaken by beneficiaries to demonstrate compliance with the environmental requirements.

Other existing monitoring sources will be used, including:

- Information gathered through existing Fáilte
  Ireland environmental monitoring programmes
  (and any subsequent replacements), including
  the Monitoring Programme for the Wild Atlantic
  Way, a sub-programme of which will be extended
  to/reported on for the Dingle Peninsula VEDP
  area in order to monitor any effects of visitors
  (see Section 4.6.3);
- Sources maintained by Kerry County Council (such as those arising from the SEA of land use plans) and the relevant authorities e.g. the Environmental Protection Agency, the National Parks and Wildlife Service and the Central Statistics Office; and
- Lower-tier environmental assessment and decision making – including a review of project approvals granted and associated documents – will also be utilised as part of the Monitoring Programme.

## 10.4 Reporting and Responsibility

Reporting on environmental monitoring will address the indicators set out below. Fáilte Ireland is responsible for the ongoing review of indicators and targets, collating existing relevant monitored data, the preparation of monitoring evaluation report(s), the publication of these reports and, if necessary, the carrying out of corrective action, in combination with the relevant authorities.

Environmental monitoring for the VEDP and other existing/future Fáilte Ireland plans, programmes, etc. may be undertaken and reported on at the same time. The findings of monitoring will be reported on periodically with frequencies to be determined during implementation.

Table 10.1 Selected Indicators, Targets and Monitoring Sources

Environmental Component	ected Indicators, Targets and Moni Indicators	Targets	Source and (where available) Frequency
Biodiversity, Flora and Fauna	B1: Conservation status of habitats and species as assessed under Article 17 of the Habitats Directive  B2: Percentage loss of functional connectivity without remediation resulting from Plan	B1: Maintenance of favourable conservation status for all habitats and species protected under National and International legislation to be unaffected by implementation of the Plan <sup>79</sup> B2: No significant ecological networks or parts thereof which provide functional connectivity to be lost without remediation resulting from the Plan	<ul> <li>Documentation demonstrating compliance with "Requirements for Environmental Protection and Management" – see Section 9</li> <li>Lower tier environmental assessment and decision making by local authorities</li> <li>SEA Monitoring Programme reports for the land use plans of relevant local authorities (as required, monitoring reports published on various timescales and frequencies)</li> <li>Department of Culture, Heritage and the Gaeltacht report of the implementation of the measures contained in the Habitats Directive - as required by Article 17 of the Directive (every 6 years)</li> </ul>
	B3i: Number of significant impacts on relevant habitats, species, environmental features or other sustaining resources in designated sites including Wildlife Sites resulting from the Plan B3ii: Number of significant impacts on the	B3i: Avoid significant impacts on relevant habitats, species, environmental features or other sustaining resources in designated sites including Wildlife Sites resulting from the Plan  B3ii: No significant impacts on the	<ul> <li>Department of Culture, Heritage and the Gaeltacht's National Monitoring Report for the Birds Directive under Article 12 (every 3 years)</li> <li>Consultations with the NPWS</li> <li>CORINE mapping resurvey (every c. 5 years)</li> <li>Input from any other existing or replacement Fáilte Ireland monitoring programmes</li> </ul>
	protection of listed species	protection of listed species resulting from the Plan	
Population and Human Health	PHH1: Occurrence (any) of a spatially concentrated deterioration in human health arising from environmental factors resulting from the Plan, as identified by the Health Service Executive and Environmental Protection Agency	PHH1: No spatial concentrations of health problems arising from environmental factors as a result the Plan	<ul> <li>Documentation demonstrating compliance with "Requirements for Environmenta Protection and Management" – see Section 9</li> <li>Lower tier environmental assessment and decision making by local authorities</li> <li>SEA Monitoring Programme reports for the land use plans of relevant loca authorities (as required, monitoring reports published on various timescales and frequencies)</li> <li>Consultations with the HSE and EPA</li> <li>Input from any other existing or replacement Fáilte Ireland monitoring programmes</li> </ul>
Soil	S1: Artificial surfaces land cover extent	S1: Contribute towards the target of the National Planning Framework's SEA (2018) to "Maintain built surface cover nationally to below the EU average of 4%."	<ul> <li>Documentation demonstrating compliance with "Requirements for Environmenta Protection and Management" – see Section 9</li> <li>Lower tier environmental assessment and decision making by local authorities</li> <li>SEA Monitoring Programme reports for the land use plans of relevant loca authorities (as required, monitoring reports published on various timescales and frequencies)</li> <li>CORINE mapping resurvey (every c. 5 years)</li> <li>Input from any other existing or replacement Fáilte Ireland monitoring programmes</li> </ul>

<sup>&</sup>lt;sup>79</sup> Except as provided for in Article 6(4) of the Habitats Directive, viz. There must be: (a) No alternative solution available; (b) Imperative reasons of overriding public interest for the programme to proceed; and (c) Adequate compensatory measures in place.

Environmental Component	Indicators	Targets	Source and (where available) Frequency
Water	W1i: Classification of Overall Status (comprised of ecological and chemical status) under the European Communities Environmental Objectives (Surface Waters) Regulations 2009 (SI No. 272 of 2009)  W1ii: Mandatory and Guide values as set by the EU Bathing Water Directive and transposing Bathing Water Quality Regulations (SI No. 79 of 2008)  W2: Interactions with Groundwater Quality Standards and Threshold Values under Directive 2006/118/EC resulting from development adhering to the Plan  W3: Compliance of relevant lower tier assessments and decision making with the Flood Risk Management Guidelines	W1i: No deterioration in the status of any surface water or adverse effect upon the ability of any surface water to achieve 'good status' as a result of the Plan  W1ii: No deterioration in the value of bathing waters or adverse effect upon the ability of any bathing water to achieve Mandatory values and, where possible, Guide values as a result of the Plan  W2: Not to affect the ability of groundwaters to comply with Groundwater Quality Standards and Threshold Values under Directive 2006/118/EC, subject to exemptions provided for by Article 4 of the WFD  W3: For lower tier assessments and decision making to comply with the Flood Risk Management Guidelines	<ul> <li>Documentation demonstrating compliance with "Requirements for Environmental Protection and Management" – see Section 9</li> <li>Lower tier environmental assessment and decision making by local authorities</li> <li>Data issued under the Water Framework Directive Monitoring Programme for Ireland (multi-annual)</li> <li>EPA The Quality of Bathing Water in Ireland reports</li> <li>SEA Monitoring Programme reports for the land use plans of relevant local authorities (as required, monitoring reports published on various timescales and frequencies)</li> <li>Input from any other existing or replacement Fáilte Ireland monitoring programmes</li> </ul>
Air and Climatic Factors	AC1: Demonstration of compliance with provisions relating to climate adaptation and mitigation have been integrated into the Plan.	C1: To maximise the amount of measures relating to climate adaptation and mitigation being implemented	<ul> <li>Documentation demonstrating compliance with "Requirements for Environmental Protection and Management" – see Section 9</li> <li>Lower tier environmental assessment and decision making by local authorities</li> <li>SEA Monitoring Programme reports for the land use plans of relevant local authorities (as required, monitoring reports published on various timescales and frequencies)</li> <li>Input from any other existing or replacement Fáilte Ireland monitoring programmes</li> </ul>
Material Assets	M1: Number of instances whereby additional tourists are directed by beneficiaries of funding towards areas in the Plan area where adequate and appropriate critical infrastructure with sufficient capacity is unavailable  M2: Number of significant adverse effects on the use of or access to public assets and infrastructure  M3: Preparation and implementation of construction and environmental management plans	M1: No instances whereby additional tourists are directed by beneficiaries of funding towards areas in the Plan area where adequate and appropriate critical infrastructure with sufficient capacity that does not present a danger to human health are unavailable  M2: No significant adverse effects on the use of or access to public assets and infrastructure  M3: For construction and environmental management plans to be prepared and implemented for relevant projects	<ul> <li>Documentation demonstrating compliance with "Requirements for Environmental Protection and Management" – see Section 9</li> <li>Lower tier environmental assessment and decision making by local authorities</li> <li>SEA Monitoring Programme reports for the land use plans of relevant local authorities (as required, monitoring reports published on various timescales and frequencies)</li> <li>Consultations with the partners such as the EPA, Irish Water and/or Kerry County Council</li> <li>Input from any other existing or replacement Fáilte Ireland monitoring programmes</li> </ul>

Environmental Component	Indicators	Targets	Source and (where available) Frequency
Cultural Heritage	CH1: Percentage of entries to the Record of Monuments and Places protected from significant adverse effects arising from the Plan	CH1: No unauthorised adverse effects on archaeological heritage resulting from implementation of the Plan	<ul> <li>Documentation demonstrating compliance with "Requirements for Environmental Protection and Management" – see Section 9</li> <li>Lower tier environmental assessment and decision making by local authorities</li> <li>SEA Monitoring Programme reports for the land use plans of relevant local authorities (as required, monitoring reports published on various timescales and frequencies)</li> <li>Input from any other existing or replacement Fáilte Ireland monitoring programmes</li> </ul>
	CH2: Percentage of entries to the Records of Protected Structures and Architectural Conservation Areas and their context protected from significant adverse effects arising from the Plan	CH2: No unauthorised adverse effects on architectural heritage resulting from implementation of the Plan	<ul> <li>Documentation demonstrating compliance with "Requirements for Environmental Protection and Management" – see Section 9</li> <li>Lower tier environmental assessment and decision making by local authorities</li> <li>SEA Monitoring Programme reports for the land use plans of relevant local authorities (as required, monitoring reports published on various timescales and frequencies)</li> <li>Input from any other existing or replacement Failte Ireland monitoring programmes</li> </ul>
Landscape	L1: Number of unmitigated conflicts with the appropriate protection of statutory designations relating to the landscape, including those included in the land use plans of Kerry County Council	L1: No unmitigated conflicts with the appropriate protection of statutory designations relating to the landscape, including those included in the land use plans of Kerry County Council	<ul> <li>Documentation demonstrating compliance with "Requirements for Environmental Protection and Management" – see Section 9</li> <li>Lower tier environmental assessment and decision making by local authorities</li> <li>SEA Monitoring Programme reports for the land use plans of relevant local authorities (as required, monitoring reports published on various timescales and frequencies)</li> <li>Input from any other existing or replacement Fáilte Ireland monitoring programmes</li> </ul>

## **Appendix I SEA Determination**

### **SEA Determination**

#### Strategic Environmental Assessment (SEA) Screening Determination

#### for the:

#### **Draft Dingle Peninsula Visitor Experience Development Plan**

Article 3 para. 2 of the SEA Directive<sup>1</sup>, introduced the requirement that SEA be carried out on plans and programmes, or modifications to these:

- a) which are prepared for agriculture, forestry, fisheries, energy, industry, transport, waste management, water management, telecommunications, tourism, town and country planning or land use and which set the framework for future development consent of projects listed in Annexes I and II to the EIA Directive<sup>2</sup>, or
- b) which, in view of the likely effect on sites, have been determined to require an assessment pursuant to Article 6 or 7 of the Habitats Directive<sup>3</sup> i.e. the Directive requires that SEA is undertaken where Stage 2 Appropriate Assessment (AA)<sup>4</sup> is being undertaken on plans, programmes etc.

The tourism sector Plan does not contribute towards the framework for future development consent of projects listed in Annexes I and II to the EIA Directive and does not contain provisions or define rules that must be complied with when administrative consent of other projects is being granted.

The Plan does, however, fall under the definition of a "plan" contained within the Birds and Natural Habitats Regulations 2011 (as amended) and therefore must be screened for the need to undertake AA. The Screening for AA has found that the Plan has the potential, if unmitigated, to affect the ecological integrity European Sites and that measures to ensure that potential effects are avoided are required. Taking into account the requirements of the Habitats Directive and recent case law (including, European Court of Justice Judgement C323-17), Stage 2 AA must therefore be carried out for the Plan. As Stage 2 AA is being undertaken on the Plan, SEA must also be undertaken for this Plan - see requirement at b) above.

This determination has been made having regard to the European Communities (Environmental Assessment of Certain Plans and Programmes) Regulations 2004 (Statutory Instrument Number (SI No. 435 of 2004), as amended by the European Communities (Environmental Assessment of Certain Plans and Programmes) (Amendment) Regulations 2011 (SI No. 200 of 2011).

Signatory:

Date: 04.11.19

ben Well

<sup>&</sup>lt;sup>1</sup> Directive 2001/42/EC of the European Parliament and of the Council of Ministers, of 27<sup>th</sup> June 2001, on the Assessment of the Effects of Certain Plans and Programmes on the Environment

<sup>&</sup>lt;sup>2</sup> Directive 2011/92/EU of the European Parliament and of the Council of 13 December 2011, on the assessment of the effects of certain public and private projects on the environment (codification), as amended by Directive 2014/52/EU

<sup>&</sup>lt;sup>3</sup> Council Directive 92/43/EEC of 21 May 1992 on the conservation of natural habitats and of wild fauna and flora

<sup>&</sup>lt;sup>4</sup> AA is provided for by the Habitats Directive and is a focused and detailed impact assessment of the implications of a strategic action or project, alone and in combination with other strategic actions and projects, on the integrity of a European Site in view of its conservation objectives.

## **Appendix II Relationship with Legislation and Other Plans and Programmes**

Legislation, Plan, etc.	Summary of high level aim/ purpose/ objective	Summary of lower level objectives, actions etc.	Relevance to the Plan
European Level	,		
SEA Directive (2001/42/EC)  EIA Directive (2011/92/EU as	Contribute to the integration of environmental considerations into the preparation and adoption of plans and programmes with a view to promoting sustainable development.     Provide for a high level of protection of the environment by carrying out an environmental assessment of plans and programmes which are likely to have significant effects on the environment.      Requires the assessment of the environmental effects	<ul> <li>Carry out and environmental assessment for plans or programmes referred to in Articles 2 to 4 of the Directive.</li> <li>Prepare an environmental report which identifies, describes and evaluates the likely significant effects on the environment of implementing the plan or programme and reasonable alternatives that consider the objectives and the geographical scope of the plan or programme.</li> <li>Consult with relevant authorities, stakeholders and public allowing sufficient time to make a submission.</li> <li>Consult other Member States where the implementation of a plan or programme is likely to have transboundary environmental effects.</li> <li>Inform relevant authorities and stakeholders on the decision to implement the plan or programme.</li> <li>Issue a statement to include requirements detailed in Article 9 of the Directive.</li> <li>Monitor and mitigate significant environmental effects identified by the assessment.</li> <li>All projects listed in Annex I are considered as having</li> </ul>	Implementation of the Plan needs to comply with all environmental legislation and align with and cumulatively contribute towards – in combination with other users and bodies and their plans etc. – the achievement of the objectives of the regulatory framework for environmental protection and management.
amended by 2014/52/EU)	<ul> <li>Requires the assessment of the environmental effects of public and private projects which are likely to have significant effects on the environment.</li> <li>Aims to assess and implement avoidance or mitigation measures to eliminate environmental effects, before consent is given of projects likely to have significant effects on the environment by virtue, inter alia, of their nature, size or location are made subject to a requirement for development consent and an assessment with regard to their effects. Those projects are defined in Article 4.</li> </ul>	<ul> <li>All projects listed in Annex I are considered as having significant effects on the environment and require an EIA.</li> <li>For projects listed in Annex II, a "screening procedure" is required to determine the effects of projects on the basis of thresholds/criteria or a case by case examination. This should take into account Annex III.</li> <li>The environmental impact assessment shall identify, describe and assess in an appropriate manner, in the light of each individual case and in accordance with Articles 4 to 12, the direct and indirect effects of a project on the following factors: human beings, fauna and flora, soil, water, air, climate and the landscape, material assets and the cultural heritage, the interaction between each factor.</li> <li>Consult with relevant authorities, stakeholders and public allowing sufficient time to make a submission before a decision is made.</li> </ul>	comply with all environmental legislation and align with and cumulatively contribute towards – in combination with other users and bodies and their plans etc. – the achievement of the objectives of the regulatory framework for environmental protection and management.
Habitats Directive (92/43/EEC)	<ul> <li>Promote the preservation, protection and improvement of the quality of the environment, including the conservation of natural habitats and of wild fauna and flora.</li> <li>Contribute towards ensuring biodiversity through the conservation of natural habitats and of wild fauna and flora.</li> <li>Maintain or restore to favourable conservation status, natural habitats and species of wild fauna and flora of community interest.</li> </ul>	<ul> <li>Propose and protect sites of importance to habitats, plant and animal species.</li> <li>Establish a network of European sites hosting the natural habitat types listed in Annex I and habitats of the species listed in Annex II, to enable the natural habitat types and the species' habitats concerned to be maintained or, where appropriate, restored at a favourable conservation status in their natural range.</li> <li>Carry out comprehensive assessment of habitat types and species present.</li> </ul>	Implementation of the Plan needs to comply with all environmental legislation and align with and cumulatively contribute towards – in combination with other users and bodies and their plans etc. – the achievement of the objectives of the regulatory framework for environmental protection and management.

Legislation, Plan, etc.	Summary of high level aim/ purpose/ objective	Summary of lower level objectives, actions etc.	Relevance to the Plan
	<ul> <li>Promote the maintenance of biodiversity, taking account of economic, social, cultural and regional requirements.</li> </ul>	<ul> <li>Establish a system of strict protection for the animal species and plant species listed in Annex IV.</li> </ul>	
Birds Directive (2009/147/EC)	<ul> <li>Conserve all species of naturally occurring birds in the wild state including their eggs, nests and habitats.</li> <li>Protect, manage and control these species and comply with regulations relating to their exploitation.</li> <li>The species included in Annex I shall be the subject of special conservation measures concerning their habitat in order to ensure their survival and reproduction in their area of distribution.</li> </ul>	<ul> <li>Preserve, maintain or re-establish a sufficient diversity and area of habitats for all the species of birds referred to in Annex 1.</li> <li>Preserve, maintain and establish biotopes and habitats to include the creation of protected areas (Special Protection Areas).</li> <li>Ensure the upkeep and management in accordance with the ecological needs of habitats inside and outside the protected zones, re-establish destroyed biotopes and creation of biotopes.</li> <li>Measures for regularly occurring migratory species not listed in Annex I is required as regards their breeding, moulting and wintering areas and staging posts along their migration routes. The protection of wetlands and particularly wetlands of international importance.</li> </ul>	Implementation of the Plan needs to comply with all environmental legislation and align with and cumulatively contribute towards – in combination with other users and bodies and their plans etc. – the achievement of the objectives of the regulatory framework for environmental protection and management.
EU Nitrates Directive (91/676/EC)	Reducing water pollution caused or induced by nitrates from agricultural sources and - preventing further such pollution.	Ireland's Nitrates Action Programme is designed to prevent pollution of surface waters and ground water from agricultural sources and to protect and improve water quality. Ireland's third NAP came into operation in 2014. Each Member State's NAP must include:  • a limit on the amount of livestock manure applied to the land each year  • set periods when land spreading is prohibited due to risk  • set capacity levels for the storage of livestock manure	Implementation of the Plan needs to comply with all environmental legislation and align with and cumulatively contribute towards – in combination with other users and bodies and their plans etc. – the achievement of the objectives of the regulatory framework for environmental protection and management.
EU Integrated Pollution Prevention Control Directive (2008/1/EC)	• The purpose of this Directive is to achieve integrated prevention and control of pollution arising from the activities listed in Annex I. It lays down measures designed to prevent or, where that is not practicable, to reduce emissions in the air, water and land from the abovementioned activities, including measures concerning waste, in order to achieve a high level of protection of the environment taken as a whole, without prejudice to Directive 85/337/EEC and other relevant Community provisions.	<ul> <li>The IPPC Directive is based on several principles:</li> <li>an integrated approach</li> <li>best available techniques,</li> <li>flexibility; and</li> <li>public participation</li> </ul>	Implementation of the Plan needs to comply with all environmental legislation and align with and cumulatively contribute towards – in combination with other users and bodies and their plans etc. – the achievement of the objectives of the regulatory framework for environmental protection and management.
EU Plant Protection (products) Directive 2009/127/EC	<ul> <li>The Directive aims at reducing the risks and impacts of pesticide use on human health and</li> <li>the environment by introducing different targets, tools and measures such as Integrated Pest</li> <li>Management (IPM) or National Action Plans (NAPs).</li> </ul>	<ul> <li>The Framework Directive applies to pesticides which are plant protection products.</li> <li>Regarding pesticide application equipment already in professional use, the Framework Directive introduces requirements for the inspection and maintenance to be carried out on such equipment.</li> </ul>	Implementation of the Plan needs to comply with all environmental legislation and align with and cumulatively contribute towards – in combination with other users and bodies and their plans etc. – the achievement of the objectives of the regulatory framework for environmental protection and management.

Legislation, Plan, etc.	Summary of high level aim/ purpose/ objective	Summary of lower level objectives, actions etc.	Relevance to the Plan
EU Renewables Directive (2009/28/EC)	<ul> <li>The Renewable Energy Directive establishes an overall policy for the production and promotion of energy from renewable sources in the EU.</li> <li>It requires the EU to fulfil at least 20% of its total energy needs with renewables by 2020 – to be achieved through the attainment of individual national targets.</li> <li>All EU countries must also ensure that at least 10% of their transport fuels come from renewable sources by 2020.</li> </ul>	<ul> <li>The Directive promotes cooperation amongst EU countries (and with countries outside the EU) to help them meet their renewable energy targets.</li> <li>The Directive specifies national renewable energy targets for each country, taking into account its starting point and overall potential for renewables.</li> <li>EU countries set out how they plan to meet these targets and the general course of their renewable energy policy in national renewable energy action plans.</li> <li>Progress towards national targets is measured every two years when EU countries publish national renewable energy progress reports.</li> </ul>	Implementation of the Plan needs to comply with all environmental legislation and align with and cumulatively contribute towards – in combination with other users and bodies and their plans etc. – the achievement of the objectives of the regulatory framework for environmental protection and management.
Indirect Land Use Change Directive (2012/0288(COD))	<ul> <li>Article 3(4) of Directive 2009/28/EC of the European Parliament and of the Council (3) requires Member States to ensure that the share of energy from renewable energy sources in all forms of transport in 2020 is at least 10 % of their final energy consumption.</li> <li>The blending of biofuels is one of the methods available for Member States to meet this target, and is expected to be the main contributor.</li> <li>Other methods available to meet the target are the reduction of energy consumption, which is imperative because a mandatory percentage target for energy from renewable sources is likely to become increasingly difficult to achieve sustainably if overall demand for energy for transport continues to rise, and the use of electricity from renewable energy sources.</li> </ul>	<ul> <li>Limit the contribution that conventional biofuels (with a risk of ILUC emissions) make towards attainment of the targets in the Renewable Energy Directive;</li> <li>Improve the greenhouse gas performance of biofuel production processes (reducing associated emissions) by raising the greenhouse gas saving threshold for new installations subject to protecting installations already in operation on 1st July 2014;</li> <li>Encourage a greater market penetration of advanced (low-ILUC) biofuels by allowing such fuels to contribute more to the targets in the Renewable Energy Directive than conventional biofuels;</li> <li>Improve the reporting of greenhouse gas emissions by obliging Member States and fuel suppliers to report the estimated indirect land-use change emissions of biofuels.</li> </ul>	Implementation of the Plan needs to comply with all environmental legislation and align with and cumulatively contribute towards – in combination with other users and bodies and their plans etc. – the achievement of the objectives of the regulatory framework for environmental protection and management.
Alternative Fuels Infrastructure Directive (2014/94/EU)	This Directive establishes a common framework of measures for the deployment of alternative fuels infrastructure in the Union in order to minimise dependence on oil and to mitigate the environmental impact of transport.	This Directive sets out minimum requirements for the building-up of alternative fuels infrastructure, including recharging points for electric vehicles and refuelling points for natural gas (LNG and CNG) and hydrogen, to be implemented by means of Member States' national policy frameworks, as well as common technical specifications for such recharging and refuelling points, and user information requirements.	Implementation of the Plan needs to comply with all environmental legislation and align with and cumulatively contribute towards – in combination with other users and bodies and their plans etc. – the achievement of the objectives of the regulatory framework for environmental protection and management.
EU Energy Efficiency Directive (2012/27/EU)	<ul> <li>Establishes a set of binding measures to help the EU reach its 20% energy efficiency target by 2020.</li> <li>Under the Directive, all EU countries are required to use energy more efficiently at all stages of the energy chain, from production to final consumption.</li> </ul>	<ul> <li>Energy distributors or retail energy sales companies have to achieve 1.5% energy savings per year through the implementation of energy efficiency measures</li> <li>EU countries can opt to achieve the same level of savings through other means, such as improving the efficiency of heating systems, installing double glazed windows or insulating roofs</li> <li>The public sector in EU countries should purchase energy efficient buildings, products and services</li> <li>Every year, governments in EU countries must carry out energy efficient renovations on at least 3% (by floor area) of the buildings they own and occupy</li> </ul>	Implementation of the Plan needs to comply with all environmental legislation and align with and cumulatively contribute towards – in combination with other users and bodies and their plans etc. – the achievement of the objectives of the regulatory framework for environmental protection and management.

Legislation, Plan, etc.	Summary of high level aim/ purpose/ objective	Summary of lower level objectives, actions etc.	Relevance to the Plan
		<ul> <li>Energy consumers should be empowered to better manage consumption. This includes easy and free access to data on consumption through individual metering</li> <li>National incentives for SMEs to undergo energy audits</li> <li>Large companies will make audits of their energy consumption to help them identify ways to reduce it</li> <li>Monitoring efficiency levels in new energy generation capacities.</li> </ul>	
EU Seveso Directive (2012/18/EU)	This Directive lays down rules for the prevention of major accidents which involve dangerous substances, and the limitation of their consequences for human health and the environment, with a view to ensuring a high level of protection throughout the Union in a consistent and effective manner.	<ul> <li>The Seveso Directive is well integrated with other EU policies, thus avoiding double regulation or other administrative burden. This includes the following related policy areas:</li> <li>Classification, labelling and packaging of chemicals;</li> <li>The Union's Civil Protection Mechanism;</li> <li>The Security Union Agenda including CBRN-E and Protection of critical infrastructure;</li> <li>Policy on environmental liability and on the protection of the environment through criminal law;</li> <li>Safety of offshore oil and gas operations.</li> </ul>	Implementation of the Plan needs to comply with all environmental legislation and align with and cumulatively contribute towards – in combination with other users and bodies and their plans etc. – the achievement of the objectives of the regulatory framework for environmental protection and management.
European Union Biodiversity Strategy to 2020	<ul> <li>Aims to halt or reverse biodiversity loss and speed up the EU's transition towards a resource efficient and green economy.</li> <li>Halting the loss of biodiversity and the degradation of ecosystem services in the EU by 2020, and restoring them in so far as feasible.</li> </ul>	Outlines six targets and twenty actions to aid European Union in halting the loss to biodiversity and eco-system services.      The six targets cover:         Full implementation of EU nature legislation to protect biodiversity         Maintaining, enhancing and protecting for ecosystems, and green infrastructure         Ensuring sustainable agriculture, and forestry         Sustainable management of fish stocks         Reducing invasive alien species         Addressing the global need to contribute towards averting global biodiversity loss	Implementation of the Plan needs to comply with all environmental legislation and align with and cumulatively contribute towards – in combination with other users and bodies and their plans etc. – the achievement of the objectives of the regulatory framework for environmental protection and management.
EU Green Infrastructure Strategy	Aims to create a robust enabling framework in order to promote and facilitate Green Infrastructure (GI) projects.	<ul> <li>Promoting GI in the main EU policy areas.</li> <li>Supporting EU-level GI projects.</li> <li>Improving access to finance for GI projects.</li> <li>Improving information and promoting innovation.</li> </ul>	Implementation of the Plan needs to comply with all environmental legislation and align with and cumulatively contribute towards – in combination with other users and bodies and their plans etc. – the achievement of the objectives of the regulatory framework for environmental protection and management.
UN Kyoto Protocol (2 <sup>nd</sup> Kyoto Period), the Second European Climate Change Programme (ECCP II), Paris climate conference (COP21) 2015 (Paris Agreement)	The UN Kyoto Protocol set of policy measures to reduce greenhouse gas emissions.  The Second European Climate Change Programme (ECCP II) aims to identify and develop all the necessary elements of an EU strategy to implement the Kyoto Protocol.  At the Paris climate conference (COP21) in December 2015, 195 countries adopted the first-ever universal, legally	<ul> <li>The Kyoto Protocol is implemented through the European Climate Change Programme (ECCP II).</li> <li>EU member states implement measures to improve on or compliment the specified measures and policies arising from the ECCP.</li> <li>Under COP21, governments agreed to come together every 5 years to set more ambitious targets as required by science; report to each other and the public on how well they are doing to implement their targets; track progress towards the</li> </ul>	Implementation of the Plan needs to comply with all environmental legislation and align with and cumulatively contribute towards – in combination with other users and bodies and their plans etc. – the achievement of the objectives of the regulatory framework for

Legislation, Plan, etc.	Summary of high level aim/ purpose/ objective	Summary of lower level objectives, actions etc.	Relevance to the Plan
	binding global climate deal. The agreement sets out a global action plan to put the world on track to avoid dangerous climate change by limiting global warming to well below 2°C.	long-term goal through a robust transparency and accountability system.	environmental protection and management.
EU 2020 Climate and Energy Package	<ul> <li>Binding legislation which aims to ensure the European Union meets its climate and energy targets for 2020.</li> <li>Aims to achieve a 20% reduction in EU greenhouse gas emissions from 1990 levels.</li> <li>Aims to raise the share of EU energy consumption produced from renewable resources to 20%.</li> <li>Achieve a 20% improvement in the EU's energy efficiency.</li> </ul>	Four pieces of complimentary legislation:  Reform of the EU Emissions Trading System (EU ETS) to include a cap on emission allowances in addition to existing system of national caps.  Member States have agreed national targets for non-EU ETS emissions from countries outside the EU.  Meet the national renewable energy targets of 16% for Ireland by 2020.  Preparing a legal framework for technologies in carbon capture and storage.	Implementation of the Plan needs to comply with all environmental legislation and align with and cumulatively contribute towards – in combination with other users and bodies and their plans etc. – the achievement of the objectives of the regulatory framework for environmental protection and management.
EU 2030 Framework for Climate and Energy	<ul> <li>EU-wide targets and policy objectives for the period between 2020 and 2030 that has been agreed by European countries.</li> <li>Targets include a 40% cut in greenhouse gas emissions compared to 1990 levels, at least a 27% share of renewable energy consumption and at least 27% energy savings compared with the business-asusual scenario.</li> </ul>	<ul> <li>To meet the targets, the European Commission has proposed the following policies for 2030:</li> <li>A reformed EU emissions trading scheme (ETS).</li> <li>New indicators for the competitiveness and security of the energy system, such as price differences with major trading partners, diversification of supply, and interconnection capacity between EU countries.</li> <li>First ideas for a new governance system based on national plans for competitive, secure, and sustainable energy. These plans will follow a common EU approach. They will ensure stronger investor certainty, greater transparency, enhanced policy coherence and improved coordination across the EU.</li> </ul>	Implementation of the Plan needs to comply with all environmental legislation and align with and cumulatively contribute towards – in combination with other users and bodies and their plans etc. – the achievement of the objectives of the regulatory framework for environmental protection and management.
The Clean Air for Europe Directive (2008/50/EC) (EU Air Framework Directive)  Fourth Daughter Directive (2004/107/EC)	<ul> <li>The CAFE Directive merges existing legislation into a single directive (except for the fourth daughter directive).</li> <li>Sets new air quality objectives for PM<sub>2.5</sub> (fine particles) including the limit value and exposure related objectives.</li> <li>Accounts for the possibility to discount natural sources of pollution when assessing compliance against limit values.</li> <li>Allows the possibility for time extensions of three years (PM<sub>10</sub>) or up to five years (NO<sub>2</sub>, benzene) for complying with limit values, based on conditions and the assessment by the European Commission.</li> <li>The Fourth Daughter Directive lists pollutants, target values and monitoring requirements for the following: arsenic, cadmium, mercury, nickel and polycyclic aromatic hydrocarbons in ambient air.</li> </ul>	<ul> <li>Sets objectives for ambient air quality designed to avoid, prevent or reduce harmful effects on human health and the environment as a whole.</li> <li>Aims to assess the ambient air quality in Member States on the basis of common methods and criteria.</li> <li>Obtains information on ambient air quality in order to help combat air pollution and nuisance and to monitor long-term trends and improvements resulting from national and community measures.</li> <li>Ensures that such information on ambient air quality is made available to the public.</li> <li>Aims to maintain air quality where it is good and improving it in other cases.</li> <li>Aims to promote increased cooperation between the Member States in reducing air pollution.</li> </ul>	Implementation of the Plan needs to comply with all environmental legislation and align with and cumulatively contribute towards – in combination with other users and bodies and their plans etc. – the achievement of the objectives of the regulatory framework for environmental protection and management.
Noise Directive (2002/49/EC)	The Noise Directive - Directive 2002/49/EC relating to the assessment and management of environmental noise - is part of an EU strategy setting out to reduce the number of people affected by noise in the longer term and to provide	The Directive requires competent authorities in Member States to:  • Draw up strategic noise maps for major roads, railways, airports and agglomerations, using harmonised noise indicators and use these maps to assess the number of	Implementation of the Plan needs to comply with all environmental legislation and align with and cumulatively contribute towards – in combination with other users and

Legislation, Plan, etc.	Summary of high level aim/ purpose/ objective	Summary of lower level objectives, actions etc.	Relevance to the Plan
	a framework for developing existing Community policy on noise reduction from source.	<ul> <li>people which may be impacted upon as a result of excessive noise levels;</li> <li>Draw up action plans to reduce noise where necessary and maintain environmental noise quality where it is good; and</li> <li>Inform and consult the public about noise exposure, its effects, and the measures considered to address noise.</li> <li>The Directive does not set any limit value, nor does it prescribe the measures to be used in the action plans, which remain at the discretion of the competent authorities.</li> </ul>	bodies and their plans etc. – the achievement of the objectives of the regulatory framework for environmental protection and management.
Floods Directive (2007/60/EC)	<ul> <li>Establishes a framework for the assessment and management of flood risks</li> <li>Reduce adverse consequences for human health, the environment, cultural heritage and economic activity associated with floods in the Community</li> </ul>	<ul> <li>Assess all water courses and coast lines at risk from flooding through Flood Risk Assessment</li> <li>Prepare flood hazard maps and flood risk maps outlining the extent or potential of flooding and assets and humans at risk in these areas at River Basin District level (Article 3(2) (b)) and areas covered by Article 5(1) and Article 13(1) (b) in accordance with paragraphs 2 and 3.</li> <li>Implement flood risk management plans and take adequate and coordinated measures to reduce flood risk for the areas covered by the Articles listed above.</li> <li>Inform the public and allow the public to participate in planning process.</li> </ul>	Implementation of the Plan needs to comply with all environmental legislation and align with and cumulatively contribute towards – in combination with other users and bodies and their plans etc. – the achievement of the objectives of the regulatory framework for environmental protection and management.
Water Framework Directive (2000/60/EC)	<ul> <li>Establish a framework for the protection of water bodies to include inland surface waters, transitional waters, coastal waters and groundwater and their dependent wildlife and habitats.</li> <li>Preserve and prevent the deterioration of water status and where necessary improve and maintain "good status" of water bodies.</li> <li>Promote sustainable water usage.</li> <li>The Water Framework Directive repealed the following Directives:         <ul> <li>The Drinking Water Abstraction Directive</li> <li>Sampling Drinking Water Directive</li> <li>Exchange of Information on Quality of Surface Freshwater Directive</li> <li>Shellfish Directive</li> <li>Freshwater Fish Directive</li> <li>Groundwater (Dangerous Substances) Directive</li> <li>Dangerous Substances Directive</li> </ul> </li> </ul>	<ul> <li>Protect, enhance and restore all water bodies and meet the environmental objectives outlined in Article 4 of the Directive.</li> <li>Achieve "good status" for all waters.</li> <li>Manage water bodies based on identifying and establishing river basins districts.</li> <li>Involve the public and streamline legislation.</li> <li>Prepare and implement a River Basin Management Plan for each river basin districts identified and a Register of Protected Areas.</li> <li>Establish a programme of monitoring for surface water status, groundwater status and protected areas.</li> <li>Recover costs for water services.</li> </ul>	Implementation of the Plan needs to comply with all environmental legislation and align with and cumulatively contribute towards – in combination with other users and bodies and their plans etc. – the achievement of the objectives of the regulatory framework for environmental protection and management.
Groundwater Directive (2006/118/EC)	<ul> <li>Protect, control and conserve groundwater.</li> <li>Prevent the deterioration of the status of all bodies of groundwater.</li> <li>Implements measures to prevent and control groundwater pollution, including criteria for assessing good groundwater chemical status and criteria for the identification of significant and sustained upward trends and for the definition of starting points for trend reversals.</li> </ul>	<ul> <li>Meet minimum groundwater standards listed in Annex 1 of Directive.</li> <li>Meet threshold values adopted by national legislation for the pollutants, groups of pollutants and indicators of pollution which have been identified as contributing to the characterisation of bodies or groups of bodies of groundwater as being at risk, also taking into account Part B of Annex II.</li> </ul>	Implementation of the Plan needs to comply with all environmental legislation and align with and cumulatively contribute towards – in combination with other users and bodies and their plans etc. – the achievement of the objectives of the regulatory framework for environmental protection and management.

Legislation, Plan, etc.	Summary of high level aim/ purpose/ objective	Summary of lower level objectives, actions etc.	Relevance to the Plan
Drinking Water Directive (98/83/EC)	<ul> <li>Improve and maintain the quality of water intended for human consumption.</li> <li>Protect human health from the adverse effects of any contamination of water intended for human consumption by ensuring that it is wholesome and clean.</li> </ul>	<ul> <li>Set values applicable to water intended for human consumption for the parameters set out in Annex I.</li> <li>Set values for additional parameters not included in Annex I, where the protection of human health within national territory or part of it so requires. The values set should, as a minimum, satisfy the requirements of Article 4(1) (a).</li> <li>Implement all measures necessary to ensure that regular monitoring of the quality of water intended for human consumption is carried out, in order to check that the water available to consumers meets the requirements of this Directive and in particular the parametric values set in accordance with Article 5.</li> <li>Ensure that any failure to meet the parametric values set in accordance with Article 5 is immediately investigated in order to identify the cause.</li> <li>Ensure that the necessary remedial action is taken as soon as possible to restore its quality and shall give priority to their enforcement action.</li> <li>Undertake remedial action to restore the quality of the water where necessary to protect human health.</li> <li>Notify consumers when remedial action is being undertaken except where the competent authorities consider the noncompliance with the parametric value to be trivial.</li> </ul>	Implementation of the Plan needs to comply with all environmental legislation and align with and cumulatively contribute towards – in combination with other users and bodies and their plans etc. – the achievement of the objectives of the regulatory framework for environmental protection and management.
Urban Waste Water Treatment Directive (91/271/EEC)	<ul> <li>This Directive concerns the collection, treatment and discharge of urban waste water and the treatment and discharge of waste water from certain industrial sectors.</li> <li>The objective of the Directive is to protect the environment from the adverse effects of waste water discharges.</li> </ul>	<ul> <li>Urban waste water entering collecting systems shall before discharge, be subject to secondary treatment.</li> <li>Annex II requires the designation of areas sensitive to eutrophication which receive water discharges.</li> <li>Establishes minimum requirements for urban waste water collection and treatment systems in specified agglomerations to include special requirements for sensitive areas and certain industrial sectors.</li> </ul>	Implementation of the Plan needs to comply with all environmental legislation and align with and cumulatively contribute towards – in combination with other users and bodies and their plans etc. – the achievement of the objectives of the regulatory framework for environmental protection and management.
Environmental Liability Directive (2004/35/EC) as amended by Directive 2006/21/EC, Directive 2009/31/EC and Directive 2013/30/EU	Establish a framework of environmental liability based on the 'polluter-pays' principle, to prevent and remedy environmental damage.	<ul> <li>Relates to environmental damage caused by any of the occupational activities listed in Annex III, and to any imminent threat of such damage occurring by reason of any of those activities; damage to protected species and natural habitats caused by any occupational activities other than those listed in Annex III, and to any imminent threat of such damage occurring by reason of any of those activities, whenever the operator has been at fault or negligent.</li> <li>Where environmental damage has not yet occurred but there is an imminent threat of such damage occurring, the operator shall, without delay, take the necessary preventive measures.</li> <li>Where environmental damage has occurred the operator shall, without delay, inform the competent authority of all relevant aspects of the situation and take all practicable steps to immediately control, contain, remove or otherwise manage the relevant contaminants and/or any other damage</li> </ul>	Implementation of the Plan needs to comply with all environmental legislation and align with and cumulatively contribute towards – in combination with other users and bodies and their plans etc. – the achievement of the objectives of the regulatory framework for environmental protection and management.

Legislation, Plan, etc.	Summary of high level aim/ purpose/ objective	Summary of lower level objectives, actions etc.	Relevance to the Plan
		factors in order to limit or to prevent further environmental damage and adverse effects on human health or further impairment of services and the necessary remedial measures, in accordance with Article 7.  The operator shall bear the costs for the preventive and remedial actions taken pursuant to this Directive.  The competent authority shall be entitled to initiate cost recovery proceedings against the operator.  The operator may be required to provide financial security guarantees to ensure their responsibilities under the directive are met.  The Environmental Liability Directive has been amended through a number of Directives that are not of significant relevance to the SEA for the Guidelines. Implementation of the Environmental Liability Directive is contributed towards by a Multi-Annual Work Programme (MAWP) 'Making the Environmental Liability Directive more fit for purpose' that is updated annually to changing developments, growing knowledge and new needs.	
European Convention on the Protection of the Archaeological Heritage (Valletta 1992)	The aim of this (revised) Convention is to protect the archaeological heritage as a source of the European collective memory and as an instrument for historical and scientific study.	The Valletta Convention makes the conservation and enhancement of the archaeological heritage one of the goals of urban and regional planning policies. The Convention sets guidelines for the funding of excavation and research work and publication of research findings. It also deals with public access, in particular to archaeological sites, and educational actions to be undertaken to develop public awareness of the value of the archaeological heritage. It also constitutes an institutional framework for pan-European co-operation on the archaeological heritage, entailing a systematic exchange of experience and experts among the various States.	Implementation of the Plan needs to comply with all environmental legislation and align with and cumulatively contribute towards – in combination with other users and bodies and their plans etc. – the achievement of the objectives of the regulatory framework for environmental protection and management.
Convention of the Protection of the Architectural Heritage of Europe (Granada 1995)	The main purpose of the Convention is to reinforce and promote policies for the conservation and enhancement of Europe's heritage. It also affirms the need for European solidarity with regard to heritage conservation and is designed to foster practical cooperation among the Parties. It establishes the principles of "European co-ordination of conservation policies" including consultations regarding the thrust of the policies to be implemented.	<ul> <li>The reinforcement and promotion of policies for protecting and enhancing the heritage within the territories of the parties.</li> <li>The affirmation of European solidarity with regard to the protection of the heritage and the fostering of practical cooperation between states and regions.</li> </ul>	Implementation of the Plan needs to comply with all environmental legislation and align with and cumulatively contribute towards – in combination with other users and bodies and their plans etc. – the achievement of the objectives of the regulatory framework for environmental protection and management.
Council of Europe Framework Convention on the Value of Cultural Heritage for Society (Faro 2005)	<ul> <li>Cultural heritage is a group of resources inherited from the past which people identify, independently of ownership, as a reflection and expression of their constantly evolving values, beliefs, knowledge and traditions. It includes all aspects of the environment resulting from the interaction between people and places through time.</li> <li>A heritage community consists of people who value specific aspects of cultural heritage which they wish,</li> </ul>	<ul> <li>Recognise that rights relating to cultural heritage are inherent in the right to participate in cultural life, as defined in the Universal Declaration of Human Rights.</li> <li>Recognise individual and collective responsibility towards cultural heritage.</li> <li>Emphasise that the conservation of cultural heritage and its sustainable use have human development and quality of life as their goal.</li> </ul>	Implementation of the Plan needs to comply with all environmental legislation and align with and cumulatively contribute towards – in combination with other users and bodies and their plans etc. – the achievement of the objectives of the regulatory framework for environmental protection and management.

Legislation, Plan, etc.	Summary of high level aim/ purpose/ objective	Summary of lower level objectives, actions etc.	Relevance to the Plan
	within the framework of public action, to sustain and transmit to future generations.	<ul> <li>Take the necessary steps to apply the provisions of this Convention concerning the role of cultural heritage in the construction of a peaceful and democratic society.</li> <li>Greater synergy of competencies among all the public, institutional and private actors concerned.</li> </ul>	
European Landscape Convention 2000	The developments in agriculture, forestry, industrial and mineral production techniques, together with the practices followed in town and country planning, transport, networks, tourism and recreation, and at a more general level, changes in the world economy, have in many cases accelerated the transformation of landscapes. The Convention expresses a concern to achieve sustainable development based on a balanced and harmonious relationship between social needs, economic activity and the environment. It aims to respond to the public's wish to enjoy high quality landscapes.	<ul> <li>Promote protection, management and planning of landscapes.</li> <li>Organise European co-operation on landscape issues.</li> </ul>	Implementation of the Plan needs to comply with all environmental legislation and align with and cumulatively contribute towards – in combination with other users and bodies and their plans etc. – the achievement of the objectives of the regulatory framework for environmental protection and management.
The Seventh Environmental Action Programme (EAP) of the European Community (2013-2020)	It identifies three key objectives:  to protect, conserve and enhance the Union's natural capital  to turn the Union into a resource-efficient, green, and competitive low-carbon economy  to safeguard the Union's citizens from environment-related pressures and risks to health and wellbeing	Four so called "enablers" will help Europe deliver on these objectives (goals):  Better implementation of legislation.  Better information by improving the knowledge base.  More and wiser investment for environment and climate policy.  Full integration of environmental requirements and considerations into other policies.  Two additional horizontal priority objectives complete the programme:  To make the Union's cities more sustainable.  To help the Union address international environmental and climate challenges more effectively.	Implementation of the Plan needs to comply with all environmental legislation and align with and cumulatively contribute towards – in combination with other users and bodies and their plans etc. – the achievement of the objectives of the regulatory framework for environmental protection and management.
Bern Convention (Convention on the Conservation of European Wildlife and Natural Habitats)	The convention has three main aims:  to conserve wild flora and fauna and their natural habitats  to promote cooperation between states  to give particular attention to endangered and vulnerable species including endangered and vulnerable migratory species	<ul> <li>The Parties under the convention recognise the intrinsic value of nature, which needs to be preserved and passed to future generations, they also:</li> <li>Seek to ensure the conservation of nature in their countries, paying particular attention to planning and development policies and pollution control.</li> <li>Look at implementing the Bern Convention in central Eastern Europe and the Caucus.</li> <li>Take account of the potential impact on natural heritage by other policies.</li> <li>Promote education and information of the public, ensuring the need to conserve species is understood and acted upon.</li> <li>Develop an extensive number of species action plans, codes of conducts, and guidelines, at their own initiative or in cooperation with other organisations.</li> <li>Created the Emerald Network, an ecological network made up of Areas of Special Conservation Interest.</li> </ul>	Implementation of the Plan needs to comply with all environmental legislation and align with and cumulatively contribute towards – in combination with other users and bodies and their plans etc. – the achievement of the objectives of the regulatory framework for environmental protection and management.

Legislation, Plan, etc.	Summary of high level aim/ purpose/ objective	Summary of lower level objectives, actions etc.	Relevance to the Plan
Bali Road Map (2007)	<ul> <li>The overall goals of the project are twofold:</li> <li>To increase national capacity to co-ordinate ministerial views, participate in the UNFCCC process, and negotiate positions within the timeframe of the Bali Action Plan; and</li> <li>To assess investment and financial flows to address climate change for up to three key sectors and/or economic activities.</li> </ul>	The Bali Action Plan is centred on four main building Blocks:  mitigation  adaptation  technology  financing	Implementation of the Plan needs to comply with all environmental legislation and align with and cumulatively contribute towards – in combination with other users and bodies and their plans etc. – the achievement of the objectives of the regulatory framework for environmental protection and management.
Cancun Agreements (2010)	Set of decisions taken at the COP 16 Conference in Cancun in 2010 which addresses a series of key issues in the fight against climate change. Cancun Agreements' main objectives cover:  • Mitigation  • Transparency of actions  • Technology  • Finance  • Adaptation  • Forests  • Capacity building	Among the most prominent agreements is the establishment of a Green Climate Fund to transfer money from the developed to developing world to tackle the impacts of climate change.	Implementation of the Plan needs to comply with all environmental legislation and align with and cumulatively contribute towards – in combination with other users and bodies and their plans etc. – the achievement of the objectives of the regulatory framework for environmental protection and management.
Doha Climate Gateway (2012)	Set of decisions taken at the COP 18 meeting in Doha in 2012 which pave the way for a new agreement in Paris in 2015.	The following actions were committed to by governments at this conference:  • Set out a timetable to adopt a universal climate agreement by 2015 (to come into effect in 2020);  • Complete the work under Bali Action Plan and to focus on new completing new targets;  • Strengthen the aim to cut greenhouse gases and help vulnerable countries to adapt;  • Amend Kyoto Protocol to include a new commitment period for cutting down the greenhouse gases emissions; and  • Provide the financial and technology support and new institutions to allow clean energy investment and sustainable growth in developing countries.	Implementation of the Plan needs to comply with all environmental legislation and align with and cumulatively contribute towards – in combination with other users and bodies and their plans etc. – the achievement of the objectives of the regulatory framework for environmental protection and management.
EU Common Agricultural Policy	To improve agricultural productivity, so that consumers have a stable supply of affordable food; and To ensure that EU farmers can make a reasonable living.	ensuring viable food production that will contribute to feeding the world's population, which is expected to rise considerably in the future;     Climate change and sustainable management of natural resources;     Looking after the countryside across the EU and keeping the rural economy alive.	Implementation of the Plan needs to comply with all environmental legislation and align with and cumulatively contribute towards – in combination with other users and bodies and their plans etc. – the achievement of the objectives of the regulatory framework for environmental protection and management.
EU REACH Regulation (EC 1907/2006)	Aims to improve the protection of human health and the environment through the better and earlier identification of the intrinsic properties of chemical substances.	The aims are achieved by applying REACH, namely:  Registration, Evaluation, Authorisation; and Restriction of chemicals.	Implementation of the Plan needs to comply with all environmental legislation and align with and cumulatively contribute towards – in combination with other users and

Legislation, Plan, etc.	Summary of high level aim/ purpose/ objective	Summary of lower level objectives, actions etc.	Relevance to the Plan
		REACH also aims to enhance innovation and competitiveness of the EU chemicals industry.	bodies and their plans etc. – the achievement of the objectives of the regulatory framework for environmental protection and management.
Stockholm Convention	The objective of the Stockholm Convention is to protect human health and the environment from persistent organic pollutants.	<ul> <li>Prohibit and/or eliminate the production and use, as well as the import and export, of the intentionally produced POPs that are listed in Annex A to the Convention</li> <li>Restrict the production and use, as well as the import and export, of the intentionally produced POPs that are listed in Annex B to the Convention</li> <li>Reduce or eliminate releases from unintentionally produced POPs that are listed in Annex C to the Convention</li> <li>Ensure that stockpiles and wastes consisting of, containing or contaminated with POPs are managed safely and in an environmentally sound manner</li> <li>To target additional POPs</li> <li>Other provisions of the Convention relate to the development of implementation plans, information exchange, public information, awareness and education, research, development and monitoring, technical assistance, financial resources and mechanisms, reporting, effectiveness evaluation and non-compliance</li> </ul>	Implementation of the Plan needs to comply with all environmental legislation and align with and cumulatively contribute towards – in combination with other users and bodies and their plans etc. – the achievement of the objectives of the regulatory framework for environmental protection and management.
Ramsar Convention	The Convention's mission is "the conservation and wise use of all wetlands through local and national actions and international cooperation, as a contribution towards achieving sustainable development throughout the world".	Under the "three pillars" of the Convention, the Contracting Parties commit to:  Work towards the wise use of all their wetlands;  Designate suitable wetlands for the list of Wetlands of International Importance (the "Ramsar List") and ensure their effective management;  Cooperate internationally on transboundary wetlands, shared wetland systems and shared species.	Implementation of the Plan needs to comply with all environmental legislation and align with and cumulatively contribute towards – in combination with other users and bodies and their plans etc. – the achievement of the objectives of the regulatory framework for environmental protection and management.
OSPAR Convention	The mission of OSPAR is to conserve marine ecosystems and safeguard human health in the North-East Atlantic by preventing and eliminating pollution; by protecting the marine environment from the adverse effects of human activities; and by contributing to the sustainable use of the seas.	OSPAR's work is organised under six strategies:  Biodiversity and Ecosystem Strategy  Eutrophication Strategy  Hazardous Substances Strategy  Offshore Industry Strategy  Radioactive Substances Strategy  Strategy for the Joint Assessment and Monitoring Programme  These six strategies fit together to underpin the ecosystem approach. For each strategy a programme of work is designed and implemented annually.	Implementation of the Plan needs to comply with all environmental legislation and align with and cumulatively contribute towards – in combination with other users and bodies and their plans etc. – the achievement of the objectives of the regulatory framework for environmental protection and management.

Legislation, Plan, etc.	Summary of high level aim/ purpose/ objective	Summary of lower level objectives, actions etc.	Relevance to the Plan
European 2020 Strategy for Growth  National Level	Europe 2020 sets out a vision of Europe's social market economy for the 21st century and puts forward three mutually reinforcing priorities:  • Smart growth: developing an economy based on knowledge and innovation;  • Sustainable growth: promoting a more resource efficient, greener and more competitive economy;  • Inclusive growth: fostering a high-employment economy delivering social and territorial cohesion.	In order to reach these priorities, the Commission proposes five quantitative targets to fulfil by 2020:  1. 75 % of the population aged 20-64 should be employed;  2. 3% of the EU's GDP should be invested in R&D  3. the "20/20/20" climate/energy targets should be met (including an increase to 30% of emissions reduction if the conditions are right);  4. the share of early school leavers should be under 10% and at least 40% of the younger generation should have a tertiary degree;  5. 20 million less people should be at risk of poverty.	Implementation of the Plan needs to comply with all environmental legislation and align with and cumulatively contribute towards – in combination with other users and bodies and their plans etc. – the achievement of the objectives of the regulatory framework for environmental protection and management.
Ireland 2040 - Our Plan, the National Planning Framework, (replacing the National Spatial Strategy 2002-2020) and the National Development Plan (2018-2027)	The National Planning Framework is the Government's high-level strategic plan for shaping the future growth and development of to the year 2040. It is a framework to guide public and private investment, to create and promote opportunities for people, and to protect and enhance the environment - from villages to cities, and everything around and in between.  The National Development Plan sets out the investment priorities that will underpin the successful implementation of the new National Planning Framework. This will guide national, regional and local planning and investment decisions in Ireland over the next two decades, to cater for an expected population increase of over 1 million people.	The National Planning Framework published alongside the National Development Plan yields ten National Strategic Outcomes as follows:  1. Compact Growth 2. Enhanced Regional Accessibility 3. Strengthened Rural Economies and Communities 4. Sustainable Mobility 5. A Strong Economy, supported by Enterprise, Innovation and Skills 6. High-Quality International Connectivity 7. Enhanced Amenity and Heritage 8. Transition to a Low-Carbon and Climate-Resilient Society 9. Sustainable Management of Water and other Environmental Resources 10. Access to Quality Childcare, Education and Health Services	Implementation of the Plan needs to comply with all environmental legislation and align with and cumulatively contribute towards – in combination with other users and bodies and their plans etc. – the achievement of the objectives of the regulatory framework for environmental protection and management.
Planning, Land Use and Transport Outlook 2040 [in preparation]	The PLUTO will take account of forecasted future economic and demographic scenarios, affordability considerations and relevant Government policies and will:  1. Quantify in broad terms the appropriate scale of financial investment in land transport over the long term;  2. Consider how fiscal, environmental and technological developments might impact on this investment; and,  3. Identify strategic priorities for future investment to ensure land transport infrastructure provision facilitates the objectives of Project Ireland 2040.	In preparation	Implementation of the Plan needs to comply with all environmental legislation and align with and cumulatively contribute towards – in combination with other users and bodies and their plans etc. – the achievement of the objectives of the regulatory framework for environmental protection and management.
Planning and Development Act 2000 (as amended)	The core principal objectives of this Act are to amend the Planning Acts of 2000 – 2009 with specific regard given to supporting economic renewal and sustainable development.	<ul> <li>Development, with certain exceptions, is subject to development control under the Planning Acts and the local authorities grant or refuse planning permission for development, including ones within protected areas.</li> <li>There are, however, a range of exemptions from the planning system. Use of land for agriculture, peat extraction and afforestation, subject to certain thresholds, is generally exempt from the requirement to obtain planning permission.</li> <li>Additionally, Environmental Impact Assessment (EIA) is required for a range of classes and large scale projects.</li> <li>Under planning legislation, Development Plans must include mandatory objectives for the conservation of the natural</li> </ul>	Implementation of the Plan needs to comply with all environmental legislation and align with and cumulatively contribute towards – in combination with other users and bodies and their plans etc. – the achievement of the objectives of the regulatory framework for environmental protection and management.

Legislation, Plan, etc.	Summary of high level aim/ purpose/ objective	Summary of lower level objectives, actions etc.	Relevance to the Plan
		heritage and for the conservation of European sites and any other sites which may be prescribed. There are also discretionary powers to set objectives for the conservation of a variety of other elements of the natural heritage.	
European Communities (Environmental Assessment of Certain Plans and Programmes Regulations 2004 (S.I. 435 of 2004), as amended by S.I. 200 of 2011	The purpose of these Regulations is to transpose into Irish law Directive 2001/42/EC of 27 June 2001 (O.J. No. L 197, 21 July 2001) on the assessment of the effects of certain plans and programmes on the environment — commonly known as the Strategic Environmental Assessment (SEA) Directive.	<ul> <li>The Regulations cover plans and programmes in all of the sectors listed in article 3(2) of the Directive except land-use planning.</li> <li>These Regulations also amend certain provisions of the Planning and Development Act 2000 to provide the statutory basis for the transposition of the Directive in respect of land-use planning.</li> <li>Transposition in respect of the land-use planning sector is contained in the Planning and Development (Strategic Environmental Assessment) Regulations 2004 (S.I. No. 436 of 2004).</li> </ul>	Implementation of the Plan needs to comply with all environmental legislation and align with and cumulatively contribute towards – in combination with other users and bodies and their plans etc. – the achievement of the objectives of the regulatory framework for environmental protection and management.
European Communities (Birds and Natural Habitats) Regulations 2011 (S.I. 477of 2011, as amended)	These Regulations provide a new for the implementation in Ireland of Council Directive 92/43/EEC on habitats and protection of wild fauna and flora (as amended) and for the implementation of Directive 2009/147/EC of the European Parliament and of the Council on the protection of wild birds.	<ul> <li>They provide, among other things, for: the appointment and functions of authorized officers; identification, classification and other procedures relative to the designation of Community sites.</li> <li>The Regulations have been prepared to address several judgments of the CJEU against Ireland, notably cases C-418/04 and C-183/05, in respect of failure to transpose elements of the Birds Directive and the Habitats Directive into Irish law.</li> </ul>	Implementation of the Plan needs to comply with all environmental legislation and align with and cumulatively contribute towards – in combination with other users and bodies and their plans etc. – the achievement of the objectives of the regulatory framework for environmental protection and management.
Waste Management Act 1996, as amended	<ul> <li>To make provision in relation to the prevention, management and control of waste; to give effect to provisions of certain acts adopted by institutions of the European communities in respect of those matters; to amend the Environmental Protection Agency Act, 1992, and to repeal certain enactments and to provide for related matters.</li> </ul>	The Waste Management Act contains a number of key legal obligations, including requirements for waste management planning, waste collection and movement, the authorisation of waste facilities, measures to reduce the production of waste and/or promote its recovery.	Implementation of the Plan needs to comply with all environmental legislation and align with and cumulatively contribute towards – in combination with other users and bodies and their plans etc. – the achievement of the objectives of the regulatory framework for environmental protection and management.
European Communities Environmental Objectives (FPM) Regulations 2009 (S.I 296 of 2009)	The purpose of these Regulations is to support the achievement of favourable conservation status for freshwater pearl mussels	<ul> <li>Actions:         <ul> <li>Set environmental quality objectives for the habitats of the freshwater pearl mussel populations named in the First Schedule to these Regulations that are within the boundaries of a site notified in a candidate list of European sites, or designated as a Special Area of Conservation, under the European Communities (Natural Habitats) Regulations, 1997 (S.I. No. 94/1997).</li> <li>Require the production of sub-basin management plans with programmes of measures to achieve these objectives.</li> <li>Set out the duties of public authorities in respect of the subbasin management plans and programmes of measure</li> </ul> </li> </ul>	Implementation of the Plan needs to comply with all environmental legislation and align with and cumulatively contribute towards – in combination with other users and bodies and their plans etc. – the achievement of the objectives of the regulatory framework for environmental protection and management.

Legislation, Plan, etc.	Summary of high level aim/ purpose/ objective	Summary of lower level objectives, actions etc.	Relevance to the Plan
European Communities Environmental Objectives (Groundwater) Regulations 2010 (S.I 9 of 2010), as amended (S.I. No. 366 of 2016)	To amend the European Communities Environmental Objectives (Groundwater) Regulations 2010 (S.I. No. 9 of 2010) to make further provision to implement Commission Directive 2014/80/EU of 20 June 2014 amending Annex II to Directive 2006/118/EC of the European Parliament and of the Council on the protection of groundwater against pollution and deterioration.	The substances and threshold values set out in Schedule 5 to S.I.  No. 9 of 2010 have been reviewed and amended where necessary, based on existing monitoring information and international guidelines on appropriate threshold values.  • Part A of Schedule 6 has been amended to include changes to the rules governing the determination of background levels for the purposes of establishing threshold values for groundwater pollutants and indicators of pollution.  • Part B of Schedule 6 has been amended to include nitrites and phosphorus (total) / phosphates among the minimum list of pollutants and their indicators which the Environmental Protection Agency (EPA) must consider when establishing threshold values  • Part C of Schedule 6 amends the information to be provided to the Minister by the EPA with regard to the pollutants and their indicators for which threshold values have been established	Implementation of the Plan needs to comply with all environmental legislation and align with and cumulatively contribute towards – in combination with other users and bodies and their plans etc. – the achievement of the objectives of the regulatory framework for environmental protection and management.
European Communities (Good Agricultural Practice for Protection of Waters) Regulations 2014 (S.I. No. 31 of 2014)	These Regulations, which give effect to Irelands 3rd Nitrates Action Programme, provide statutory support for good agricultural practice to protect waters against pollution from agricultural sources	The Regulations include measures such as:     Periods when land application of fertilisers is prohibited     Limits on the land application of fertilisers     Storage requirements for livestock manure; and     Monitoring of the effectiveness of the measures in terms of agricultural practice and impact on water quality.	Implementation of the Plan needs to comply with all environmental legislation and align with and cumulatively contribute towards – in combination with other users and bodies and their plans etc. – the achievement of the objectives of the regulatory framework for environmental protection and management.
Climate Action and Low Carbon Development Act 2015	An Act to provide for the approval of plans by the Government in relation to climate change for the purpose of pursuing the transition to a low carbon, climate resilient and environmentally sustainable economy.	When considering a plan or framework, for approval, the Government shall endeavour to achieve the national transition objective within the period to which the objective relates and shall, in endeavouring to achieve that objective, ensure that such objective is achieved by the implementation of measures that are cost effective and shall, for that purpose, have regard to:  • The ultimate objective specified in Article 2 of the United Nations Framework Convention on Climate Change done at New York on 9 May 1992 and any mitigation commitment entered into by the European Union in response or otherwise in relation to that objective,  • The policy of the Government on climate change,  • Climate justice,  • Any existing obligation of the State under the law of the European Union or any international agreement referred to in section 2; and  • The most recent national greenhouse gas emissions inventory and projection of future greenhouse gas emissions, prepared by the Agency.	Implementation of the Plan needs to comply with all environmental legislation and align with and cumulatively contribute towards – in combination with other users and bodies and their plans etc. – the achievement of the objectives of the regulatory framework for environmental protection and management.
The Sustainable Development Goals National Implementation Plan (2018 – 2020)	<ul> <li>National Implementation Plan 2018 - 2020 is in direct response to the 2030 Agenda for Sustainable Development and provides a whole-of-government</li> </ul>	The Plan identifies four strategic priorities to guide implementation:  • Awareness: raise public awareness of the SDGs;	Implementation of the Plan needs to comply with all environmental legislation and align with and

Legislation, Plan, etc.	Summary of high level aim/ purpose/ objective	Summary of lower level objectives, actions etc.	Relevance to the Plan
	<ul> <li>approach to implement the 17 Sustainable Development Goals (SDGs).</li> <li>The Plan provides a 'SDG Matrix' which identifies the responsible Government Departments for each of the 169 targets. It also includes a 'SDG Policy Map' indicating the relevant national policies for each of the targets.</li> </ul>	<ul> <li>Participation: provide stakeholders opportunities to engage and contribute to follow-up and review processes, and further develop national implementation of the Goals;</li> <li>Support: encourage and support efforts of communities and organisations to contribute towards meeting the SDGs, and foster public participation; and</li> <li>Policy alignment: develop alignment of national policy with the SDGs and identify opportunities for policy coherence.</li> </ul>	cumulatively contribute towards – in combination with other users and bodies and their plans etc. – the achievement of the objectives of the regulatory framework for environmental protection and management.
Infrastructure and Capital Investment Plan (2016-2021)	Plan, which is supported by a programme of capital investment in the wider State sector, and which over the period 2016 to 2021 will help to lay the foundations for continued growth in Ireland.	<ul> <li>This Capital Plan reflects the Government's commitment to supporting strong and sustainable economic growth and raising welfare and living standards for all.</li> <li>It includes allocations for new projects across a number of key areas and funding to ensure that the present stock of national infrastructure is refreshed and maintained.</li> </ul>	Implementation of the Plan needs to comply with all environmental legislation and align with and cumulatively contribute towards – in combination with other users and bodies and their plans etc. – the achievement of the objectives of the regulatory framework for environmental protection and management.
Aquaculture Acts 1997 to 2006: (Sea-Fisheries and Maritime Jurisdiction Act 2006 (8/2006), s. 1(3))  • Fisheries (Amendment) Act 1997 (23/1997)  • Fisheries and Foreshore (Amendment) Act 1998 (54/1998), ss. 2, 3 and 4  • Fisheries (Amendment) Act 2001 (40/2001)  • Sea-Fisheries and Maritime Jurisdiction Act 2006 (8/2006), s. 101	The Aquaculture and Foreshore Management Division ensures the efficient and effective management of Aquaculture licensing and Foreshore licensing in respect of Aquaculture and Sea Fishery related activities.	<ul> <li>The Strategic Objectives of the Aquaculture &amp; Foreshore Management Division are:</li> <li>to develop and manage an efficient and effective regulatory framework in respect of Aquaculture licensing and Foreshore licensing of Aquaculture and Sea Fishery related activities;</li> <li>to secure a fair financial return from the State's foreshore estate in the context of Aquaculture licensing and Foreshore licensing in respect of Aquaculture and Sea Fishery related activities;</li> <li>to progressively reduce arrears in the clearing of licence applications.</li> </ul>	Implementation of the Plan needs to comply with all environmental legislation and align with and cumulatively contribute towards – in combination with other users and bodies and their plans etc. – the achievement of the objectives of the regulatory framework for environmental protection and management.
Foreshore Acts 1933 to 2011	The Foreshore Acts require that a lease or licence must be obtained from the Minister for Housing, Planning and Local Government for the carrying out of works or placing structures or material on, or for the occupation of or removal of material from, State-owned foreshore, which represents the greater part of the foreshore. Construction of permanent structures on privately owned foreshore also required the prior permission of the Minister under the Foreshore Act.	<ul> <li>Developments on the foreshore require planning permission in addition to a Foreshore Lease/Licence/Permission. All Foreshore Leases, Licences and</li> <li>Permissions are without prejudice to the powers of the local planning authority. Applicants should, therefore, consult initially with the local planning authority regarding their proposal.</li> <li>In the case of developments on foreshore for, by or on behalf of a Local Authority where an EIS is required, applications should be made to An Bord Pleanála under Part XV, Planning and Development Act 2000.</li> </ul>	Implementation of the Plan needs to comply with all environmental legislation and align with and cumulatively contribute towards – in combination with other users and bodies and their plans etc. – the achievement of the objectives of the regulatory framework for environmental protection and management.

Legislation, Plan, etc.	Summary of high level aim/ purpose/ objective	Summary of lower level objectives, actions etc.	Relevance to the Plan
European Union (Birds and Natural	These regulations have been drafted to implement the	Regulation 3 provides for the submission of a Fisheries	Implementation of the Plan needs to
Habitats) (Sea-Fisheries)	responsibilities of the Minister for Agriculture Food and the	Natura Plan in relation to planned fisheries;	comply with all environmental
Regulations 2013 (S.I. 290 of	Marine in relation to sea fisheries in Natura 2000 sites, in	Regulation 4 provides for a screening of a Fisheries Natura	legislation and align with and
2013)	accordance with the Habitats and Birds Directives as	Plan to determine whether or not an appropriate assessment	cumulatively contribute towards – in
	transposed by the European Communities (Birds and	is required;	combination with other users and
	Natural Habitats) Regulations 2011 (S.I. 477 of 2011).	• Regulation 5 provides for an appropriate assessment of a	bodies and their plans etc the
		Fisheries Natura Plan and also provides for public and	achievement of the objectives of the
		statutory consultation;	regulatory framework for
		Regulation 6 provides for the Minister to make a	environmental protection and
		determination to adopt a Fisheries Natura Plan. The Minister	management.
		may amend, withdraw or revoke a plan;	
		Regulation 7 provides for publication of the adopted  Fisheries Nature Plans	
		Fisheries Natura Plan;	
		<ul> <li>Regulation 8 provides for a Risk Assessment of unplanned fisheries and also provides for public and statutory</li> </ul>	
		consultation on the assessment;	
		Regulation 9 provides for the issue of a Natura Declaration	
		to prohibit, restrict including restricting by permit, control,	
		etc. of sea fishing activities;	
		Regulation 10 provides for Natura Permits to be issued	
		where required by Natura Declarations; and	
		Regulations 11 to 31 deal with functions of authorised	
		officers and related matters, offences, etc.	
National Seafood Operational	The Operational Programme (OP) supported by the	e Irish OP is organised around the following priorities	Implementation of the Plan needs to
Programme (20104-2020)	European Maritime and Fisheries Fund (EMFF) in Ireland	• Union Priority 1 (UP1): €67 million (28% of the total	comply with all environmental
	aims at achieving key national development priorities along	allocation) aim at assuring the sustainable development of	legislation and align with and
	with the EU's "Europe 2020" objectives. The OP supports	fishing activities, while protecting the marine environment	cumulatively contribute towards – in
	the general reform of the EU's Common Fisheries Policy	• Union Priority 2 (UP2): €30 million (12% of the total	combination with other users and
	(CFP) and the development of its Integrated Maritime Policy	allocation) will support the Irish National Strategic Plan for	bodies and their plans etc the
	(IMP) in Ireland.	Aquaculture that aims at boosting the competitiveness of	achievement of the objectives of the
		the aquaculture sector.	regulatory framework for
	The OP strategy is designed around the Irish national	• Union Priority 3 (UP3): €84.8 million (35.4% of the total	environmental protection and
	priorities in the agri-food sector: 'Act Smart' by encouraging	allocation) will go towards compliance with CFP rules	management.
	knowledge and innovation, 'Think Green' through a responsible and sustainable use of resources, 'Achieve	regarding control and data collection.	
	Growth' in order to maintain and create jobs.	<ul> <li>Union Priority 4 (UP4): €12 million (5% of the total allocation) will support local development initiatives — a</li> </ul>	
	Growth in order to maintain and create jobs.	substantial, eleven-fold increase compared to the 2007-	
		2013 funding period.	
		<ul> <li>Union Priority 5 (UP5): €33 million (13.8% of the total</li> </ul>	
		allocation) will go towards creating scale in the Irish	
		marketing and processing sectors, starting from the base	
		of very small-scale businesses.	
		• Union Priority 6 (UP6): €10.6 million (4% of the total	
		allocation) will be used on measures to improve the	
		knowledge on the state of the marine environment and the	
		level of protection of marine areas	
Harnessing Our Ocean Wealth: An	Harnessing Our Ocean Wealth is an Integrated Marine Plan	Sustainable economic growth of marine/ maritime	Implementation of the Plan needs to
Integrated Marine Plan for Ireland	(IMP), setting out a roadmap for the Government's vision,	sectors;	comply with all environmental
2012	high-level goals and integrated actions across policy,	<ul> <li>Increase the contribution to the national GDP;</li> </ul>	legislation and align with and
	governance and business to enable our marine potential to		cumulatively contribute towards – in

Legislation, Plan, etc.	Summary of high level aim/ purpose/ objective	Summary of lower level objectives, actions etc.	Relevance to the Plan
	be realised. Implementation of this Plan will see Ireland evolve an integrated system of policy and programme planning for our marine affairs.	<ul> <li>Deliver a business friendly yet robust governance, policy and planning framework;</li> <li>Protect and conserve our rich marine biodiversity and ecosystems;</li> <li>Manage our living and non-living resources in harmony with the ecosystem;</li> <li>Implement and comply with environmental legislation;</li> <li>Building on our maritime heritage, strengthen our maritime identity;</li> <li>Increase our awareness of the value, opportunities and societal benefits; and</li> <li>Engagement and participation by all.</li> </ul>	combination with other users and bodies and their plans etc. – the achievement of the objectives of the regulatory framework for environmental protection and management.
Ireland's National Renewable Energy Action Plan 2010 (Irish Government submission to the European Commission)	The National Renewable Energy Action Plan (NREAP) sets out the Government's strategic approach and concrete measures to deliver on Ireland's 16% target under Directive 2009/28/EC.	The NREAP sets out the Member State's national targets for the share of energy from renewable sources to be consumed in transport, electricity and heating and cooling in 2020, and demonstrates how the Member State will meet its overall national target established under the Directive.	Implementation of the Plan needs to comply with all environmental legislation and align with and cumulatively contribute towards – in combination with other users and bodies and their plans etc. – the achievement of the objectives of the regulatory framework for environmental protection and management.
Strategy for Renewable Energy (2012-2020)	<ul> <li>The Government's overarching strategic objective is to make renewable energy an increasingly significant component of Ireland's energy supply by 2020, so that at a minimum it will achieve its legally binding 2020 target in the most cost efficient manner for consumers.</li> <li>Of critical importance is the role which the renewable energy sector plays in job creation and economic activity as part of the Government's action plan for jobs.</li> </ul>	This document sets out five strategic goals, reflecting the key dimensions of the renewable energy challenge to 2020:  Increasing on and offshore wind, Building a sustainable bioenergy sector, Fostering R&D in renewables such as wave & tidal, Growing sustainable transport; and Building out robust and efficient networks.	Implementation of the Plan needs to comply with all environmental legislation and align with and cumulatively contribute towards – in combination with other users and bodies and their plans etc. – the achievement of the objectives of the regulatory framework for environmental protection and management.
National Climate Mitigation Plan 2017	pathway to achieve the deep decarbonisation required in Ireland by mid-century in line with the Government's policy objectives.	<ul> <li>The National Mitigation Plan focuses on the following issues:</li> <li>Climate Action Policy Framework</li> <li>Decarbonising Electricity Generation</li> <li>Decarbonising the Built Environment</li> <li>Decarbonising Transport</li> <li>An Approach to Carbon Neutrality for Agriculture, Forest and Land Use Sectors</li> </ul>	Implementation of the Plan needs to comply with all environmental legislation and align with and cumulatively contribute towards – in combination with other users and bodies and their plans etc. – the achievement of the objectives of the regulatory framework for environmental protection and management.
National Policy Position on Climate Action and Low Carbon Development (2014)	<ul> <li>The National Policy Position provides a high-level policy direction for the adoption and implementation by Government of plans to enable the State to move to a low carbon economy by 2050.</li> <li>Statutory authority for the plans is set out in the Climate Action and Low Carbon Development Act 2015.</li> </ul>	<ul> <li>National climate policy in Ireland:</li> <li>Recognises the threat of climate change for humanity;</li> <li>Anticipates and supports mobilisation of a comprehensive international response to climate change, and global transition to a low-carbon future;</li> <li>Recognises the challenges and opportunities of the broad transition agenda for society; and</li> </ul>	Implementation of the Plan needs to comply with all environmental legislation and align with and cumulatively contribute towards – in combination with other users and bodies and their plans etc. – the achievement of the objectives of the regulatory framework for

Legislation, Plan, etc.	Summary of high level aim/ purpose/ objective	Summary of lower level objectives, actions etc.	Relevance to the Plan
		<ul> <li>Aims, as a fundamental national objective, to achieve transition to a competitive, low carbon, climate-resilient and environmentally sustainable economy by 2050.</li> </ul>	environmental protection and management.
National Clean Air Strategy [in preparation]	<ul> <li>The Clean Air Strategy will provide the strategic policy framework necessary to identify and promote integrated measures across government policy that are required to reduce air pollution and promote cleaner air while delivering on wider national objectives.</li> </ul>	<ul> <li>Having a National Strategy will provide a policy framework by which Ireland can develop the necessary policies and measures to comply with new and emerging EU legislation.</li> <li>The Strategy should also help tackle climate change.</li> <li>The Strategy will consider a wider range of national policies that are relevant to clean air policy such as transport, energy, home heating and agriculture.</li> <li>In any discussion relating to clean air policy, the issue of people's health is paramount and this will be a strong theme of the Strategy.</li> </ul>	Implementation of the Plan need to comply with all environmental legislation and align with and cumulatively contribute towards – in combination with other users and bodies and their plans etc. – the achievement of the objectives of the regulatory framework for environmental protection and management.
Eirgrid's Grid25 Strategy and associated Grid25 Implementation Programme 2011 -2016	<ul> <li>Eirgrid's mission is to develop, maintain and operate a safe, secure, reliable, economical and efficient transmission system for Ireland.</li> <li>"Our vision is of a grid developed to match future needs, so it can safely and reliably carry power all over the country to the major towns and cities and onwards to every home, farm and business where the electricity is consumed and so it can meet the needs of consumers and generators in a sustainable way."</li> </ul>	Grid25, EirGrid's roadmap to uprate the electricity transmission grid by 2025, continues to be implemented so as to increase the capacity of the grid, to satisfy future demand, and to help Ireland meet its target of 40 per cent of electricity from renewable energy by 2020.	cumulatively contribute towards – in combination with other users and bodies and their plans etc. – the achievement of the objectives of the regulatory framework for environmental protection and management.
Strategy for the Future Development of National and Regional Greenways (2018)	<ul> <li>The objective of this Strategy is to assist in the strategic development of nationally and regionally significant Greenways in appropriate locations constructed to an appropriate standard in order to deliver a quality experience for all Greenways users.</li> <li>It also aims to increase the number and geographical spread of Greenways of scale and quality around the country over the next 10 years with a consequent significant increase in the number of people using Greenways as a visitor experience and as a recreational amenity.</li> </ul>	<ul> <li>A Strategic Greenway network of national and regional routes, with a number of high capacity flagship routes that can be extended and/or link with local Greenways and other cycling and walking infrastructure;</li> <li>Greenways of scale and appropriate standard that have significant potential to deliver an increase in activity tourism to Ireland and are regularly used by overseas visitors, domestic visitors and locals thereby contributing to a healthier society through increased physical activity;</li> <li>Greenways that provide a substantially segregated offroad experience linking places of interest, recreation and leisure in areas with beautiful scenery of different types with plenty to see and do; and</li> <li>Greenways that provide opportunities for the development of local businesses and economies, and</li> <li>Greenways that are developed with all relevant stakeholders in line with an agreed code of practice.</li> </ul>	Implementation of the Plan needs to comply with all environmental legislation and align with and cumulatively contribute towards – in combination with other users and bodies and their plans etc. – the achievement of the objectives of the regulatory framework for environmental protection and management.
National Water Resources Plan [in preparation]	<ul> <li>The NWRP is a plan on how to provide a safe, secure and reliable water supply to customers for the next 25 years, without causing adverse impact on the environment.</li> <li>The objective of the NWRP is to set out how we intend to maintain the supply and demand for drinking water over the short, medium and long term whilst minimising the impact on the environment.</li> </ul>	<ul> <li>The key objectives of the plan are to:         <ul> <li>Identify areas where there are current and future potential water supply shortfalls, taking into account normal and extreme weather conditions</li> </ul> </li> <li>Assess the current and future water demand from homes, businesses, farms, and industry</li> <li>Consider the impacts of climate change on Ireland's water resources</li> <li>Develop a drought plan advising measures to be taken before and during drought events</li> </ul>	Implementation of the Plan needs to comply with all environmental legislation and align with and cumulatively contribute towards – in combination with other users and bodies and their plans etc. – the achievement of the objectives of the regulatory framework for environmental protection and management.

Legislation, Plan, etc.	Summary of high level aim/ purpose/ objective	Summary of lower level objectives, actions etc.	Relevance to the Plan
National Strategic Plan for Aquaculture Development (2014- 2020)	Vision: "Aquaculture in RC is economically, socially and ecologically sustainable, with a developed infrastructure, strong human potentials and an organized market. The consumption of aquaculture products is equal or above EU average, while the technological development of the sector is among the best in the EU."	<ul> <li>Develop a plan detailing how we deal with the material that is produced as a result of treating drinking water</li> <li>Identify, develop and assess options to help meet potential shortfalls in water supplies</li> <li>Assess the water resources available at a national level including lakes, rivers and groundwater</li> <li>General development and growth objectives of marine and freshwater aquaculture (2014 – 2020):</li> <li>Strengthen the social, business and administrative environment for aquaculture development</li> <li>Increase in the total production to 24,050 tonnes while adhering to the principles of economic, social and ecological sustainability</li> <li>Improvement of the perception and increase in the national consumption of National products</li> </ul>	Implementation of the Plan needs to comply with all environmental legislation and align with and cumulatively contribute towards – in combination with other users and bodies and their plans etc. – the achievement of the objectives of the regulatory framework for environmental protection and management.
Construction 2020, A Strategy for a Renewed Construction Sector	<ul> <li>Construction 2020 sets out a package of measures agreed by the Government and is aimed at stimulating activity in the building industry.</li> <li>The Strategy aims both to increase the capacity of the sector to create and maintain jobs, and to deliver a sustainable sector, operating at an appropriate level. It seeks to learn the lessons of the past and to ensure that the right structures and mechanisms are in place so that they are not repeated.</li> </ul>	<ul> <li>This Strategy therefore addresses issues including:</li> <li>A strategic approach to the provision of housing, based on real and measured needs, with mechanisms in place to detect and act when things are going wrong;</li> <li>Continuing improvement of the planning process, striking the right balance between current and future requirements;</li> <li>The availability of financing for viable and worthwhile projects;</li> <li>Access to mortgage finance on reasonable and sustainable terms;</li> <li>Ensuring we have the tools we need to monitor and regulate the sector in a way that underpins public confidence and worker safety;</li> <li>Ensuring a fit for purpose sector supported by a highly skilled workforce achieving high quality and standards; and</li> <li>Ensuring opportunities are provided to unemployed former construction workers to contribute to the recovery of the sector.</li> </ul>	Implementation of the Plan needs to comply with all environmental legislation and align with and cumulatively contribute towards – in combination with other users and bodies and their plans etc. – the achievement of the objectives of the regulatory framework for environmental protection and management.
Sustainable Development: A Strategy for Ireland (1997)	The overall aim of this Strategy is to ensure that economy and society in Ireland can develop to their full potential within a well-protected environment, without compromising the quality of that environment, and with responsibility towards present and future generations and the wider international community.	The Strategy addresses all areas of Government policy, and of economic and societal activity, which impact on the environment. It seeks to re-orientate policies as necessary to ensure that the strong growth Ireland enjoys and seeks to maintain will be environmentally sustainable.	Implementation of the Plan needs to comply with all environmental legislation and align with and cumulatively contribute towards – in combination with other users and bodies and their plans etc. – the achievement of the objectives of the regulatory framework for environmental protection and management.
National Landscape Strategy for Ireland 2015-2025 and National Landscape Character Assessment (pending preparation)	The National Landscape Strategy will be used to ensure compliance with the European Landscape Convention and to establish principles for protecting and enhancing the landscape while positively managing its change. It will provide a high level policy framework to achieve balance between the protection,	The objectives of the National Landscape Strategy are to:  Implement the European Landscape Convention by integrating landscape into the approach to sustainable development;  Establish and embed a public process of gathering, sharing and interpreting scientific, technical and cultural information	Implementation of the Plan needs to comply with all environmental legislation and align with and cumulatively contribute towards – in combination with other users and bodies and their plans etc. – the

Legislation, Plan, etc.	Summary of high level aim/ purpose/ objective	Summary of lower level objectives, actions etc.	Relevance to the Plan
National Hazardous Waste	<ul> <li>management and planning of the landscape by way of supporting actions.</li> <li>Landscape Strategy Vision: "Our landscape reflects and embodies our cultural values and our shared natural heritage and contributes to the well-being of our society, environment and economy. We have an obligation to ourselves and to future generations to promote its sustainable protection, management and planning."</li> <li>This Plan sets out the priorities to be pursued over the</li> </ul>	in order to carry out evidence-based identification and description of the character, resources and processes of the landscape;  • Provide a policy framework, which will put in place measures at national, sectoral - including agriculture, tourism, energy, transport and marine - and local level, together with civil society, to protect, manage and properly plan through high quality design for the sustainable stewardship of the landscape;  • Ensure that we take advantage of opportunities to implement policies relating to landscape use that are complementary and mutually reinforcing and that conflicting policy objectives are avoided in as far as possible.  The revised Plan makes 27 recommendations under the following	achievement of the objectives of the regulatory framework for environmental protection and management.
Management Plan (EPA) 2014-2020	next six years and beyond to improve the management of hazardous waste, taking into account the progress made since the previous plan and the waste policy and legislative changes that have occurred since the previous plan was published.  Section 26 of the Waste Management Act 1996 as amended, sets out the overarching objectives for the National Hazardous Waste Management Plan. In this context, the following objectives are included as priorities for the revised Plan period:  To prevent and reduce the generation of hazardous waste by industry and society generally;  To maximise the collection of hazardous waste with a view to reducing the environmental and health impacts of any unregulated waste;  To strive for increased self-sufficiency in the management of hazardous waste and to minimise hazardous waste export;  To minimise the environmental, health, social and economic impacts of hazardous waste generation and	topics:     Prevention     Collection     Self-sufficiency     Regulation     Legacy issues     North-south cooperation     Guidance and awareness     Implementation	comply with all environmental legislation and align with and cumulatively contribute towards – in combination with other users and bodies and their plans etc. – the achievement of the objectives of the regulatory framework for environmental protection and management.
Ministerial Guidelines such as Sustainable Rural Housing Guidelines and Flood Risk Management Guidelines	<ul> <li>The Department produces a range of guidelines designed to help planning authorities, An Bord Pleanála, developers and the general public and cover a wide range of issues amongst others, architectural heritage, child care facilities, landscape, quarries and residential density.</li> </ul>	The Minister issues statutory guidelines under Section 28 of the Act which planning authorities and An Bord Pleanála are obliged to have regard to in the performance of their planning functions.	Implementation of the Plan needs to comply with all environmental legislation and align with and cumulatively contribute towards – in combination with other users and bodies and their plans etc. – the achievement of the objectives of the regulatory framework for environmental protection and management.
HSE Healthy Ireland Framework for Improved Health and Wellbeing 2013-2025	The vision is: "A Healthy Ireland, where everyone can enjoy physical and mental health and wellbeing to their full potential, where wellbeing is valued and supported at every level of society and is everyone's responsibility."	These four goals are interlinked, interdependent and mutually supportive:  Goal 1: Increase the proportion of people who are healthy at all stages of life Goal 2: Reduce health inequalities	Implementation of the Plan needs to comply with all environmental legislation and align with and cumulatively contribute towards – in combination with other users and

Legislation, Plan, etc.	Summary of high level aim/ purpose/ objective	Summary of lower level objectives, actions etc.	Relevance to the Plan
Our Sustainable Future: A	A medium to long term framework for advancing	<ul> <li>Goal 3: Protect the public from threats to health and wellbeing</li> <li>Goal 4: Create an environment where every individual and sector of society can play their part in achieving a healthy Ireland</li> <li>Sets out the challenges facing us and how we might address</li> </ul>	bodies and their plans etc. – the achievement of the objectives of the regulatory framework for environmental protection and management.  Implementation of the Plan needs to
framework for Sustainable Development for Ireland 2012	sustainable development and the green economy in Ireland. It identifies spatial planning as a key challenge for sustainable development and sets a series of measures to address these challenges.	them in making sure that quality of life and general wellbeing can be improved and sustained in the decades to come.	comply with all environmental legislation and align with and cumulatively contribute towards – in combination with other users and bodies and their plans etc. – the achievement of the objectives of the regulatory framework for environmental protection and management.
Smarter Travel – A Sustainable Transport Future – A New Transport Policy for Ireland 2009 – 2020 (2009)	Outlines a policy for how a sustainable travel and transport system can be achieved.     Sets out five key goals:	Others lower level aims include:  reduce distance travelled by private car and encourage smarter travel, including focusing population growth in areas of employment and to encourage people to live in close proximity to places of employment  ensuring that alternatives to the car are more widely available, mainly through a radically improved public transport service and through investment in cycling and walking  improving the fuel efficiency of motorised transport through improved fleet structure, energy efficient driving and alternative technologies  strengthening institutional arrangements to deliver the targets	Implementation of the Plan needs to comply with all environmental legislation and align with and cumulatively contribute towards – in combination with other users and bodies and their plans etc. – the achievement of the objectives of the regulatory framework for environmental protection and management.
Investing in our Future: A Strategic Framework for Investment in Land Transport (SFILT) — Department of Transport, Tourism And Sport	SFILT sets out a set of priorities to guide the allocation of the State's investment to best develop and manage Ireland's land transport network over the coming decades.	The three priorities stated in SFILT are:  • Priority 1: Achieve steady state maintenance (meaning that the maintenance and renewal of the existing transport system is at a sufficient level to maintain the system in an adequate condition);  • Priority 2: Address urban congestion; and  • Priority 3: Maximise the value of the road network.  In delivering on the steady state maintenance objective set out in SFILT, the Plan includes for:  • Planned replacement programme for the bus fleet operated under Public Service Obligation ("PSO") contracts;  • Tram refurbishment and asset renewal in the case of light rail; and  • To the extent within the Authority' remit, support for the operation of the existing rail network within the GDA.	Implementation of the Plan needs to comply with all environmental legislation and align with and cumulatively contribute towards – in combination with other users and bodies and their plans etc. – the achievement of the objectives of the regulatory framework for environmental protection and management.
Delivering a Sustainable Energy Future for Ireland – The Energy Policy Framework 2007 – 2020 (2007)	<ul> <li>White paper setting out a framework for delivering a sustainable energy future in Ireland.</li> <li>Outlines strategic Goals for:         <ul> <li>Security of Supply</li> <li>Sustainability of Energy</li> </ul> </li> </ul>	The underpinning Strategic Goals are:  Ensuring that electricity supply consistently meets demand  Ensuring the physical security and reliability of gas supplies to Ireland  Enhancing the diversity of fuels used for power generation	Implementation of the Plan needs to comply with all environmental legislation and align with and cumulatively contribute towards – in combination with other users and

Legislation, Plan, etc.	Summary of high level aim/ purpose/ objective	Summary of lower level objectives, actions etc.	Relevance to the Plan
	<ul> <li>Competitiveness of Energy Supply</li> </ul>	<ul> <li>Delivering electricity and gas to homes and businesses over efficient, reliable and secure networks</li> <li>Creating a stable attractive environment for hydrocarbon exploration and production</li> <li>Being prepared for energy supply disruptions</li> </ul>	bodies and their plans etc. – the achievement of the objectives of the regulatory framework for environmental protection and management.
National Adaptation Framework (NAF) 2018 and forthcoming regional, local and sectoral adaptation plans (including marine)	NAF specifies the national strategy for the application of adaptation measures in different sectors and by local authorities in their administrative areas in order to reduce the vulnerability of the State to the negative effects of climate change and to avail of any positive effects that may occur	<ul> <li>Adaptation under this Framework should seek to minimise costs and maximise the opportunities arising from climate change.</li> <li>Adaptation actions range from building adaptive capacity (e.g. increasing awareness, sharing information and targeted training) through to policy and finance based actions.</li> <li>Adaptation actions must be risk based, informed by existing vulnerabilities of our society and systems and an understanding of projected climate change.</li> <li>Adaptation actions taken to increase climate resilience must also consider impacts on other sectors and levels of governance</li> </ul>	Implementation of the Plan needs to comply with all environmental legislation and align with and cumulatively contribute towards – in combination with other users and bodies and their plans etc. – the achievement of the objectives of the regulatory framework for environmental protection and management.
Governments White Paper 'Ireland's Transition to a Low Carbon Energy Future' (2015 – 2030)	The White Paper sets out a vision and a framework to guide Irish energy policy between now and 2030. A complete energy policy update informed by the vision to transform Ireland into a low carbon society and economy by 2050.	<ul> <li>2030 will represent a significant milestone, meaning:</li> <li>Reduced GHG emissions from the energy sector by between 80% and 95%</li> <li>Ensuring that secure supplies of competitive and affordable energy remain available to citizens and businesses.</li> </ul>	Implementation of the Plan needs to comply with all environmental legislation and align with and cumulatively contribute towards – in combination with other users and bodies and their plans etc. – the achievement of the objectives of the regulatory framework for environmental protection and management.
National Renewable Energy Action Plan (2010)	share of energy from renewable sources to be consumed in transport, electricity and heating and cooling in 2020, and demonstrates how the Member State will meet its overall national target established under the Directive.	Including Ireland's 16% target of gross final consumption to come from renewables by 2020.	Implementation of the Plan needs to comply with all environmental legislation and align with and cumulatively contribute towards – in combination with other users and bodies and their plans etc. – the achievement of the objectives of the regulatory framework for environmental protection and management.
National Energy Efficiency Action Plan for Ireland (2009 – 2020)	This is the second National Energy Efficiency Action Plan for Ireland.	The Plan reviews the original 90 actions outlined in the first Plan and updates/renews/removes them as appropriate.	Implementation of the Plan needs to comply with all environmental legislation and align with and cumulatively contribute towards – in combination with other users and bodies and their plans etc. – the achievement of the objectives of the regulatory framework for environmental protection and management.

Legislation, Plan, etc.	Summary of high level aim/ purpose/ objective	Summary of lower level objectives, actions etc.	Relevance to the Plan
Wildlife Act of 1976 Wildlife (Amendment) Act, 2000	The act provides protection and conservation of wild flora and fauna.	<ul> <li>Provides protection for certain species, their habitats and important ecosystems</li> <li>Give statutory protection to NHAs</li> <li>Enhances wildlife species and their habitats</li> <li>Includes more species for protection</li> </ul>	Implementation of the Plan needs to comply with all environmental legislation and align with and cumulatively contribute towards – in combination with other users and bodies and their plans etc. – the achievement of the objectives of the regulatory framework for environmental protection and management.
Actions for Biodiversity (2017- 2021) Ireland's National Biodiversity Plan	Sets out strategic objectives, targets and actions to conserve and restore Ireland's biodiversity and to prevent and reduce the loss of biodiversity in Ireland and globally.	<ul> <li>To mainstream biodiversity in the decision-making process across all sectors.</li> <li>To substantially strengthen the knowledge base for conservation, management and sustainable use of biodiversity.</li> <li>To increase awareness and appreciation of biodiversity and ecosystems services.</li> <li>To conserve and restore biodiversity and ecosystem services in the wider countryside.</li> <li>To conserve and restore biodiversity and ecosystem services in the marine environment.</li> <li>To expand and improve on the management of protected areas and legally protected species.</li> <li>To substantially strengthen the effectiveness of international governance for biodiversity and ecosystem services.</li> </ul>	Implementation of the Plan needs to comply with all environmental legislation and align with and cumulatively contribute towards – in combination with other users and bodies and their plans etc. – the achievement of the objectives of the regulatory framework for environmental protection and management.
National Broadband Plan (2012)	Sets out the strategy to deliver high speed broadband throughout Ireland.	<ul> <li>The Plan sets out:</li> <li>A clear statement of Government policy on the delivery of High Speed Broadband.</li> <li>Specific targets for the delivery and rollout of high speed broadband and the speeds to be delivered.</li> <li>The strategy and interventions that will underpin the successful implementation of these targets.</li> <li>A series of specific complementary measures to promote implementation of Government policy in this area.</li> </ul>	Implementation of the Plan needs to comply with all environmental legislation and align with and cumulatively contribute towards – in combination with other users and bodies and their plans etc. – the achievement of the objectives of the regulatory framework for environmental protection and management.
The Planning System and Flood Risk Management – Guidelines for Planning Authorities (2009)	<ul> <li>Sets out comprehensive mechanisms for the incorporation of flood risk identification, assessment and management into the planning process.</li> <li>Ensures flood risk is a key consideration in preparing land use plans and in the assessment of planning applications.</li> <li>Implementation of the Guidelines is through actions at national, regional, local authority and site-specific levels.</li> <li>Planning authorities and An Bord Pleanála are required to have regard to the Guidelines in carrying out their functions under the Planning Acts.</li> </ul>	<ul> <li>Avoid inappropriate development in areas at risk of flooding.</li> <li>Avoid new developments increasing flood risk elsewhere, including that which may arise from surface water run-off.</li> <li>Ensure effective management of residual risks for development permitted in floodplains.</li> <li>Avoid unnecessary restriction of national, regional or local economic and social growth.</li> <li>Improve the understanding of flood risk among relevant stakeholders.</li> <li>Ensure that the requirements of EU and national law in relation to the natural environment and nature conservation are complied with at all stages of flood risk management.</li> <li>The 2009 Flood Risk Management Guidelines were amended by Circular PL 2/2014 (Department of the Environment, Community and Local Government) that provides advice on the use of OPW</li> </ul>	Implementation of the Plan needs to comply with all environmental legislation and align with and cumulatively contribute towards – in combination with other users and bodies and their plans etc. – the achievement of the objectives of the regulatory framework for environmental protection and management.

Legislation, Plan, etc.	Summary of high level aim/ purpose/ objective	Summary of lower level objectives, actions etc.	Relevance to the Plan
		flood mapping in assessing planning applications and clarifies	
Furnament Communication (M. )	Tunnances the Water Francisco Directi	some advice from the 2009 Guidelines.	Transportation of the Discussion
European Communities (Water Policy) Regulations of 2003 (SI 722 of 2003)  European Communities (Water Policy) Regulations of 2003 (SI	<ul> <li>Transpose the Water Framework Directive into legislation.</li> <li>Outlines the general duty of public authorities in relation to water.</li> <li>Identifies the competent authorities in charge of water policy (amended to Irish Water in 2013) and gives EPA</li> </ul>	<ul> <li>Implements River basin districts and characterisation of RBDs and River Basin Management Plans.</li> <li>Requires the public to be informed and consulted on the Plan and for progress reports to be published on RBDs.</li> <li>Implements a Register of protected areas, Classification systems and Monitoring programmes for water bodies.</li> </ul>	Implementation of the Plan needs to comply with all environmental legislation and align with and cumulatively contribute towards – in combination with other users and bodies and their plans etc. – the
350 of 2014) European Communities	and the CER the authority to regulate and supervise their actions.	<ul> <li>Allows the competent authority to recover the cost of damage/destruction of status of water body.</li> </ul>	achievement of the objectives of the regulatory framework for environmental protection and
Environmental Objectives (Surface waters) Regulations of 2009 (SI 272 of 2009)	Toronto the constitution of the Constitution	<ul> <li>Outlines environmental objectives and programme of measures and environmental quality standards for priority substances.</li> <li>Outlines criteria for assessment of groundwater.</li> <li>Outlines environmental objectives to be achieved for surface water bodies.</li> <li>Outlines surface water quality standards.</li> <li>Establishes threshold values for the classification and protection of surface waters against pollution and deterioration in quality.</li> </ul>	management.
European Communities Environmental Objectives (Groundwater) Regulations of 2010 (SI 9 of 2010)	Transpose the requirements of the Groundwater Directive 2006/118/EC into Irish Legislation.	<ul> <li>Outlines environmental objectives to be achieved for groundwater bodies of groundwater against pollution and deterioration in quality.</li> <li>Sets groundwater quality standards.</li> <li>Outlines threshold values for the classification and protection of groundwater.</li> </ul>	Implementation of the Plan needs to comply with all environmental legislation and align with and cumulatively contribute towards – in combination with other users and bodies and their plans etc. – the achievement of the objectives of the regulatory framework for environmental protection and management.
Water Pollution Acts 1977 to 1990	The Water Pollution Acts allow Local Authorities the authority regulate and supervise actions relating to water in their division.  The Water Pollution Acts allow Local Authorities the authority regulate and supervise actions relating to water in their division.	<ul> <li>The Water Pollution Acts enable local authorities to:</li> <li>Prosecute for water pollution offences.</li> <li>Attach appropriate pollution control conditions in the licensing of effluent discharges from industry, etc., made to waters.</li> <li>Issue notices ("section 12 notices") to farmers, etc., specifying measures to be taken within a prescribed period to prevent water pollution.</li> <li>issue notices requiring a person to cease the pollution of waters and requiring the mitigation or remedying of any effects of the pollution in the manner and within the period specified in such notices;</li> <li>Seek court orders, including High Court injunctions, to prevent, terminate, mitigate or remedy pollution/its effects.</li> <li>Prepare water quality management plans for any waters in or adjoining their functional areas.</li> </ul>	Implementation of the Plan needs to comply with all environmental legislation and align with and cumulatively contribute towards – in combination with other users and bodies and their plans etc. – the achievement of the objectives of the regulatory framework for environmental protection and management.

Legislation, Plan, etc.	Summary of high level aim/ purpose/ objective	Summary of lower level objectives, actions etc.	Relevance to the Plan
Water Services Act 2007	Provides the water services infrastructure.	Key strategic objectives include:	Implementation of the Plan will need
	Outlines the responsibilities involved in delivering and		to comply with all environmental
Water Services (Amendment) Act 2012  Water Services Act (No. 2) 2013	<ul> <li>Outlines the responsibilities involved in delivering and managing water services.</li> <li>Identifies the authority in charge of provision of water and waste water supply.</li> <li>Irish Water was given the responsibility of the provision of water and wastewater services in the amendment act during 2013, therefore these services are no longer the responsibility of the 34 Local Authorities in Ireland.</li> </ul>	<ul> <li>services in the gateways and hubs listed in the National Spatial Strategy, and in other locations where services need to be enhanced.</li> <li>Ensuring good quality drinking water is available to all consumers of public and group water supplies, in compliance with national and EU drinking water standards</li> <li>Ensuring the provision of the remaining infrastructure needed to provide secondary wastewater treatment, for compliance with the requirements of the EU Urban Wastewater Treatment Directive.</li> <li>Promoting water conservation through Irish Water's Capital Investment Plan, the Rural Water Programme and other measures.</li> <li>Monitoring the on-going implementation of septic tanks inspection regime and the National Inspection Plan for Domestic Waste Water Treatment Systems.</li> </ul>	legislation and align with and cumulatively contribute towards – in combination with other users and bodies and their plans etc. – the achievement of the objectives of the regulatory framework for environmental protection and management.
		<ul> <li>Ensuring a fair funding model to deliver water services.</li> <li>Overseeing the establishment of an economic regulation function under the CER.</li> </ul>	
Irish Water's Water Services Strategic Plan 2015 and associated Proposed Capital Investment Plan (2014-2016)	This Water Services Strategic Plan sets out strategic objectives for the delivery of water services over the next 25 years up to 2040. It details current and future challenges which affect the provision of water services and identifies the priorities to be tackled in the short and medium term.	<ul><li>Meet Customer Expectations.</li><li>Ensure a Safe and Reliable Water Supply.</li></ul>	Implementation of the Plan needs to comply with all environmental legislation and align with and cumulatively contribute towards – in combination with other users and bodies and their plans etc. – the achievement of the objectives of the regulatory framework for environmental protection and management.
Raised Bog SAC Management Plan and Review of Raised Bog Natural Heritage Areas	Aims to meet nature conservation obligations while having regard to national and local economic, social and cultural needs	<ul> <li>water levels, quantity and quality are fully explored, understood and factored into policy making and land use planning.</li> <li>Review the current raised bog NHA network in terms of its contribution to the national conservation objective for raised bog habitats and determine the most suitable sites to replace the losses of active raised bog habitat and high bog areas within the SAC network and to enhance the national network of NHAs.</li> </ul>	Implementation of the Plan needs to comply with all environmental legislation and align with and cumulatively contribute towards – in combination with other users and bodies and their plans etc. – the achievement of the objectives of the regulatory framework for environmental protection and management.
Food Harvest 2020	<ul> <li>Food Harvest 2020 is a roadmap for the Irish food industry, as it seeks to innovate and expand in response to increased global demand for quality foods. It sets out a vision for the potential growth in agricultural output after the removal of milk quotas.</li> </ul>	levels in terms of sustainability, environmental consideration and marketing development.	Implementation of the Plan needs to comply with all environmental legislation and align with and cumulatively contribute towards – in combination with other users and

Legislation, Plan, etc.	Summary of high level aim/ purpose/ objective	Summary of lower level objectives, actions etc.	Relevance to the Plan
Agri-vision 2015 Action Plan	Outlines the vision for agricultural industry to improve competitiveness and response to market demand while respecting and enhancing the environment	not applicable	bodies and their plans etc. – the achievement of the objectives of the regulatory framework for environmental protection and management.  Implementation of the Plan needs to comply with all environmental legislation and align with and cumulatively contribute towards – in combination with other users and bodies and their plans etc. – the achievement of the objectives of the
Burd Freimannt Burt die	And an invariant for the calculation of the control	Establish hast another familia another desired and another in	regulatory framework for environmental protection and management.
Rural Environmental Protection Scheme (REPS)	<ul> <li>Agri-environmental funding schemes aimed at rural development for the environmental enhancement and protection.</li> </ul>	<ul> <li>Establish best practice farming methods and production methods in order to protect landscapes and maximise conservation.</li> </ul>	Implementation of the Plan needs to comply with all environmental legislation and align with and
Agri-Environmental Options Scheme (AEOS)	GLAS is the new replacement for REPS and AEOS which are both expiring.	<ul> <li>Protect biodiversity, endangered species of flora and fauna and wildlife habitats.</li> <li>Ensure food is produced with the highest regard to the</li> </ul>	cumulatively contribute towards – in combination with other users and bodies and their plans etc. – the
Green, Low-Carbon, Agri- environment Scheme (GLAS)		<ul> <li>environment.</li> <li>Implement nutrient management plans and grassland management plans.</li> <li>Protect and maintain water bodies, wetlands and cultural heritage.</li> </ul>	achievement of the objectives of the regulatory framework for environmental protection and management.
National Rural Development Programme	The National Rural Development Programme, prepared by the Department of Agriculture, Fisheries and Food, sets out a national programme based on the EU framework for rural development and prioritises improving the competitiveness of agriculture, improving the environment and improving the quality of life in rural areas	<ul> <li>At a more detailed level, the programme also:</li> <li>Supports structural change at farm level including training young farmers and encouraging early retirement, support for restructuring, development and innovation;</li> <li>Aims to improve the environment, biodiversity and the amenity value of the countryside by support for land management through funds such as Natura 2000 payments etc.; and</li> <li>Aims to improve quality of life in rural areas and encouraging diversification of economic activity through the implementation of local development strategies such as non-agricultural activities</li> </ul>	Implementation of the Plan needs to comply with all environmental legislation and align with and cumulatively contribute towards – in combination with other users and bodies and their plans etc. – the achievement of the objectives of the regulatory framework for environmental protection and management.
National Forestry Programme (2014-2020)	Represents Ireland's proposals for 100% State aid funding for a new Forestry Programme for the period 2014 – 2020.	Measures include the following:  Afforestation and Creation of Woodland NeighbourWood Scheme Forest Roads Reconstitution Scheme Woodland Improvement Scheme Native Woodland Conservation Scheme Knowledge Transfer and Information Actions Producer Groups Innovative Forest Technology	Implementation of the Plan needs to comply with all environmental legislation and align with and cumulatively contribute towards – in combination with other users and bodies and their plans etc. – the achievement of the objectives of the regulatory framework for environmental protection and management.

Legislation, Plan, etc.	Summary of high level aim/ purpose/ objective	Summary of lower level objectives, actions etc.	Relevance to the Plan
		Forest Genetic Reproductive Material  Forest Management Plans	
River Basin Management Plan	River Basin Management Plans set out the measures planned to maintain and improve the status of waters.	<ul> <li>Forest Management Plans</li> <li>Aim to protect and enhance all water bodies in the RBD and meet the environmental objectives outlined in Article 4 of the Water Framework Directive.</li> <li>Identify and manages water bodies in the RBD.</li> <li>Establish a programme of measures for monitoring and improving water quality in the RBD.</li> <li>Involve the public through consultations.</li> </ul>	Implementation of the Plan needs to comply with all environmental legislation and align with and cumulatively contribute towards – in combination with other users and bodies and their plans etc. – the achievement of the objectives of the regulatory framework for environmental protection and management.
National Peatlands Strategy (2015-2025)	This Strategy aims to provide a long-term framework within which all of the peatlands within the State can be managed responsibly in order to optimise their social, environmental and economic contribution to the well-being of this and future generations.	<ul> <li>Objectives of the Strategy:         <ul> <li>To give direction to Ireland's approach to peatland management.</li> <li>To apply to all peatlands, including peat soils.</li> <li>To ensure that the relevant State authorities and state owned companies that influence such decisions contribute to meeting cross-cutting objectives and obligations in their policies and actions.</li> <li>To ensure that Ireland's peatlands are sustainably managed so that their benefits can be enjoyed responsible.</li> <li>To inform appropriate regulatory systems to facilitate good decision making in support of responsible use.</li> <li>To inform the provision of appropriate incentives, financial supports and disincentives where required.</li> <li>To provide a framework for determining and ensuring the most appropriate future use of cutover and cutaway bogs.</li> </ul> </li> <li>To ensure that specific actions necessary for the achievement of its objectives are clearly identified and delivered by those involved in or responsible for peatlands management or for decisions affecting their management.</li> </ul>	Implementation of the Plan needs to comply with all environmental legislation and align with and cumulatively contribute towards – in combination with other users and bodies and their plans etc. – the achievement of the objectives of the regulatory framework for environmental protection and management.
Flood Risk Management Plans arising from National Catchment Flood Risk Assessment and Management Programme	The national Catchment Flood Risk Assessment and Management (CFRAM) programme commenced in Ireland in 2011 and is being overseen by the Office of Public Works. The CFRAM Programme is intended to deliver on core components of the National Flood Policy, adopted in 2004, and on the requirements of the EU Floods Directive.	CFRAM Studies have been undertaken for all River Basin Districts. The studies are focusing on areas known to have experienced flooding in the past and areas that may be subject to flooding in the future either due to development pressures or climate change. Flood Risk and Hazard mapping, including Flood Extent Mapping, was finalised in 2017. The final outputs from the studies are the CFRAM Plans, finalised in 2018. The Plans define the current and future flood risk in the River Basin Districts and set out how this risk can be managed.	Implementation of the Plan needs to comply with all environmental legislation and align with and cumulatively contribute towards – in combination with other users and bodies and their plans etc. – the achievement of the objectives of the regulatory framework for environmental protection and management.
Draft National Bioenergy Plan 2014 - 2020	The Draft Bioenergy Plan sets out a vision as follows:  Bioenergy resources contributing to economic development and sustainable growth, generating jobs for citizens, supported by coherent policy, planning and regulation, and managed in an integrated manner.	Three high level goals, of equal importance, based on the concept of sustainable development are identified:  To harness the market opportunities presented by bioenergy in order to achieve economic development, growth and jobs.  To increase awareness of the value, opportunities and societal benefits of developing bioenergy.	Implementation of the Plan needs to comply with all environmental legislation and align with and cumulatively contribute towards – in combination with other users and bodies and their plans etc. – the

Legislation, Plan, etc.	Summary of high level aim/ purpose/ objective	Summary of lower level objectives, actions etc.	Relevance to the Plan
		<ul> <li>To ensure that bioenergy developments do not adversely impact the environment and its living and non-living resources.</li> </ul>	achievement of the objectives of the regulatory framework for environmental protection and management.
Draft Renewable Electricity Policy and Development Framework (DCCAE) 2016	Goal: To optimise the opportunities in Ireland for renewable electricity development on land at significant scale, to serve both the All Island Single Electricity Market and any future regional market within the European Union, in accordance with European and Irish law, including Directive 2009/28/EC: On the promotion of the use of energy from renewable resources.	Objective: To develop a Policy and Development Framework for renewable electricity generation on land to serve both the All Island Single Electricity Market and any future regional market within the European Union, with particular focus on large scale projects for indigenous renewable electricity generation. This will, inter alia, provide guidance for planning authorities and An Bord Pleanála.	Implementation of the Plan needs to comply with all environmental legislation and align with and cumulatively contribute towards – in combination with other users and bodies and their plans etc. – the achievement of the objectives of the regulatory framework for environmental protection and management.
National Alternative Fuels Infrastructure for the Transport Sector (DTTAS) 2017- 2030	This Framework sets targets to achieve an appropriate level of alternative fuels infrastructure for transport, which is relative to national policy and Irish market needs. Non-infrastructure-based incentives to support the use of the infrastructure and the uptake of alternative fuels are also included within the scope of the Framework.	<ul> <li>Targets for alternative fuel infrastructure include the following:</li> <li>AFV forecasts</li> <li>Electricity targets</li> <li>Natural gas (CNG, LNG) targets</li> <li>Hydrogen targets</li> <li>Biofuels targets</li> <li>LPG targets</li> <li>Synthetic and paraffinic fuels targets</li> </ul>	Implementation of the Plan needs to comply with all environmental legislation and align with and cumulatively contribute towards – in combination with other users and bodies and their plans etc. – the achievement of the objectives of the regulatory framework for environmental protection and management.
Food Wise 2025 (DAFM)	Food Wise 2025 sets out a ten year plan for the agri-food sector. It underlines the sector's unique and special position within the Irish economy, and it illustrates the potential which exists for this sector to grow even further.	<ul> <li>Food Wise 2025 identifies ambitious and challenging growth projections for the industry over the next ten years including:</li> <li>85% increase in exports to €19 billion.</li> <li>70% increase in value added to €13 billion.</li> <li>60% increase in primary production to €10 billion.</li> <li>The creation of 23,000 additional jobs all along the supply chain from producer level to high end value added product development.</li> </ul>	Implementation of the Plan needs to comply with all environmental legislation and align with and cumulatively contribute towards – in combination with other users and bodies and their plans etc. – the achievement of the objectives of the regulatory framework for environmental protection and management.
National Cycle Network Scoping Study 2010	<ul> <li>Outlines objectives and actions aimed at developing a strong cycle network in Ireland</li> <li>Sets out 19 specific objectives, and details the 109 actions, aimed at ensuring that a cycling culture is developed</li> </ul>	<ul> <li>Sets a target where 10% of all journeys will be made by bike by 2020</li> <li>Proposes the planning, infrastructure, communication, education and stakeholder participations measures required to implement the initiative</li> </ul>	Implementation of the Plan needs to comply with all environmental legislation and align with and cumulatively contribute towards – in combination with other users and bodies and their plans etc. – the achievement of the objectives of the regulatory framework for environmental protection and management.

Legislation, Plan, etc.	Summary of high level aim/ purpose/ objective	Summary of lower level objectives, actions etc.	Relevance to the Plan
National Policy Framework for Alternative Fuels Infrastructure for Transport in Ireland 2017 to 2030	<ul> <li>This National Policy Framework on Alternative Fuels Infrastructure for Transport represents the fi rst step in communicating our longer term national vision for decarbonising transport by 2050, the cornerstone of which is our ambition that by 2030 all new cars and vans sold in Ireland will be zero-emissions capable.</li> <li>By 2030 it is envisaged that the movement in Ireland to electrically-fuelled cars and commuter rail will be well underway, with natural gas and biofuels developing as major alternatives in the freight and bus sectors.</li> </ul>	This policy set out to achieve five key goals in transport:  Reduce overall travel demand Maximise the effi ciency of the transport network Reduce reliance on fossil fuels Reduce transport emissions Improve accessibility to transport  These goals remain the cornerstone of transport policy and are fully aligned to the objectives of this National Policy Framework.	Implementation of the Plan needs to comply with all environmental legislation and align with and cumulatively contribute towards – in combination with other users and bodies and their plans etc. – the achievement of the objectives of the regulatory framework for environmental protection and management.
Tourism Action Plan 2019-2021	The Tourism Action Plan 2019-2021 sets out actions that the Tourism Leadership Group has identified as priorities to be progressed until 2021 in order to maintain sustainable growth in overseas tourism revenue and employment. Each action involves specific tourism stakeholders, both in the public and private sectors, all of whom we expect to proactively work towards the completion of actions within the specified timeframe.	The Plan contains 27 actions focusing on the following areas:  Policy Context  Marketing Ireland as a Visitor Destination Enhancing the Visitor Experience Research in the Irish Tourism Sector Supporting Local Communities in Tourism Wider Government Policy International Context Co-ordination Structures	Implementation of the Plan needs to comply with all environmental legislation and align with and cumulatively contribute towards – in combination with other users and bodies and their plans etc. – the achievement of the objectives of the regulatory framework for environmental protection and management.
Tourism Policy Statement: People, Place and Policy – Growing Tourism to 2025	The main goal of this policy statement is to have a vibrant, attractive tourism sector that makes a significant contribution to employment across the country; is economically, socially and environmentally sustainable; helps promote a positive image of Ireland overseas, and is a sector in which people want to work.	The Tourism Policy Statement sets three headline targets to be achieved by 2025:  • Overseas tourism revenue of €5 billion per year  • net of inflation excluding carrier receipts;  • 250,000 people employed in tourism; and  • 10 million overseas visitors to Ireland per year.	Implementation of the Plan needs to comply with all environmental legislation and align with and cumulatively contribute towards – in combination with other users and bodies and their plans etc. – the achievement of the objectives of the regulatory framework for environmental protection and management.
Regional/ County/Local Level			
Regional Economic and Spatial Strategies, replacing Regional Planning Guidelines [in preparation]	Regional Planning Guidelines (RPGs) provide long-term strategic planning frameworks and will be replaced by Regional Spatial and Economic Strategies (RSESs).  The Regional Spatial and Economic Strategies will provide a long-term regional level strategic planning and economic framework in support of the implementation of the National Planning Framework.	<ul> <li>RPGs gave regional effect to the National Spatial Strategy.</li> <li>RSESs give regional effect to the National Planning Framework.</li> <li>Account is being taken in the drafting of RSESs of the proposed spatial plans (i.e. Development Plans) and economic plans (i.e. Local, Economic, Community Plans) of local authorities to ensure that the RSESs are informed by identified local and regional needs.</li> </ul>	Implementation of the Plan needs to comply with all environmental legislation and align with and cumulatively contribute towards – in combination with other users and bodies and their plans etc. – the achievement of the objectives of the regulatory framework for environmental protection and management.
Integrated Implementation Plan 2019-2024	The Transport Strategy for the Greater Dublin Area 2016-2035, which established an overall framework for transport investment over the next two decades and was subject to full SEA and Stage 2 AA, is a key policy shaping the six-year Integrated Infrastructure Plan. The priorities in the Integrated Infrastructure Plan align with the objectives and priorities set out in the Transport Strategy, focused on improving public and sustainable transport.	The Implementation Plan identifies investment proposals for a number of areas including:  Bus;  Light Rail;  Heavy Rai;  Integration Measures and Sustainable Transport Investment;  Integrated Service Plan; and	Implementation of the Plan needs to comply with all environmental legislation and align with and cumulatively contribute towards – in combination with other users and bodies and their plans etc. – the achievement of the objectives of the regulatory framework for

Legislation, Plan, etc.	Summary of high level aim/ purpose/ objective	Summary of lower level objectives, actions etc.	Relevance to the Plan
		Integration and Accessibility.	environmental protection and management.
NPWS Conservation Plans and/or Conservation Objectives for SACs and SPAs	<ul> <li>Management planning for nature conservation sites has a number of aims. These include:         <ul> <li>To identify and evaluate the features of interest for a site</li> </ul> </li> <li>To set clear objectives for the conservation of the features of interest</li> <li>To describe the site and its management</li> <li>To identify issues (both positive and negative) that might influence the site</li> <li>To set out appropriate strategies/management actions to achieve the objectives</li> </ul>	<ul> <li>Conservation objectives for SACs and SPAs (i.e. sites within the Natura 2000 network) have to be set for the habitats and species for which the sites are selected.</li> <li>These objectives are used when carrying out appropriate assessments for plans and projects that might impact on these sites.</li> </ul>	Implementation of the Plan needs to comply with all environmental legislation and align with and cumulatively contribute towards – in combination with other users and bodies and their plans etc. – the achievement of the objectives of the regulatory framework for environmental protection and management.
Groundwater Protection Schemes	A Groundwater Protection Scheme provides guidelines for the planning and licensing authorities in carrying out their functions, and a framework to assist in decision-making on the location, nature and control of developments and activities in order to protect groundwater.	A Groundwater Protection Scheme aims to maintain the quantity and quality of groundwater, and in some cases improve it, by applying a risk assessment-based approach to groundwater protection and sustainable development.	Implementation of the Plan needs to comply with all environmental legislation and align with and cumulatively contribute towards – in combination with other users and bodies and their plans etc. – the achievement of the objectives of the regulatory framework for environmental protection and management.
Local Economic and Community Plans (LECP)	The overarching vision for each LECP is: "to promote the well-being and quality of life of citizens and communities"	The purpose of the LECP, as provided for in the Local Government Reform Act 2014, is to set out, for a six-year period, the objectives and actions needed to promote and support the economic development and the local and community development of the relevant local authority area, both by itself directly and in partnership with other economic and community development stakeholders.	Implementation of the Plan needs to comply with all environmental legislation and align with and cumulatively contribute towards – in combination with other users and bodies and their plans etc. – the achievement of the objectives of the regulatory framework for environmental protection and management.
Kerry County Development Plan 2015-2021 Tralee and Killarney Municipal District Local Area Plans 2018- 2024	<ul> <li>Outline planning objectives for land use development (including transport objectives).</li> <li>Strategic framework for planning and sustainable development including those set out in National Planning Framework and Regional Economic and Spatial Strategies.</li> <li>Set out the policies and proposals to guide development in the specific Local Authority area.</li> </ul>	<ul> <li>Identify future infrastructure, development and zoning required.</li> <li>Protect and enhances amenities and environment.</li> <li>Guide planning authority in assessing proposals.</li> <li>Aim to guide development in the area and the amount of nature of the planned development.</li> <li>Aim to promote sustainable development.</li> <li>Provide for economic development and protect natural environmental, heritage.</li> </ul>	Implementation of the Plan needs to comply with all environmental legislation and align with and cumulatively contribute towards – in combination with other users and bodies and their plans etc. – the achievement of the objectives of the regulatory framework for environmental protection and management.
Green Infrastructure Plans/Strategies	<ul> <li>Promotes the maintenance and improvement of green infrastructure in an area.</li> <li>Aims to protect and enhance biodiversity and habitats.</li> </ul>	not applicable	Implementation of the Plan needs to comply with all environmental legislation and align with and cumulatively contribute towards – in combination with other users and bodies and their plans etc. – the achievement of the objectives of the

Legislation, Plan, etc.	Summary of high level aim/ purpose/ objective	Summary of lower level objectives, actions etc.	Relevance to the Plan
			regulatory framework for environmental protection and management.
Kerry County Council Heritage and Biodiversity Plan 2008-2012	<ul> <li>Aims to highlight the importance of heritage at a strategic level.</li> <li>Aims to protect, conserve, enhance and restore biodiversity and ecosystem services across all spectrums.</li> </ul>	<ul> <li>Manage and promote heritage as well as increase awareness.</li> <li>Aim to conserve and protect heritage.</li> <li>Outlines the status of biodiversity and identifies species of importance.</li> <li>Outlines objectives and targets to be met to maintain and improve biodiversity.</li> <li>Aims to increase awareness</li> </ul>	Implementation of the Plan needs to comply with all environmental legislation and align with and cumulatively contribute towards – in combination with other users and bodies and their plans etc. – the achievement of the objectives of the regulatory framework for environmental protection and management.
Southern Region Waste Management Plan 2015-2021	The plan gives effect to national and EU waste policy, and address waste prevention and management (including generation, collection and treatment) over the period 2015-2021.	To manage wastes in a safe and compliant manner, a clear strategy, policies and actions are required.	Implementation of the Plan needs to comply with all environmental legislation and align with and cumulatively contribute towards – in combination with other users and bodies and their plans etc. – the achievement of the objectives of the regulatory framework for environmental protection and management.
Kerry County Council Draft Noise Action Plan 2019	The Noise Action Plans are prepared in accordance with the requirements of the Environmental Noise Regulations 2006, Statutory Instrument 140 of 2006. These Regulations give effect to the EU Directive 2002/49/EC relating to the assessment and management of environmental noise. This Directive sets out a process for managing environmental noise in a consistent manner across the EU and the Noise Regulations set out the approach to meeting the requirements of the Directive in Ireland.	<ul> <li>Inform and consult the public about noise exposure, its effects and the measures which may be considered to address noise problems</li> <li>Address strategic noise issues by requiring competent authorities to draw up action plans to manage noise issues and their effects</li> <li>Reduce noise, where possible, and maintain the environmental acoustic quality where it is good</li> </ul>	Implementation of the Plan needs to comply with all environmental legislation and align with and cumulatively contribute towards – in combination with other users and bodies and their plans etc. – the achievement of the objectives of the regulatory framework for environmental protection.

Legislation, Plan, etc.	Summary of high level aim/ purpose/ objective	Summary of lower level objectives, actions etc.	Relevance to the Plan
Wild Atlantic Way Operational Programme 2015-2019	The vision for the Wild Atlantic Way brand is: To create a world class, sustainable and un-missable experience brand that engages and energises the visitor so that they become powerful advocates and leaves them wanting to return for more.	The goals and outcomes of the Wild Atlantic Way are presented here under the headings of the 'VICE' model, a recognised tourism model for sustainable development and which considers the four key and interdependent elements of Visitor, Industry, Community and Environment.  To ensure that the Wild Atlantic Way brand is compelling to our target market segments and that the Wild Atlantic Way itself becomes a world-class visitor experience.  To ensure that the Wild Atlantic Way delivers balanced and sustainable revenue and jobs growth with greater geographic and seasonal spread  To ensure that the Wild Atlantic Way delivers benefits to local communities in the west of Ireland and contributes to a better place to live for everyone.  To ensure that the implementation of the Wild Atlantic Way Operational Programme facilitates the protection and enhancement of the environment of the west of Ireland – as the fundamental asset that is the basis of the Wild Atlantic Way – in	Implementation of the Plan needs to comply with all environmental legislation and align with and cumulatively contribute towards – in combination with other users and bodies and their plans etc. – the achievement of the objectives of the regulatory framework for environmental protection.
Fáilte Ireland plans, strategies etc. relating to the Wild Atlantic Way, Ireland's Ancient East or other brands or initiatives	Fáilte Ireland's work includes preparing various plans and strategies for the Wild Atlantic Way, Ireland's Ancient East and other brands and initiatives. These plans are subject to their own environmental assessment processes and any project arising is required to be consistent with and conform with the provisions of all adopted/approved Statutory Policies, Strategies, Plans and Programmes, including provisions for the protection and management of the environment.	association with other key stakeholders.  Some of Fáilte Ireland's plans and strategies include various projects relating to land use and infrastructural development, including those relating to development of land or on land and the carrying out of land use activities. Many of these projects exist already while some are not currently in existence.  The Statutory Policies, Strategies, Plans and Programmes that provide for different projects undergo a variety of environmental assessments. These assessments ensure that environmental effects are considered, including: those arising from new and intensified uses and activities; and those arising from various sectors such as tourism.	Implementation of the Plan needs to comply with all environmental legislation and align with and cumulatively contribute towards – in combination with other users and bodies and their plans etc. – the achievement of the objectives of the regulatory framework for environmental protection.